SOCIAL, ECONOMIC AND POLITICAL STUDIES OF THE MIDDLE EAST AND ASIA

The Settlement Issue in Turkey and the Kurds An Analysis of Spatial Policies, Modernity and War

Joost Jongerden

BRILI

The Settlement Issue in Turkey and the Kurds

Social, Economic and Political Studies of the Middle East and Asia (S.E.P.S.M.E.A.)

(Founding editor: C.A.O. van Nieuwenhuijze)

Editor Dale F. Eickelman

Advisory Board

Roger Owen (Harvard University) Yann Richard (Sorbonne Nouvelle)

VOLUME 102

The Settlement Issue in Turkey and the Kurds

An Analysis of Spatial Policies, Modernity and War

> by Joost Jongerden



BRILL

LEIDEN • BOSTON 2007 This publication has been made posssible by the financial support from the Netherlands Organization for Scientific Research (NWO).

On the cover (from top to bottom): 1) view on an old part of the city, Melik Ahmet Quarter, Diyarbakır; 2) view on an old part of the city, Lalebey Quarter, Diyarbakır; 3) returnees to an evacuated and destroyed village in the province of Diyarbakır; 4) view on Bağlar, Diyarbakır. 5) election meeting of DEHAP in Diyarbakır. (Photographs by the author, nos. 1–4: 2005; no. 5: 2002.)

English editing: Andy Hilton

This book is printed on acid-free paper.

ISSN 1385-3376 ISBN 978 90 04 15557 2

© Copyright 2007 by Koninklijke Brill NV, Leiden, The Netherlands. Koninklijke Brill NV incorporates the imprints Brill, Hotei Publishing, IDC Publishers, Martinus Nijhoff Publishers and VSP.

All rights reserved. No part of this publication may be reproduced, translated, stored in a retrieval system, or transmitted in any form or by any means, electronic, mechanical, photocopying, recording or otherwise, without prior written permission from the publisher.

Authorization to photocopy items for internal or personal use is granted by Koninklijke Brill NV provided that the appropriate fees are paid directly to The Copyright Clearance Center, 222 Rosewood Drive, Suite 910, Danvers, MA 01923, USA. Fees are subject to change.

PRINTED IN THE NETHERLANDS

CONTENTS

List of Tables	vii
List of Graphs	ix
List of Boxes	xi
List of Terms and Abbreviations	xiii
Notes on Turkish and Kurdish Spelling and Pronunciation	xvii
Note on Style	xix
Foreword	xxi
Preface	XXV
Chapter One Introduction	1
Chapter Two Soldiers and Settlements	
TURKISH COUNTER-INSURGENCY AND THE STRATEGY OF	
Environment Deprivation	43
Chapter Three Settling the Southeast	
The Rise and Fall of a Rehabilitation Doctrine	93
Chapter Four The Integrated Settlement Network	
Towards a New Spatial Organization of	
THE COUNTRYSIDE	119
Chapter Five Settlement Issue and Settlement Activities	
The Colonization of Peoples and Territories	173
Chapter Six Claiming the Land	
Empirical Observation on the Ground	219
Chapter Seven Summary and Conclusions	281
Annex: Maps of the Pilot Projects	321
	541
Bibliography	335
General Index	349

LIST OF TABLES

Table 2.1	Distribution of village guards in 2003	66
Table 2.2	Structure of Turkish army principal tactical	
	units before and after 1992 reorganization	69
Table 2.3	Number of evacuated and burned villages	
	1991–2001	82
Table 2.4	Population growth in OHAL and Kurdistan	
	provinces in Turkey	86
Table 2.5	Proportion of the population living in rural	
	areas	86
Table 2.6	Cumulative population growth in Diyarbakır	
	districts	87
Table 2.7	City and village population and annual growth	
	rate of population in the Kurdistan region by	
	province	88
Table 2.8	City and village population and annual growth	
	rate of population in the Southeast by	
	province	90
Table 3.1	Districts and number of sub-districts, villages	
	and hamlets in Van	103
Table 3.2	Center-village pilot projects	113
Table 4.1	The ranking of settlements in Turkey	123
Table 4.2	Population, villages, and hamlets in Turkey	129
Table 4.3	Number of villages and hamlets per province	132
Table 4.4	List of Governments	135
Table 4.5	List of Presidents	138
Table 4.6	Regions in Turkey	140
Table 4.7	Number of districts in the provinces of the	
	Kurdistan area in Turkey	142
Table 4.8	Number of villages, hamlets and center-villages	
	per province	159
Table 4.9	Number of center-villages by region and province	
	according to the decision of the Council of	
	Ministers in 1983, and number of villages and	1.00
TT 11 4 10	hamlets according to a 1990 count	162
Table 4.10	Provinces with the highest absolute number of	100
	center-villages according to a 1990 count	163

LIST OF TABLES

Table 4.11	ble 4.11 Provinces with above average settlements per	
	center-village	164
Table 4.12	Provinces with the highest absolute number of	
	hamlets	165
Table 6.1	Figures related to village return in the province	
	of Diyarbakır as of January 1, 2004	225
Table 6.2	Characteristics of selected villages	229
Table 6.3	Composition of the populations of the city of	
	Diyarbakır in 1518 and 1540	233
Table 6.4	Population of the city of Diyarbakır	234
Table 6.5	Composition of the population of Diyarbakır	
	according to the Salname of 1896–1905	236
Table 6.6	Population of İslamköy before evacuation in	
	1994	257
Table 6.7	Resettlement of Turkish Bulgarians in	
	Diyarbakır	271

viii

LIST OF GRAPHS

81
131
139
169
213
214
214
274

LIST OF BOXES

Box 1.1 The Borders of Turkey as Determined by the		
	Treaty of Peace with Turkey, Signed at Lausanne,	
	July 24, 1923	12
Box 2.1	Resettlement in Algeria	77
Box 2.2	Schemes	82
Box 3.1	Destruction, Reconstruction and Legislation	115
Box 4.1	Extract from Newspaper Article by Mustafa Ok,	
	1962 (on the abolition of all small hamlets and	
	villages and the concentration of their population	
	in large rural settlements)	153
Box 5.1	Specification of Areas in the Southeast where it	
	was Deemed Desirable to Increase the Density of	
	the Culturally Turkish Population (Zone 1)	176
Box 5.2	Populations Movements to and from Anatolia	
	between 1912 and 1924	182
Box 5.3	Nusret Kemal Köymen	196
Box 5.4	Urban and Rural Modernization in the 1930s:	
	The case of Kadro and Ülkü	202
Box 6.1	İbrahim Paşa and Diyarbakır	245
Box 6.2	The Village Guards of İslamköy	261
	<u> </u>	

LIST OF TERMS AND ABBREVIATIONS

Ala Rizgarî ADYÖD	Flag of Liberation (political party) Ankara Democratic Higher Education Association (Ankara
ADIOD	Demokratik Yüksek Öğrenim Derneği)
AKP	Justice and Development Party (Adalet ve Kalkınma Partisi)
ANAP	Motherland Party (Anavatan Partisi)
ARGK	Kurdistan People's Liberation Army (Artêşa Rizgariya Gelê
hitoit	Kurdistan)
belediye	municipality
cazibe merkezi	attraction center (a rural planning concept)
CHP	Republican People's Party (Cumhuriyet Halk Partisi)
çiftlik	rural settlement type, composed of a few (arable) farms
	(smaller than a <i>mezra</i>)
DAP	Eastern Anatolia Project (Doğu Anadolu Projesi)
DDKO	Revolutionary Eastern Cultural Hearths (Devrimci Doğu
	Kültür Ocakları)
Dev-Genç	Revolutionary Youth
DİE	State Statistics Institute (Devlet İstatistik Enstitüsü)
	adolu Bölgesi Köye Dönüş ve Rehabilitasyon Projesi Alt Bölge
Gelişme Planı	East and Southeast Anatolia Return to Village and Reha-
	bilitation Project Sub-Regional Development Plan
dönüm	unit of square measure used for land (equivalent to about
	1,000m ²)
DPT	State Planning Organization (Devlet Planlama Teşkilatı)
DSP	Democratic Left Party (Demokratik Sol Partisi)
DYP	True Path Party (Doğru Yol Partisi)
GAP	Southeast Anatolia Project (Güneydoğu Anadolu Projesi)
Göç-Der	Migrants Social Relief and Culture Association (Göç
	Edenler Sosyal Yardımlaşma ve Kültür Derneği)
halk evleri	people's houses
hemşehri	people of the same place of origin (village, district or
	region)
HRK	Kurdistan Liberation Forces (Hêzên Rizgariya Kurdistan)
IDP	Internally Displaced Person
IHD	Human Rights Association (İnsan Hakları Derneği)
kaymakam	head official of a district
KHGM	General Directorate of Rural Services (Köy Hizmetleri
	Genel Müdürlüğü)
KHRP	Kurdish Human Rights Project
Kürdistan Devrimcileri	Kurdistan Revolutionaries
Hamidiye Alayları	the Hamidiye Regiments, irregular tribal forces established
	by Sultan Abdulhamid II, which existed 1891–1909

xiv LIST OF TERMS AND ABBREVIATIONS

HRW il	Human Rights Watch province
ilçe İskan Kanunu	district Sattlement Act (Law Number 2510, passed in 1034)
Kadro	Settlement Act (Law Number 2510, passed in 1934) Cadre, a journal published 1931–1935
KDP KİP	Kurdistan Democratic Party (Partiya Demokrat Kurdistan) Kurdistan Workers Party (Kürdistan Işçi Partisi); note: to be
kom	distinguished from PKK, which means the same. permanent settlement type to be found in mountainous
köy	areas, based on animal husbandry i) a settlement with less than 2,000 inhabitants living com- pactly or dispersed, who jointly own a mosque, school, pasture, summer pasture and part of a forest reserved for fire-wood from a village, together with their vineyards,
	gardens, and fields (Turkish legal definition) ii) a rural settlement with an economic structure based mainly
	on agricultural activities, face-to-face relations between its members, and little specialization of labor (Turkish socio-
	logical definition)
köycülük	peasantism
köycülük cemiyeti	peasantist community
Köy Kanunu	Village Act (passed in 1924)
köy-kent	village-town (a rural planning concept)
Köy Korucuları	Village Guards, an anti-PKK paramilitary force established in 1987
KUK	Kurdistan National Liberators (Kürdistan Ulusal Kurtulusçuları)
mahalle	i) neighborhood, quarter (of a village/town/city) ii) small rural settlement, between a hamlet and village in size
Mazlum Der	Association for Human Rights and Solidarity with the Oppressed (<i>İnsan Hakları ve Mazlumlar için Dayanışma Derneği</i>)
MEGEV	Mesudiye Development Foundation (Mesudiye Gelişme Vakfi)
merkez-köy	center-village (a rural planning concept)
mezra	i) hamlet, ii) small rural settlement type based on arable farming
MİT	National Intelligence Agency, the Turkish secret service (<i>Milli İstihbarat Teşkilat</i>)
MGK	National Security Council, an executive body composed of
	top military commanders and government ministers that 'advises' the government on matters of state (<i>Milli Güvenlik</i>
	Konseyi)
muhacir	Muslim immigrant from the Balkans, Caucasus, or Crimea
muhtar	village chief, a standard position in Turkish society
nahiye	administrative division between village and town, composed of a cluster of small rural settlements and villages (Ottoman
	term)
oba	semi-permanent settlement type to be found in mountainous areas, based on animal husbandry

OHAL	State of Emergency (Olağanüstü Hal)
Özel Tim	Special Team (under authority of the Gen-
	darmerie)
Özel Hareket Timi	Special Action Team (under authority of the
	police)
PFLP	Popular Front for the Liberation of Palestine
PFLP-GC	Popular Front for the Liberation of Palestine-
	General Command
РКК	Kurdistan Workers Party (Partiya Karkerên
	Kurdistan)
PPKK	Vanguard Party of Kurdistan Workers (Partiya
	Pêşeng a Karkerên a Kurdistan)
PPSF	Palestinian Popular Struggle Front
PSK	Socialist Party of Kurdistan (Partiya Socialîsta
	Kurdistan)
Rizgarî	Liberation (a political party)
RP	Welfare Party (Refah Partisi)
rurban	a hybrid settlement type merging village and
	city
sancak	district (Ottoman term)
tarım kent	agricultural town (a rural planning concept)
Tekoşîn	Struggle (a Kurdish political party)
TESEV	Turkish Economic and Social Studies Founda-
	tion (Türkiye Ekonomik ve Sosyal Etüdler Vakfi)
TİHV	Human Rights Foundation of Turkey (Türkiye
	İnsan Hakları Vakfi)
tımar	fief, person held for military service (Ottoman
	term)
TİP	Workers Party of Turkey (Türkiye İşçi Partisi)
TODAİE	Public Administration Institute for Turkey and
	the Middle East (Türkiye ve Orta Doğu Amme İdare
	Enstitüsü)
toplu çiftlik	collective farm (a resettlement project)
toplu kondu	collective shelter (a resettlement project)
TSBD	Turkish Social Sciences Association (Türk Sosyal
	Bilimler Derneği)
TSK	Turkish Armed Forces (Türk Silahlı Kuvvetleri)
TKV	Turkish Development Foundation (Türkiye
	Kalkınma Vakfi)
TTK	Turkish History Foundation (Türk Tarih
	Kurumu)
Türk Ocakları	Turkish Hearths (a youth organization)
UNHCR	United Nations High Commissioner for
	Refugees
Ülkü (Ülkü Halkevleri Mecmuası)	Ideal, a journal published in the 1930s
vali	governor of a province
yayla	summer pasture

NOTES ON TURKISH AND KURDISH SPELLING AND PRONUNCIATION

The names of Turkish/Kurdish people and places are given in the Turkish/Kurdish forms in this book, employing the standard Turkish/Kurdish spelling systems. The Latin letters in the Turkish system are pronounced more or less the same as their English equivalents, with the following exceptions:

Letter English pronunciation

a	generally softer than the English, like the a in bah (rather than
	hat)
С	j, as in <i>jam</i>
ç	ch, as in church
ğ	lengthens preceding vowel; thus ağa is pronounced a-a
ı	like the <i>a</i> in <i>gentleman</i>
j	like the <i>s</i> in <i>measure</i>
ö	like the <i>ir</i> in <i>bird</i>
ş	sh, as in ship
и	like the <i>u</i> in <i>put</i>
ü	like the o in do
v	softer than the English

The Latin letters in the Kurdish system are pronounced more or less the same as their English equivalents, with the following exceptions:

Letter English pronunciation

а	a, as in father
с	j, as in jam
ç	ch, as in church
e	phonetic realization varies from the e in bed to the a of French
	passé
ê	like the é in French passé

i neutral, unemphasized vowel, as the e in paper

XVIII NOTES ON TURKISH AND KURDISH SPELLING AND PRONUNCIATION

- î like ea in please
- j is pronounced as in French
- ş sh, as in ship
- u like the u in church
- û like the oo in food
- x like the ch in Dutch or German acht
- w like the w in war

NOTE ON STYLE

Italics are used to show foreign language (i.e. non-English) terms, emphasis, and reference to terms (e.g....the Armenian word for *mon-astery*...). Inverted commas are reserved for quotations and to indicate doubt, novel terms, etc. (e.g....the so-called 'return' of inhabitants...). Although it is more conventional to show references to terms with inverted commas than italics, the difference between foreign language terms, emphasis and reference is probably clearer than that between reference and doubt, novel terms, etc., at least in this work, which is the reason why the convention is altered here.

Martin van Bruinessen Utrecht University and ISIM*

For fifteen years, from 1984 to 1999, the eastern provinces of Turkey (or, if one wishes, northwestern Kurdistan) were ravaged by a guerrilla war that pitted the Kurdish insurgent movement PKK against the full force of the Turkish state. Around 35,000 people lost their lives in the conflict, most of them Kurds. Hundreds of thousands of Kurdish villagers were forced to leave their homes and land and resettle elsewhere in Turkey. In the 1990s, over 3,000 settlements were forcibly evacuated and destroyed by the army, as part of an effort to deny the guerrilla bands in the mountains access to food and civilian support and to isolate them completely from the civilian population.

In many of these cases, the villagers had been given the choice between signing up as 'village guards' (*korucu*) and giving up the village. The 'village guards' are irregular militia units, commanded by a local chieftain but supervised by the nearest army post, who are paid and armed by the government to keep the PKK away from their district. They have also been obliged to take part in large-scale military operations against guerrilla units further away from their village. In several regions, the only inhabited villages left were *korucu* villages.

As Kurdish allies of the Turkish armed forces, the *korucu* enjoyed virtual immunity and could use their arms for the exercise of private violence as well. They revived old feuds and took revenge at old enemies, killed and looted, and took by force the land, property and women that they desired. The *korucu* system resulted in a sharp increase in intra-Kurdish conflicts, feuds between tribes or villages, causing many more families to leave the region. The number of *korucu* on the government payroll increased steadily through the 1990s, reaching 65,000 by the end of the decade.

After the capture and trial of the PKK chairman, Abdullah Öcalan, in 1999 and in response to Öcalan's publicly renouncing the armed

^{*} International Institute for the Study of Islam in the Modern World.

struggle, the party leaders who were still at large announced an end to the hostilities and ordered their fighters to avoid further clashes. The guerrilla groups that still were active in Turkey disbanded, surrendered or withdrew to Iraqi Kurdistan. After some time, the military downgraded its state of alert, and the government lifted the state of emergency, which was one of the preconditions for Turkey's accession to the European Union. The region was gradually returning to normal life, and many of the villagers who had involuntarily left started exploring the possibilities of their return to their villages.

There were families who returned to their destroyed village and took up cultivating the land, without daring yet to rebuild their homes. Here and there, people provisionally restored houses and prepared to resettle in the village. In many localities, the military authorities prevented resettlement or even return. Elsewhere, former inhabitants found that their land had been appropriated by *korucu*, who resisted their return. Economically, the revival of agrarian life in the Kurdish region was highly desirable, but the government preferred the resettlement of the returnees in new, larger and more concentrated settlements, where better services could be provided and closer surveillance was possible.

It was this process of return to the villages and rehabilitation of the war-torn region that Joost Jongerden set out to study in 2001. Joost had been a country expert for Amnesty International during the preceding years and was well-informed on the political situation in Turkey and the shifting policies of both the PKK and the government. The forced village evacuations were an issue he was familiar with due to his work at Amnesty. He was moreover trained as a rural sociologist in a department (at Wageningen University) where post-conflict reconstruction was a chief focus of attention. Thus he was well equipped for this research project; and he embarked upon it at the right time to actually observe the onset of return and reconstruction. He traveled extensively in the region, visiting both villages where spontaneous remigration had started and government-run 'centre-village' resettlement projects.

Access to several of the evacuated regions remained restricted, and like many would-be returnees, Joost was repeatedly turned back at military checkpoints. But he succeeded in visiting many villages where resettlement was taking place and he provides us in this book with a detailed first-hand account of social dynamics and conflicts in the process. He is, to my knowledge, the only scholarly observer of this process of return to the village and the efforts to rehabilitate the Kurdish rural districts. That alone makes this a unique and significant

study. He adds moreover important new perspectives by placing his study in the broader historical context of population displacements in the region and the Turkish government's resettlement policies since the establishment of the Republic.

The village evacuations of the 1990s were not the first massive displacement of populations in the region, nor even the largest. The obvious earlier example is the massive deportation of all Armenians, followed by systematic slaughter, during the First World War. Many Kurds perceived a parallel between what had been done to the Armenians and the evacuation of Kurdish villages of the 1990s, although in the latter case there were no large-scale massacres. The Ottoman Empire had moved and resettled population groups over great distances as a means of territorial control, and the Republic of Turkey has also resorted to that policy. Kurdish uprisings in the 1920s and 1930s were punished by massive deportations to western Turkey, and Muslim ethnic groups originally from the Caucasus or the Balkans were resettled in the Kurdish region.

Many settlements show the traces of these and earlier population movements, in their physical structure and material culture, in folklore, in their names, and in the memories of their inhabitants. The four villages studies in this book illustrate that very well. Many towns and villages in the region have been officially renamed under the Republic, some even twice, in order to erase their non-Turkish character, but people continued using the old names. Some of the new Turkish village names, like İslamköy, moreover appear to give away the fact that the previous inhabitants were non-Muslim. The Armenians are very much present today in people's memories, in fact even more so than I found to be the case thirty years ago. Jongerden's case studies bring out clearly the complexity of the settlement issue and of the ethno-history of the region and thereby provide an important nuancing of earlier narratives of wholesale deportation and return.

Jongerden's micro-level studies of resettlement are complemented by a fascinating history of the attempts by planners and governments to come to grips with Turkey's extremely dispersed rural settlement structure. This has probably been the country's major and most untractable problem of governmentality. It has been observed of urban squatter settlements (*gecekondu*), which have expanded and consolidated themselves in contravention of all efforts at urban planning, that they give the lie to the claim that the Turkish state is strong, and society powerless vis-à-vis that state. In spite of heavy-handed measures of forced

migration, the rural settlement pattern shows even more clearly the limits of the power of the state. Nation-building and modernization demanded that the rural population be educated and otherwise disciplined, but the sheer number of settlements, their low average size, and difficulties of terrain made this an impossible task. From the early republican period on, planners of different ideological orientation have considered a drastic transformation of the rural settlement pattern, concentrating the population in much larger and more easily accessible units, as an essential measure. But the costs of such an operation are so forbidding that the plans were never implemented, apart from a few very recent pilot projects, as detailed in this book.

In tracing the genealogy of the 'center-village' concept to its different origins in rural development theories as well as counter-insurgency strategies, Jongerden makes a fascinating contribution to the history of state-society relations in Turkey and adds an important perspective to the history of the Kurdish conflict. The thinking of those who 'see like a state' in Turkey is meaningfully juxtaposed to the view from below in the village studies. Jongerden offers important new insights in both. This book will find recognition as one of the important studies of Turkey and Kurdish society at the turn of the millennium.

Heaven cried out, earth groaned Day grew silent, darkness emerged Lightning flashed, fire broke out [Flames] crackled, death rained down *Gilgamesh, Tablet IV*

We must cease once and for all to describe the effects of power in its negative terms: it 'excludes', it 'represses', it 'censors', it 'abstracts', it 'masks', it 'conceals'. In fact, power produces; it produces reality; it produces domains of objects and rituals of truth.

Michel Foucault

War has become a *regime of biopower*, that is, a form of rule aimed not only at controlling the population but producing and reproducing all aspects of social life.

Michael Hardt and Antonio Negri¹

The research for this book was conducted during the period 2002-2005, although its origins date back several years before that. In the summer of 1996, over the weekend of June 3-4, the United Nations Conference on Human Settlements (Habitat) assembled in İstanbul to 'endorse the universal goals of ensuring adequate shelter for all and making human settlement safer, healthier, and more livable, equitable, sustainable and productive'. Delegations to the UN Habitat Conference in İstanbul presented their governments' 'national reports' on how to provide adequate shelter, stimulate social development, eradicate poverty, protect the environment and develop the economy, all while adhering to good governance. The National Report and Action Plan prepared by the host country, Turkey, unfolded a plan for the development of a peaceful and stable city life, the improvement and renewal of gecekondu (shanty town) housing, and the provision of adequate shelter for those citizens who had lost their homes in the southeast of Turkev as a result of the twelve-year war between the state and the PKK. The report was purportedly a product of co-creation of nearly 244 organizations, three-quarters of which were non-governmental bodies or civil society organizations.

¹ Citations: (Dalley 2000: 69), (Foucault 1977: 194) and (Hardt and Negri 2004: 13).

Several civil society organizations, among them the human rights organization IHD (*İnsan Hakları Derneği*), criticized the *National Report and Action Plan* because, they argued, it was marked by 'omissions'. Firstly, the production of this national report on adequate housing and sustainable settlement was characterized by an institutional omission. Although the report was supposedly a product of co-creation between State and civil society organizations, non-governmental organizations claimed that the Turkish authorities had been selective in the process of (genuine) consultation, generally ignoring those organizations which took a critical stand against State policies, and particularly those concerned with the so-called Kurdish issue. The second omission was related to the content of the report, which largely ignored the issue of the destruction of shelter and the mass-displacement of the rural population in the Kurdistan region in southeast Turkey by the Turkish army.

Civil society organizations also criticized the UN for organizing a conference on adequate housing and social development in a country that had been systematically destroying settlements and people's livelihoods. In the shadow of the official UN conference, several civil society organizations organized an alternative habitat conference, in which such issues as the large scale displacement of the rural population in the Kurdistan region of Turkey was to be discussed. As background information, the Human Rights Association IHD distributed a report named 'The Burned and Evacuated Settlements' which documented the destruction 2,047 rural settlements in the Kurdistan region of Turkey up until 1996. A debate about such issues was not welcomed by the Turkish authorities, and the opening session of the alternative forum was disrupted by the police, who ordered the delegates to cease their activities and disperse. Although this intervention was severely criticized by delegates in the official conference, sessions of the alternative forum had to be cancelled. Eventually the frightening and violent evacuation of rural settlements could only be discussed in a remote location in the Bevoğlu guarter in İstanbul.

I was in Istanbul during this time, participating in some of the sessions of the alternative forum. Together with two colleagues, for three weeks I carried out interviews for a collaborative publication on the displacement of the rural population in the Kurdistan region of Turkey. We interviewed Kurds in Istanbul whose villages had been destroyed and evacuated and who, frankly, had gone through a living hell. These victims of the violent campaign of displacement had settled in new districts on the city outskirts, such as Umraniye, where they crowded

in with relatives and constructed shanty dwellings, or they had rented rooms in one of the dilapidated backstreets of an old quarter like Beyoğlu.

Among the people we interviewed was an elderly couple in their seventies, occupying one such room in a ramshackle building in Beyoğlu. The man explained how, the year before, in 1995, the Turkish army had forcibly evacuated and then torched his village near the district town of Ovacık in the province of Tunceli (Dersim). He explained to us that this was not the first time that the village in which he lived had been evacuated and destroyed by the military, displacing him and his family. In the summer of 1938, in his early childhood, he had been among the people from Ovacık who were herded together by soldiers to be deported, first to Hozat and later to Elaziğ. From there, the families had been scattered over Turkey, some to Konya, others to Balıkesir, Bolu, or Çankırı. Only after an exile (*sürgün*) of more than 10 years were he and his family finally permitted to return. 'How many years', the man asked, 'Will it take until we are allowed to return this time?'

Ironically, the issue of people's return to their villages had entered the political agenda in Turkey already in 1994, one year before the evacuation of the village of the old man and his wife. It reminded me of a poem by Bertolt Brecht in which he wrote that when the rulers talk of peace the common people must be prepared for war. Were the return initiatives of the Turkish government newspeak for evacuation, to give an impression of government action in order to silence critics? Did they fail to materialize because of institutional disarray or disagreement? Or was there another explanation? Whatever the reason, between 1995 and 2000 various return initiatives were announced, including the 'Village Return Southeast Anatolia Restoration Project' (Köye Dönüs Güneydoğu Anadolu Onarim Projesi) and the 'East and Southeast Anatolia Village Return and Rehabilitation Project Sub-Regional Development Plan' (Doğu ve Güneydoğu Anadolu Bölgesi Köye Dönüş ve Rehabilitasyon Projesi Alt Bölge Gelişme Plan), and yet none came to fruition. Instead, village evacuations continued and the implementation of village return schemes failed to materialize. Relatively few people returned to live again in their villages.

Five years after the UN Habititat conference, my visit to İstanbul and the interviews with displaced villagers, the Netherlands Organization for Scientific Research (NWO) awarded me a grant for the study the issue of 'return', thereby affording me the opportunity to investigate the questions that had been playing on my mind. I settled in Diyarbakir,

the main city in the southeastern region, where a large proportion of the displaced population had settled, on either a temporary (transitional) or permanent basis. In the city, displaced villagers had created their own 'spaces' (coffee-houses, grocery shops, etc.), spaces where one could meet the displaced villagers and which made it possible to travel from 'village' to 'village' in the city. Also I traveled in the area, and did part of my fieldwork in evacuated settlements that had been re-inhabited. In the course of this study I became convinced that the issue of return was part of a larger phenomenon, *the production of space*, and that war, rehabilitation and (re)development, the constituting elements of return, had to be analyzed from this perspective. This had the effect of expanding the limited study of return into a larger project investigating the production of space by settlement and resettlement projects, of which the issue of return was the immediate concern, but not the only object of study.

During this research I found it striking that after decades of village evacuations and displacement and the more than ten years that the issue of return had been on the Turkish political agenda, several studies had been published about return from a legal and human rights perspective, but none from a sociological one. The issue of return as a whole had not been the object of a sociological study, let alone one based on fieldwork. In spite of difficulties and obstacles, I persisted in completing the study and writing this work, partly inspired by a poem by the Kurdish writer, Bêrî Bihar (2002):

Kes tûne bû	There was nobody
Binivîse pirtûka me.	To write our book.
Em bi tevahiya jiyana xwe,	All our lives
Li benda destekî bûn,	We had waited for the hand
Ku porên me miz de.	To caress our head.
Di bin lihêfekê de	Under one blanket
Deh pê û penc serî.	Ten feet, five heads.
Tiştê me germ dikir,	Warming ourselves
Xuşk û biratiya me.	With brotherhood.
Li benda çîrokekê man,	Waiting for a story
Di heman jiyana xwe de,	The whole of our lives,
Kesî ne got ji me re,	But nobody told us,
Em nebirin xewnên rengîn.	Nobody took us to colorful dreams.

This is not a book that will bring anyone colorful dreams. But it does tell an untold story, or at least, takes up an original subject. Many of the displaced and returnees with whom I spoke in my research encouraged me to write their stories. This book could not have been written without these people, people who shared with me some of the darkest periods of their lives. I do not imagine myself to have written *the* book on the sociology of return, but I do hope to have made a contribution, to have revealed some of the logic of evacuation, displacement, and return, and to have articulated a critique that implies alternatives, alternatives both to the kinds of state policies described and to the policies of the state *per se*. Finally, instead of creating nightmares, I hope to have written a book that may just help to make some dreams true.

CHAPTER ONE

INTRODUCTION

"It is a stupid name enough!" Humpty Dumpty interrupted impatiently. "What does it mean?"

"Must it mean something?" Alice asked doubtfully.

"Of course it must", Humpty Dumpty said with a short laugh: "my name means the shape I am—and a good handsome shape it is too. With a name like yours, you might be any shape, almost."

Lewis Carroll¹

The Logic of Resettlement

More than five decades ago the political scientist Robert Koehl (1953) highlighted the essential logic of resettlement—as the attempt to dominate a region by removing from it all those who are believed to be uncontrollable, and filling it instead with a controllable population. Practices of resettlement, he argued, are intended to master a territory. Koehl evaluated resettlement as a means of cleansing and exchanging populations, and related these resettlement practices to the process of transformation by which empires became nation-states and the consequent concern of these states with the characteristics of their subjects. He argued that as early as the 18th century political theorists had taught that a disciplined, productive population was the true wealth of a sovereign. The goal was to maximize the population, by marriage or conquest, without much regard to people's (cultural) characteristics. However, at the turn of the 20th century something dramatic occurred. Important European imperial state-actors-the Ottoman, Austro-Hungarian and Russian empires-disintegrated and new states emerged with their population politics modeled on the idea of nationalism, a political concept holding that the borders of political units (state) and cultural units (nation) should coincide and teaching that the power of a state depends on the degree to which its subjects

¹ Lewis Carroll, 'Through the Looking Glass', 1872.

CHAPTER ONE

respond to the ideal of the particular cultural identity that is thought to characterize the nation (Koehl 1953: 231). Since the borders of states rarely corresponded with those of 'cultural units', the conviction that these borders ought to coincide gave rise to the idea of resettlement, an exchange of populations between political-cultural entities employed as a method of bringing logic to the map.

The idea of bringing logic to the map comprised the territorial reshuffling of people between states and aimed at overcoming the discrepancy between the nationalist ideal of congruence between political and cultural units and the reality on the ground. This spatial binding of polity and culture—all as if they are instances of the same substance, the nation-marks the modern project of nationalism. Its aim is the attachment of a culture-based political regime to space and, as such, create the territorial belonging of 'the nation'. Initially, the term resettlement was defined as the physical transition of an individual or group from one society to another, or from one political area to another. It referred to such practices as the so-called transfer of populations between political entities by international agreement (Koehl 1953: 232; Stola 1992: 326), such as the population exchanges agreed between Turkey and Greece in 1923, an inter-state reshuffling which affected more than one and a half million people (and which will be discussed in more detail in chapter 5).

The idea of resettlement as a tool for the management of populations aiming at the production of a congruence between state and culture is a modern one and a key proposition of social and political science. It is hold for a functional logic of modernity. In an article on Turkey, the modernist anthropologist, philosopher and sociologist Ernest Gellner argues that resettlement, interpreted as eviction from a particular political-cultural entity, is not only one of the options a state has for the production of congruence, but also an inevitable one. People, he argues, have to be competent in the idiom employed by the educational, economic, and administrative bureaucracies that surround them, and their personal characteristics must be compatible with the self-image of the culture in question. If people master the dominant idiom—and it is an abstract idiom that can be mastered only through formal education-and are acceptable to it on the basis on their personal characteristics, then they can acquire membership of the nation. If not, their life is a series of humiliations. Gellner argues that this basic situation of modernity forces people to be nationalists. If they do not, people have a number of options, from gradual assimilation to

INTRODUCTION

migration and commitment to an alternative, competing nationalism. Society, he says, has similar options regarding those who do not fit its paradigm, from assimilation (assimilation being a two-way process, supposing assimilation *of* as well as assimilation *into*), to expulsion and murder ('ethnic cleansing'). These, Gellner says, are the processes we have been witnessing in the twentieth century and the basic underlying pattern of nationalism, requiring, as it does, a sufficient congruence between state and culture for a viable polity. Resettlement, understood as the deportation of people from one political entity to another, is simply considered a necessary and inevitable condition of modernity. For Gellner, and many others, it is just a fact of modern life (Gellner 1997: 239–240).

However, the management of populations and the territorial production of a congruence between political and cultural units, is not only to be described in negatively, in terms of exclusion and deportation, for power is productive: power produces reality, creating domains of objects and rituals of truth (Foucault 1977: 194). A fundamental problem and primary activity of nation-states is the production of the social category of 'the people', the production of population. 'A social formation only reproduces itself as a nation,' the philosopher Balibar argues, 'to the extent that through a network of apparatuses and daily practices, the individual is instituted as homo nationalis from cradle to grave, at the same time as he or she is instituted as homo oeconomicus. politicus, and religiosus' (Balibar 2002: 93). Fostering a population becomes the purpose of administration. The individual is a fabricated reality (Foucault 1977: 194).² The process of fabricating people as 'the people' is analyzed in Eugene Weber's 'Peasants into Frenchmen: The Modernization of Rural France, 1870-1914'. Weber not only argues that peasants became Frenchman only in the closing decade of the 19th century, but also describes the means for the production of national identity (Weber 1976: 292-302; 303-18)-for example through the use of 'education' and 'military service'. In this study, we are concerned with an understanding of spatial practices, in particular the practices of settlement and resettlement, as a means for the constitution of social life, focusing on the production of a Turkish national identity and the advancement of the Turkish state-administration.

² Gellner too seems to acknowledge this, but he takes it as a fact of life, not as one of its basic problems.

CHAPTER ONE

The Study of Resettlement

Broadly speaking, one can say that the meaning of the word *resettlement* is derived from the verb *to settle.*³ *Settlement*, the noun form of the verb, is defined as the movement and establishment of people upon the land in some relatively permanent matter. By common usage, the prefix *re*before *settle(ment)* tends to carry the additional idea of force, implying an enforced movement, a particular kind of dislodgement. *Re-settlement* thus incorporates a form of *de-settlement*, with *settlement* being the more inclusive concept, and *resettlement* used only where there is a particular form of dislodgement *before settlement* (Chambers, 1969: 11). Whereas *resettlement* is essentially about leaving and ejection, *settlement* focuses on arriving and integration. The difference is one of perspective, and, because this is about tendency and implication, there is not a clear demarcation between the two.

Both settlement and resettlement involve a planned, selective, and controlled transfer of populations from one area to another and a (re)constitution of social life. Settlement and resettlement are not necessarily schemed, but they often are paired with the concept of a scheme. The word *scheme* (settlement scheme, resettlement scheme, used synonymously with *project*), basically refers to the idea that the (re)settlement is organized as an elaborate and systematic plan of action, including provision for shelter construction and the reconstruction of livelihood, a plan which is specified in time and scope and for the execution of which identified personnel and resources are allocated. However, as we shall see, resettlement is not necessarily schemed. In Turkey during the 1990s, hundreds of thousands of Kurds were evicted by the state from their homes and villages. This represented a resettlement, as opposed to just evacuation, insofar as the Kurds were forcibly directed from rural to urban entities, in the initial instance. They were not resettled in a strict sense of e.g. rehoused, but only in the looser sense of being told which town/city to go to first (the nearest, generally, after which they could migrate elsewhere, to other cities, which many did). This could be termed an *orchestrated* or *tracked* resettlement, as opposed to a *specified* or *schemed* resettlement.⁴

³ The root—settle, affixes—re & ment > re + settlement or resettle + ment.

⁴ The territory from which the Kurds were evacuated was not, by and large, resettled. It was just left, empty.

INTRODUCTION

The study of resettlement is biased towards the study of schemes (specified resettlement). Such schemes are attractive by virtue of their visibility and their relatively clear boundaries. Although the literature on resettlement has been growing since the 1960s and is now quite rich, it cannot really be said that an organized body of theory about [re]settlement schemes has emerged. Only a few attempts have been made to develop a comparative or analytical framework (notably, Shami 1993; Chambers 1969; Muggah 2003a, 2003b). Not only has research been constrained by scholars informed by the particular approaches and perspectives of their own disciplines (a conceptual dynamic), but it has also been dictated by the division between the resettlement of oustees and of refugees as determined respectively by the World Bank and UNHCR, which have been allocated responsibility for the categories of people created (an institutional dynamic). This division has been particularly restrictive, as the two institutions in question have created research fields that are stubbornly separated from each other and have attracted distinct sets of academic followers. It is a compartmentalization that undercuts conceptualization and undermines research (Voutira 2000).

The institutional logic of resettlement studies is also largely responsible for the prevalence of engineering approaches, i.e. studies that are supposed to contribute to improvements in the design and performance of resettlement practices. These have encouraged a type of research that concerns itself with 'practicalities' related to resettlement, such as criteria for the identification and selection of settlers, the organization of population transfers, the provision of shelter and reconstruction of livelihood, and organization of the process in more efficient ways and at lower costs (Stola 1992). For example, although Robert Chambers' (1969) work on settlement schemes in tropical Africa includes an abstract analysis of resettlement, it is primarily concerned with practical policy implications, including the allocation of activities, staff, and definition of roles. Another (and more recent) example is Michael Cernea's (2000) model for the prevention of adverse effects in resettlement, developed for the World Bank. The starting point of Cernea's work is what he refers to as a fundamental dilemma in the displacement of populations for reasons of development. The development claim is that resettlement may be engaged in to improve living conditions of the people as a whole, but such resettlement actually destroys the means of existence of those people who are displaced, often resulting in impoverishment. Such adverse effects of developmental resettlement

CHAPTER ONE

are justified on the basis of the greater good of the greater number, a principle that Cernea dismisses as intolerable, because in reality it justifies an unequal distribution of costs and benefits, in which some people enjoy the gains of development while others have to bear its pains. Instead, his aim is to prevent the negative effects from occurring in the first place. Thus, he develops a resettlement model based on the sociological concept of risk.⁵

Cernea argues that all forced displacements are prone to risks, but not fatally condemned. He proposes to deconstruct risk into its so-called 'principal components' and target strategies to prevent their occurrence. The prediction of risks has to serve as a 'self-destroying prophecy'. Cernea identifies eight resettlement risks: landlessness, homelessness, joblessness, food insecurity, increased morbidity, marginalization, loss of access to common property resources, and community disarticulation. Overcoming the pattern of impoverishment requires risk reversal. The directions of strategies to be taken are from landlessness to land-based settlement, from homelessness to house reconstruction, from joblessness to re-employment, from food insecurity to adequate nutrition, from increased morbidity to improved health care, from marginalization to social inclusion, from loss of access to restoration of community assets and services, from social disarticulation to networks and community rebuilding. The aim of the model is not only to foresee adverse events, but to anticipate and prevent them (the 'self destroying prophecy'). The risk model is attractive for those 'doing' resettlement, and tends to turn social scientists into social engineers concerned with improving resettlement practices.

The motivation for the present work, however, was to question resettlement itself. This implies that enquiries are spread beyond disciplinary limits, and across the institutional divide of 'development' and 'conflict' related resettlement. The aim is to probe state-institution philosophies about the organization of social space and the constitution of social life.

⁵ Cernea defines risk as the possibility and probability of an intervention triggering adverse effects within a certain course of social action.

Space, State and Nation

A fundamental position taken here is that resettlement and settlement practices in the 20th century represent a modern phenomenon. From the outset, I would like to distinguish modernity from modernization. Originally, in the 18th century, modernity was understood as a project of liberation and radical democracy, comprising the idea that every citizen is a part of the sovereignty and can acknowledge no personal subjection (Paine, 1791–1792). During the course of the 19th and 20th centuries, however, another interpretation of modernity became dominant, one based on the idea of state-based nation (and culture) and a capitalist mode of production. A political and academic project founded upon the nationalist and capitalist usurpation of modernity emerged in the 20th century and was developed into a major theme in post-second world war social and political sciences.

The concept of modernization first became fundamental in the vocabulary of American and European scholarship during the 1950s and 1960s, aiming to provide an alternative explanation of development to Marxist scholarship. More than just a research object, however, modernization was treated as a guiding principle. In the economic domain, it was associated with the development of capitalist relations of production ('free' labor, 'free' market); in the political domain, it was equated with the creation of powerful authoritarian states (with a particular role for military institutions, since the perceived impersonal social relations of the military were considered exemplary of what was universal in modern society); while in the cultural domain, it was held responsible for the production of reform, and contributed to the creation of state-based nations (such as Turkey). It was in this nationalist cultural context of modernization that resettlement emerged, as a tool of states and proto-states, a technology contributing to the realization of modernity's nationalist content, and with a scope varying from the assimilation of peoples to the physical 'cleansing' and appropriation of land. Its aim is the territorial production of culture. With Michael Mann (2005: 2), I agree that, as a technology, ethnic cleansing is essentially a modern phenomenon, its death toll in the 20th century dwarfing that of all previous centuries. Yet it is not so much the product of democracy (demos), but resulting from the division of people into cultural categories, that is to say, producing and productive of nationalism.

A key feature of modernization, as a project emerging from the idea of state-based nations and the production of homogenous cultures, is

that is destroys in order to create (Harvey 1989: 16). This image of creative destruction-originally introduced in 1942 by the economist Joseph Schumpeter to depict the process of industrial transformation—is of crucial importance as it is itself derived from the modernist project in two different ways. At an abstract level, the project of modernity is faced with the dilemma of how to create a new world that transcends the old one. Since modernity aims at the transformation of society, a transformation that involves a transition from traditional to modern social structures and cultures, the discourse of modernity necessarily includes a destruction of the old society-and of course we have seen this manifested in countless (and accelerating) wavs across the world over the last couple of centuries.⁶ More particularly, however, modernity was transformed from a project of liberation from within into a project imposed from above. Developed into a state-based, nation-building project, the social became the mere object of transformation (instead of subject of its own history). Modernization emerged as a narrow sterile path from the deeds and discourses of political elites, who considered the destruction of the old society so urgent that it seemed not to matter what methods were used This idea has not be expressed any better than by the words of Turkey's founding father, Mustafa Kemal (Atatürk), who once said in a speech that 'civilization [i.e. modernization] is such a fire that it destroys those who ignore it' (Kasaba 1997: 22-30). The literary archetype is Goethe's Faust, who forces everybody to create a new (social) landscape and eventually deploys Mephistopheles to kill an old couple who live in a small cottage by the sea for no other reason than that they do not fit his master plan (Harvey 1989: 16).

It is difficult to separate the project of modernization from the destruction through which it has been achieved and, moreover, the violence with which this destruction has been accomplished. The theory itself holds that violence is an anomaly, associated merely with the process of transformation. Modernization theorists argue holds that violence is rife in societies that have not yet fully modernized and are in the process of transition (from traditional societies based on mechanical

⁶ Key works in this respect are Eric Hobsbawm's Laboring Men (1964) and the book he co-authored with George Rude, Captain Swing (1969). Other studies employing the idea of creative destruction are those of Walker Connor on nation building and nation destroying (Connor 1994), and Eugene Weber on turning peasants into Frenchmen (Weber 1976).

solidarities to modern societies based on organic solidarities). In modern society, it is argued (naively), all the members contribute in an organic matter to the total functioning of society, and social relations between individual members and between members and the collectivity are constituted in a peaceful environment; in the process of a changeover to such a society, however, when social roles and rules have not yet been clearly defined or adapted to each other, when social structures and social culture are in a process of integration and state institutions are weak, then imbalances might occur which cannot be legitimized or mediated by (state) institutions—resulting in violence. Violence is a state of exception related only to the stage of transition, a symptom of unfinished modernization (Soeters 2005: 119–121). However, the modernization project, qua project of creative destruction, *itself* both indirectly elicits and directly generates violence.

An important way in which violence is directly generated in the creative destruction aspect of the modernization project is through the institution of the army. The role of violence in the achievement of modernity is aggravated, defined even, by the fact that, as a project to be implemented in non-western countries (the primary object of modernization-theorists), the (national) army was identified as the most important 'actor of transformation'. The army supposedly modernizes society from above, since, according to modernization theorists, it had to be assumed to be an institution both modern and capable (equipped with the means to use force against opponents and impose its project, i.e. to construct modern society) (Koopmans 1978).⁷

Summarizing, not only is creative destruction and the associated violence a condition of modernization, but also the army, the most important state institution in which the monopoly on violence is institutionalized, is considered the main actor producing and reproducing modernity. Thus, violence is an intrinsic feature of modernity. This may come as something of a shocking conclusion, perhaps.

⁷ In Turkey, the army is very clearly cast in such a role (Knudsen 2005). From the very foundation—in armed conflict and definition through the personality of Atatürk, general and then president—to the periods of military dictatorship and institutionalization of military power through the National Security Council, MGK (*Milli Güvenlik Konseyi*), the army has, in varying degrees, acted, presented itself and been perceived as the guardian of Kemalism (i.e. modernization) (see also Ch. 4.4).

Space

Resettlement is a spatial practice. Not long ago, space was understood simply as an empty area, like a blank canvass. This idea goes back to discourses on space developed in the 17th century by René Descartes and Isaac Newton. In Descartes' geometrical scientific method, space was conceptualized as uniform and continuous in all directions. Newton recast the idea as absolute space, which, in addition to its geometric regularity, was held to be independent from all time, matter and motion (Lefebvre 1991: 1–2; Poovey 1995: 28). Historically, twentieth century sociology inherited a conception of space from classical physics as essentially abstract, as fixed and independent of what was in it. A fundamental assertion of this work is that space is not to be viewed an abstract entity external to society, but that each society is characterized by a new organization of space and of people in space, a postulate which is directly derived from the work of Henry Lefebvre on the production of space. Lefebvre argues that each society forges or appropriates its own space, whence the need for a study of that space, with the initial requirement being that we apprehend it as such, in its genesis and form and with its particular centers. Space is a product, and our knowledge of it must be expected to reproduce and attempt to expound the process of production-as, for example, does Marshall Berman in his description of the modern landscape as socially constructed (Berman 1983: 16-19), or Kerem Öktem in his analysis of the transformation of the Anatolian settlement of Urfa into a Turkish city as an example of the construction of geographies of nationalism (Öktem 2005). The object of our interest should shift from things in space, as if space relates to us as an external object, to the actual production of space, or, space as a product (Lefebvre 1991: 31 and 36-37).

In seeking to understand space as a product, Lefebvre introduces three moments of social space—the perceived, the conceived and the lived. These three moments correspond respectively to spatial practice (the externalized material environment), the representation of space (a conceptual mode, a way of thinking and understanding about space), and representational space (the affective experience of space and its associated symbols and signs). Spatial practices are comprised of physical structures, the network of roads and buildings the demarcations of land into plots, etc; representations of space are conceptualized abstract spaces, conceived as knowledge and discursively constructed by scientists, planners and engineers, etc.; and representational space is the space

of everyday life, which has an affective kernel, a symbolic meaning, such as a house of prayer, a coffee-house, or a shopping center. The production of space takes place through a 'trialectical' relation between material environments, conceptual modes of knowing, and lived experiences (Lefebvre 1991: 31). This work is informed by the practice and representational aspects of Lefebvre's trialectic, namely, the dynamics of spatial practices (the construction of a material environment in the southeast of Turkey) and the engineering of lived experiences (such as turning Anatolian Muslim into Turks).

In addition, and related to, spatial practice and representational space, two contradictory modes of representing *modern* space are employed. The classical understanding, influenced by such thinkers as Emile Durkheim and Ferdinand Tönnies, in which modern space is conceptualized as urban and industrial, is distinguished from an alternative understanding, in which modern space is represented by an egalitarian settlement type, beyond the rural-urban and agricultural-industrial divides, creating a hybrid *rurban* or *agrindus* form. Both of these representations of space, it will be argued, are to be related to particular spatial practices (urbanization as the construction of urban settlements and the physical transfer of people from the countryside to cities, and urbanization as the development of a new type of settlement in the countryside, forging a population neither urban nor rural). These two forms of urbanization were both identified by their proponents with the production of a *homo-nationalis*.

The project of producing space, in the context of producing nationbased states, is essentially a project of binding political authority and cultural identity to space, or, more specifically, to the creation of the nation based state as a *territorium*. This attachment of a political-cultural identity to space, or the production of its spatial belonging (*territorium*), has been one of the central features of nationalism, and needs explanation. The production of the political-cultural spaces of nationalism is a matter of constant concern, and a process that cuts through the segmentation of Turkish history into the 'traditional' Ottoman era and the 'modern' republican era. The binding of political and cultural authority to space did not end and did not start in 1923, with the proclamation of the Republic of Turkey and recognition of its borders by major European states in the Treaty of Lausanne-although, of course, these events did first announce Turkey as a nation-state and determine its initial international borders, thereby establishing the space over which the new regime was declared sovereign and allowed to develop and implement

its own understanding of national space and associated spatial practices. As will be discussed, a particular concern was the establishment of state institutions in rural areas, where custom laws prevailed, where feudal ties and traditional practices continued to hold sway and where, from the perspective of the state, an administrative vacuum existed. Concerned with engineering its national project, the new political regime in Ankara thought that the principal shortcoming of rural Anatolia was the dispersed structure and small size of the myriad rural settlements. Relatively inaccessible to the limited resources of the nascent state and with the innate resistance to change of rural settlements anywhere, these villages and hamlets were considered fortresses of resistance against the national project. Politicians and political thinkers were convinced that a new, 'coherent' structure of rural settlements, importantly of greater size and integrated in administrative centers, was needed in order to be able to establish the authority of the state in the countryside and develop a national body of people, the population.

Box 1.1 The Borders of Turkey as Determined by the Treaty of Peace with Turkey, Signed at Lausanne, July 24, 1923 (Source: Carnegie Endowment for International Peace, 1924)

Section I. I. Territorial clauses.

Article 2.

From the Black Sea to the Aegean the frontier of Turkey is laid down as follows:

(1) With Bulgaria:

From the mouth of the River Rezvaya, to the River Maritza, the point of junction of the three frontiers of Turkey, Bulgaria and Greece: the southern frontier of Bulgaria as at present demarcated;

(2) With Greece:

Thence to the confluence of the Arda and the Maritza: the course of the Maritza; then upstream along the Arda, up to a point on that river to be determined on the spot in the immediate neighborhood of the village of Tchorek-Keuy: the course of the Arda; thence in a south-easterly direction up to a point on the Maritza, 1 km. below Bosna-Keuy: a roughly straight line leaving in Turkish territory the village of Bosna-Keuy. The village of Tchorek-Keuy shall be assigned to Greece or to Turkey according as the majority of the population shall be found to be Greek or Turkish by the Commission for which provision is made in Article 5, the population which

has migrated into this village after the 11th October, 1922, not being taken into account; thence to the Aegean Sea: the course of the Maritza.

Article 3.

From the Mediterranean to the frontier of Persia, the frontier of Turkey is laid down as follows:

(1) With Syria:

The frontier described in Article 8 of the Franco-Turkish Agreement of the 20th October, 1921

(2) With Iraq:

The frontier between Turkey and Iraq shall be laid down in friendly arrangement to be concluded between Turkey and Great Britain within nine months. In the event of no agreement being reached between the two Governments within the time mentioned, the dispute shall be referred to the Council of the League of Nations. The Turkish and British Governments reciprocally undertake that, pending the decision to be reached on the subject of the frontier, no military or other movement shall take place which might modify in any way the present state of the territories of which the final fate will depend upon that decision.

Article 4.

The frontiers described by the present Treaty are traced on the one-in-amillion maps attached to the present Treaty. In case of divergence between the text and the map, the text will prevail.

To change life, one has to change space. The credo that for the production of new social relationships in society one needs to produce a new social space was important for the new political elite in the Republic of Turkey. The generals and politicians, bureaucrats and advisors of the new regime were not only concerned with the development of a compact space as a means for the 'technical' downscaling of administration: they also believed that the construction of a new settlement type and a new settlement structure would contribute to the creation of new social relations. Localities were now considered instances of the nation, which was represented as everywhere the same, from west to east and north to south. But it still had to be produced. The uniform application of particular elements in the design of new villages, becoming prevalent in the 1930s, aimed to appropriate local places in the abstract space of the nation-state. In these new villages, a main street would run to a square (*Republican Square*) with a statue of Atatürk in the middle (to emphasize his centrality in the new social order); and at the head of the

square there would be a People's House (*Halk Evi*), a building designed for the teaching the ideals of the Kemalist revolution, for the party's exercise of political power, and for the administration of the locality. The centrality and integration of the cultural, political, and administrative institutions of the state (and the manifest absence of a mosque) is revealing from the point of view of the social relations the state aimed to construct in the public domain. Space was represented as isotropic and materially associated with homologies and seriality, e.g. reproducible products (Poovey 1995: 29). The most important reproducible product became the Turkish man (and woman).⁸

In Turkish scholarship, resettlement is treated as one of the most important instruments of nation-state building. In general, Turkish social science literature holds to the proposition that resettlement gave Anatolia its Turkish imprint (Ari 1995; Karpat 1985) or, more specifically, contributed to a 'nationalization' of the petty bourgeoisie (Keyder 1979–1980). Other writers, however, have emphasized the destructive content of resettlement (Besikci 1991a; 1991b; Van Bruinessen 1997), highlighting how the project of modernization involves destruction in order to create (Harvey 1989: 16). The Turkish sociologist, İsmail Besikci, has clearly demonstrated this in the Kurdish case with a series of seven studies in which Kemalist policies towards the Kurds are analyzed as instances of 'nation-destruction'. Two of the seven volumes of this important work are concerned with the (re)settlement of Kurds. Volume 1 discusses the Settlement Act of 1934, which constituted the legal framework for the resettlement of Kurds as a method of assimilation; and in Volume 4 there is discussion of a special law passed in 1935, which placed the province of Tunceli under military rule and prepared the way for brutal military campaigns in 1937 and 1938, in the course of which a considerable part of the population was killed

⁸ Female emancipation was also a central plank of the Kemalist project (e.g. equality of inheritance was enshrined in law just three years after the foundation of the republic, and complete women's suffrage was gained as early as 1934)—the state rejection of traditional, Islamic-influenced gender inequalities being intricately interwoven with the production of a national culture as one aspect of its secularist, post-Ottoman modernism. Indeed, from the outset, the Turkish nation-state was self-consciously defined in terms of modernity. Other aspects productive of a national culture of modernism, in addition to the central focus here on spatial practice, included Mustafa Kemal's 'reforms', which ranged from abolishing the caliphate to purifying the Turkish language of foreign words, from adopting a code of civil law to replacing Friday with Sunday as the official day-off, from developing a unified system of universal education to banning the fez.

and many of the survivors deported to western Turkey (Bruinessen 2003–2004).

Compared to the discussion of resettlement, settlement has been seriously understudied in Turkish scholarship. The spectacle of deportation has attracted considerably more attention than settlement policies, for obvious reasons, but actually it was the latter which entailed the more comprehensive attempt to assimilate people and appropriate land, and by a long way. An exception to the Turkish academic neglect of settlement is Fuat Dündar's study of the settlement policy of the Committee of Union and Progress between 1913 and 1918 (Dündar 2002). Dündar analyzes the immigration and settlement policies of Turkish nationalists during the last decade of the Ottoman Empire, interpreting them as instances of 'population politics'. In this work, a development of Settlement Wars (2006), my doctorate thesis, settlement and resettlement are discussed as means by which the Turkish state has created and managed its territory, through both the (integrative) production and (dislodging) productive destruction/destructive production of (the) population(s).

The State

Resettlement and settlement practices will be discussed as modern methods of nation- and state-building, implemented by violent means if necessary. The concepts of state, nation and nation-state need some proper introduction, since a confusing conflation of key concepts ('a nation is a state is a people is a....') has characterized the study of states and nations (Connor 1994). We cannot, like Humpty Dumpty, the curious figure in Lewis Caroll's world, just make words mean what we choose them to mean. We need to be clear about the definitions we adhere to, while at the same time recognizing the malleable character of concepts. Concepts do not have fixed meaning, independent of space, time and the perspective of the individual employing them.

In a famous definition, Max Weber says that a state 'is a human community that successfully claims the monopoly of the legitimate use of physical force within a given territory' (cited in Faulks 1999: 20). This definition is problematic for two reasons. First, the juxtaposition of 'physical force' and 'legitimate use' is contradictory. If the State is legitimate, why does it have to rely per definition on violence to control its population? Second, the definition of the state as a 'human community' leads to the inter-changeability of the concepts state and nation. A better definition is given by Anthony Giddens (1989: 301), who says that 'a state exists where there is a political apparatus [...] ruling over a given territory, whose authority is backed by a legal system, and by the capacity to use force to implement its policies'. What Giddens calls a 'political apparatus' is specified by Faulks' definition (1999: 2), as a set of tightly connected institutions concerned with the administration and control of a geographically determined population. Giddens and Faulks are to be preferred to Weber here for two reasons. First, their definitions do not place the emphasis on the use of violence—but on the administration and control of a geographically determined population (backed by force). Second, the state is not equated to a community, but conceptualized as a set of interconnected institutions which prevails within a particular territory.

However, we should also be precise about the description of the state as a political apparatus (Giddens) or set of institutions (Faulks). In his "Notes on the Difficulty of Studying the State" Philip Abrams (2006: 118) argues that the state does not exist as a real entity and at the best is an abstract-formal object. Alternatively, following the Marxist political scientist Ralph Milliband, he proposes to speak about a state-system as a cluster of institutions which does not have any particular unity (ibid.: 119, 125). The idea that we should abandon the idea of the state as a freestanding entity-be it agent, structure, instrument or organizationis also shared by other social and political scientists (Mitchell 2006: 184). The idea of the state as a cluster of institutions, not necessarily 'tightly connected' and in particular circumstances 'loosely related' or even⁹ 'contradictory' (a cluster of institutions, that is, concerned with the administration and control of a geographically determined population), will prove to be an important notion in the analysis developed in this work. It will be used to explain contradictory policies and practices in settlement and resettlement by various state institutions.

Regarding the relationship between state and nation, Wallerstein (2002) holds that a systematic history of the modern world shows that, in almost every case, states have preceded nations. Wallerstein further argues that any particular state creates a corresponding nation via a functionalist logic: states find themselves frequently threatened by

⁹ In the modern world, culture does not mark status, argues Gellner, but the boundaries of political units. Here, he follows the footsteps of Max Weber, who strongly emphasizes the impact of bureaucratization on culture. For Gellner, the coincidence of state and culture took us to the age of nationalism (Gellner 1983).

internal disintegration and external aggression, against which the idea of 'the nation' provides necessary cohesion.¹⁰ The historian Hobsbawm also argues that it is not nations that produce states, but vice verse (Hobsbawn 1990). Yet he does not consider the nation to be inevitable or a functionalist artifact of statehood, as Wallerstein does, but sees it as a product of a political phenomenon called nationalism that entered human history at the end of the 18th century.

In itself, the definition of nationalism is not very problematic. Hobsbawm defined nationalism as the principle holding that the borders of state and nation should coincide (Hobsbawn 1990: 9). Likewise, Gellner defines nationalism as the belief or principle that cultural and political units in society should be congruent (Gellner 1997: 240). However, the principle of congruency is based on the widespread assumption that a nation is to be considered a '[human] collectivity existing within a clearly demarcated territory', even though the idea that human collectivities are spatially organized in separate entities is extremely questionable (Giddens 1985: 4). Nations do not exist as packaged bundles of people waiting for a state to be drawn around them (Taylor 1985)—on the contrary, the territorial organization of (imagined) human collectivities is a main concern of 'nation-states'. Nations do not explain states, but need explaining themselves (Öktem 2004).

Nations and Nationalism

Studies of nations and nationalism divide roughly into two streams, which we may categorize as the 'primordialist' and 'modernist'. The primordialist holds that nations are perennial and natural. Acceptance of the latter entails acceptance of the former, but not the other way around. It is possible to argue that nations and nationalist ideas and sentiments have existed throughout history, without being 'in the blood'. Perrenialists may simply claim that the nation is a larger and upgraded kind of 'ethnicity',¹¹ as Anthony Smith does (Smith 1986: 12–13).

¹⁰ One has to be careful not assume that 'nation-building' automatically produces cohesion. Jean-Paul Sartre rightly argues that nation building also *produces* 'difference', e.g. minority ethnic, religious, etc. groups. This is also elaborated upon in 'Nation-Building or Nation-Destroying', an article written by the political scientist Walker Connor (1994), which discusses some of the difficulties nation-states have with 'national minorities', and the resistance of national minorities to integration and assimilation, a collective resistance that may contribute to the development of a collective (national) identity.

¹¹ The antique term ethnicity (ethnos) covers a variety of usages, but the common

According to Smith (ibid.: 22–32) ethnos has six dimensions: a collective name, a common myth of descent, a shared history, a distinctive shared culture, an association with a specific territory, and a sense of solidarity. The nation originates from the ethnos, according to Smith, and the main difference between the two is that the latter does not have a common polity.

The modernist approach to nations and nationalism holds that they are essentially modern phenomena. The modernist Ernest Gellner (1964; 1983; 1997) asserts that i) nationalism is the inevitable consequence of industrial society (Gellner 1983: 39; 1997: 240), and ii) nationalism engenders nations, and not the other way around (Gellner 1964: 55). Underlining nationalism's invented character, Gellner further argues that nationalism is selective in the use it makes of pre-existing cultures, reviving dead languages and traditions, and restoring fictitious, pristine purities. 'The cultural shreds and patches used by nationalism are often arbitrary historical inventions. An old shred and patch would have served as well' (Gellner 1983: 56). Gellner rejects the idea that the nation is an up-dated version of the ethnos, holding it to be scarcely conceivable that nations would have emerged had ethnic miniorganization rigidly remained strong everywhere, and suggests instead that the emergence of nations depends on the abolition of ethnos, with two empirical exceptions to this rule, the Somalis and the Kurds (Gellner 1983: 85–7).

Gellner's approach to nationalism is criticized for being infused with functionalism (the idea that social phenomena can best be explained in terms of the functions they perform in sustaining society) and determinism (the idea that phenomena are governed by causal and universal laws). He is a functionalist insofar as his analysis of nationalism is limited (reduced) to the contribution that nationalism makes to the functioning of industrial society. Nationalism and then nations are established because of the social differentiation attendant upon the occupational mobility of the industrial economy and the consequent need for a new integrating culture: this integrating culture itself then requires the state for protection, and the state needs the nation for

18

denominator seems to be the sense of a number of people living and acting together. The concept of *ethnos* is not equal to kinship (*genos*). The main difference between *ethnos* and *genos* is that the first is more strictly socio-cultural and the second has a socio-biological component, links through common descent (Smith 1986).

legitimacy and thus to brand its flock with a homogenous culture. Gellner is a determinist in so far as he argues that nations and nationalism are an inevitable consequence of unfolding modernity. However, in his attempt to demystify nationalism and to show that nationalism is not only an inevitable but also a rational product of modernity, Gellner does appear to have missed out perhaps the most important of all 20th century facts, World War II and the Holocaust, the direct results of nationalism as expressed through the rise of fascism and its culmination in Nazism. In his concern to explain nationalism as a rational offspring of modernity, Gellner only discusses (apparently) liberal expressions of nationalism, completely ignoring its brown form which unleashed both a global military conflict and a genocide, each unparalleled in human history (Anderson 1994: 204–5).

For a thorough understanding of nationalism and the establishment of nations, we cannot fail to notice the dimension of shared meaning or collective representation-i.e. the notion of identity fulfilled. This is the basic premise in Benedict Anderson's 'Imagined Communities', a corrective to the reductive modernist account. Influenced by post-modernist encounters with issues of identity, Anderson defines the nation as a territorially limited imagined sovereign community (Anderson 1991: 5-7). Nations are *imagined* because the members of even the smallest nation will never know all or most of their fellow-members, meet them, or even hear of them, yet in the minds of each lives the image of a community. The nation's members feel connected to people whose existence they do not know, except in abstract numerical terms ('We are a nation of 67 million people'). Nations are imagined as *territorially limited* because even the largest and most irredentist nation has finite boundaries beyond which lie other nations. Unlike Christianity or Islam, nationalists do not dream of a day when all people in the world join their community. Nations are imagined as a *community* because, regardless of actual inequality, exploitation, and submission, the nation is conceived in terms of comradeship. Finally, the nation is imagined as *sovereign* because the supreme authority is located in the nation itself.

Most social scientists have great difficulty in giving a definition of the nation. This is vividly articulated by Eric Hobsbawn (1990), who challenges us to imagine that an intergalactic historian has landed on our planet after so-called smart nuclear weaponry destroyed human life but left libraries and archives intact. The extraterrestrial finds out that to understand social life over the last two centuries some knowledge of

the term *nation* is necessary. The visitor sees that the idea of the nation and use of the term was everywhere—for example in politics (*nation-state, national elections*, etc.), in culture (*national literature, national identity*, etc.), and in geography (*national rivers, national boundaries*, etc.). Most likely the extraterrestrial would also learn that, as Walter Bagehot put it, people knew what the nation was when you do not ask, but could not very quickly explain or define it (Hobsbawn 1990: 1).

The problem of definition is aggravated by careless use of language. The term *nation* is frequently misused, both in common language and in social sciences (Connor 1994: 92–93). For example, official expressions such as the League of *Nations*, United *Nations* are hopelessly confusing the term *nation* with that of *state*. In scholarly approaches to the nation there has also been a tendency to collapse the difference of meaning between these two (even in the naming of the academic subject, inter*national* relations). Such approaches reflect an idea, traceable to the eighteenth century, that there is no other way to define *nation* other than as a state, an assumption captured in Karl Deutsch's famous definition of a nation as 'a people who have hold of a state' (Keane 1998: 85).

Historically, the word *nation* is derived from the past participle of the Latin verb nasci meaning 'to be born' and seems to imply 'common ancestry' and 'place of origin' (c.f native land, native people, etc.) (Connor 1994: 94). The initial concept was used in a pejorative sense, used in classical Rome to designate foreigners from a particular region whose status, as foreigners, was below that of the citizens (cf. colonial reference to the natives). At the University of Paris during the Mediaeval period, the word nation and became used in a neutral sense to designate communities of students, referring to people united by place of origin. Four nations were differentiated: l'hontable nation des France (students from today's France, Italy, and Spain), la venerable nation de Normandie (Holland and Normandy), la fidele nation de Picardie (the northern French departments on the English Channel, excepting Normandy), and la constante nation de Germanie (England and Germany). The communities of students served as support groups and the word came to refer not only to the idea of communities of origin but also to communities of opinion and purpose. By the late 13th century, the concept of the nation acquired yet another meaning-that of an elite (Greenfield 1992: 3-9).

With the decline of the Carolingian Empire, a new sense of collective identity—national awareness—began to emerge as a strong social force. The nobility and clergy championed this process of nation build-

ing. They used the term *natio* to highlight their sharing of a common language and common historical experiences. The *natio* did not refer to the whole population of a region, but only to those classes that had developed a sense of identity based upon language and history, and had begun to act upon it. The *natio* in this cultural sense was seen as a distinctive product of its own peculiar history. From the fifteenth century onwards, the term *nation* was employed increasingly for political purposes. According to the classic definition of Diderot, a nation described a people who shared common laws and the political institutions of a given territory.

The political conception of a nation defined and included civil society, i.e. those citizens entitled to participate in politics and to share the exercise of sovereignty-and had fundamental implications for the process of state building. Struggles for participation in the state assumed the form of confrontations between the monarch and the privileged classes, whose interests were often represented by a parliament. These classes considered themselves the advocates of 'the nation', in the political sense of the term. In opposition to the monarch, they insisted they were the defenders of 'national liberties' and 'national rights'. During the period of the Enlightenment the struggle for national identity was broadened and deepened to include the unprivileged (or less privileged) classes. Eventually the nation came to include everyone. In the course of the 19th and 20th century, however, the concept altered once again—it acquired a cultural meaning, referring to a unique people. In its history, therefore, the concept of the nation has undergone four transformations, changing from a group of foreigners to a community of opinion, then to an elite, to a sovereign people, and finally to a unique people (Keane 1998).

The modern idea of the nation carries connotations of a community shaped by common descent, culture, language, aspirations, and history. It provides a particular form of collective identity in which people, despite their routine lack of physical contact, consider themselves bound together because they speak the same language; because they inhabit a defined territory, are closely familiar and have an affective relationship with the local ecosystem; because they share customs, including internalized memories of an historical past, itself consequently experienced in the present tense as a pride in the nation's achievements and an obligation to feel ashamed of its failings (Keane 1998: 86). Clearly, the idea of (a unique) people as a nation has multiple dimensions. It is

not simply an ethnic community, or cultural community, or linguistic community, but a complex mix, with the relevant importance of each of these constituent elements liable to change.

The most important figure in the creation of a Turkish nationalism was Ziya Gökalp. Born in 1875/6 in the provincial Ottoman city of Divarbakır (ironically, perhaps, in the light of that city's place in Turkish-Kurdish geography and history), and dying in 1924, shortly after the establishment of Turkey, Gökalp had tended to be a loner in Turkish nationalist circles during his lifetime (Deringil 1998: 65). Nevertheless, his work came to occupy a position of prominence, formative in the development of Kemalism and instrumental to Atatürk's reforms. Gökalp's approach centered upon three processes: Turkification, Islamization and Modernization (Türklesmek, İslamlasmak, Muasırlasmak, the title of his 1918 nationalist manifesto) (Gökalp 2004). The aim of Turkification (Bozarslan rightly emphasizes that the suffix -tion indicates that Gökalp considered it a process rather than a given fact) was the socialization of people into the Turkish culture (Bozarslan 1996: 137), i.e. to speak Turkish and to believe in the ideal of the Turkish nation. Gökalp is said to have been a convinced secularist in the sense that he favored a strict separation of state and religion (Zürcher 2002a), but he was also convinced that Islam constituted the soul of Turkish society, thus distinguishing the Turkish nation from those in the West (similar concerns regarding the relationship of Europe to modernization led him to couple Turkey with Japan as the other developing state forging a new path of progress). Modernization (signifying material westernization, i.e. economic development, technology and science) was supposed to enable the Turkish nation to catch up with Europe and attain the most developed stage of civilization (Bozarslan 1996: 137). Gökalp's synthesis of Turkification, Islamization and Modernization has marked the official state policy, except for a period of radical secularism in the 1920s and 1930s, when he apparently fell out of favor (and his sonin-law, Ali Nüzhet Göksel, even had considerable difficulties getting his work re-published) (Göksel 1955).

For Gökalp the nation was a cultural entity, attached to space (Gökalp 1922). However, a fundamental ambiguity in this cultural definition of the nation—one Gökalp does not explicitly deal with—is that changing one's culture is almost impossible, since it is also a product of history (Zürcher 2000). Following this theme, the Turkish nationalist Nihal Atsız argued that nations are the product of thousands years of history and that no one can adopt another culture within a couple of

vears or even centuries. Atsiz concluded from this that the Kurds had to leave Turkey and ask the United Nations to allocate them a place to live somewhere in Africa (darkly, he advised the Kurds to ask and learn from the Armenians what might happen to them if they did not). Such ideas were no oddity. A Turkish Minister of Foreign Affairs, Tevfik Rüstü, had argued in 1927 in the presence of the British ambassador to Turkey, Sir George R. Clerk, that 'the Kurds (...) are inevitably doomed.' 'Their cultural level is so low', he continued, 'their mentality so backward (...), they will die out, economically unfitted for the struggle for life in competition with the more advanced and cultured Turks. who will be settled in Kurdish districts' (Simsir 1975: 98). Thoughts like these were not reserved for the Kurds alone. Atsız also proposed to deport Gypsies to India, and, if this was not feasible, to settle them in the eastern province of Hakkari (implying, it appears, that Hakkari was a kind of 'second class' Turkey). Atsız also considered Circassians, Albanians, and the Laz to be 'foreigners'.

At the heart of these extremist ideas was (and is) the belief that culture is a something 'biological' (the primordialist, natural view), and that citizen rights should be given to 'real' Turks only, a conviction which has been a strong current in Turkish nationalism (Bakırezer 2004). In this context, Martin van Bruinessen also refers to the opposition to a civil definition of Turkishness in a 1981 draft of Turkey's new, revised constitution.¹² General İhsan Göksel, member of both the National Security Council (MGK-Milli Güvenlik Konseyi-at the time the defacto highest state institution in Turkey), and also of the committee set up to advise on a new constitution (Anayasa Komisyonu), stated that: 'By accepting a person as a citizen we cannot change the blood in his veins and replace it with Turkish blood, we cannot tale the values in his heart and mind and instead rebuild him physically and spiritually with Turkish culture, Turkish virtues, the rich history of Turks and, if you wish, the racial superiority of the Turkish race' (Bruinessen 1997: 3). However, the dominant view was that assimilation was possible and desirable.

¹² Reported in the monthly review of the Prime Minister's Office Press and Information Directorate (Office of the Prime Minister 2006).

The Area under Study

Founded in 1923 from the (primarily) Anatolian remnants of the Ottoman Empire, Turkey lies on the southern shores of the Black Sea, between Bulgaria and Georgia, and on the eastern and northeastern shores of the Aegean and Mediterranean Seas, between Greece and Syria. In geographical terms, Anatolia is a high plateau with several mountain ranges. Ruled by the state of Turkey, the territorial object of this study is also referred to as (part of) Kurdistan, a strategically located region in the Middle East comprising parts of Turkey, Iraq, Iran and Syria. Specifically, we focus here on Diyarbakır, the province in which the field research was carried out.

The province of Divarbakır today covers a area of 15,355 square kilometers (in the Ottoman Empire the province of that same name was much larger, including also large parts of the contemporary provinces Mardin and Batman). Agriculture provides the main economy, with dry farming and fallow, the people mainly dependent on crop production and stockbreeding, along with petty commodity trade. Divarbakır is located in a transition zone connecting the mountainous northern areas to the plains of Mesopotamia. It is presently the centre of the highway network connecting other important settlements in the region, such as Adiyaman, Antep, Batman, Elazig, Mardin, Urfa and Van. The railway reached the city of Divarbakır in 1935 ('Divarbakır' names both the province and its provincial capital), and was later extended outside the province to Kurtalan. Divarbakır has air connections to İstanbul and Ankara. The population of the province is approximately 1.3 million, living in the city of Diyarbakır, 13 towns (which also give their names to the districts of which they are the administrative centers: Bismil, Cermik, Çınar, Çüngüş, Dicle, Eğil, Ergani, Hani, Hazro, Kocaköy, Kulp, Lice and Silvan), along with a further 741 villages and 1,254 hamlets. This amount to 14 urban and 1995 rural settlements, indicating a rural and highly dispersed and fragmented settlement structure.

Diyarbakır has been territorially mapped in different ways in various political discourses. It was not considered by the Ottomans to have any particular cultural identity, but a multiple one. Turkish nationalists, gaining power at the turn of the 20th century, conceived of the area as a part of a greater Turkish nation. Kurdish nationalists, however, mapped Diyarbakır as a part of a greater Kurdish nation, and rebelled against the spatial practice of establishing a Turkish cultural identity on the land where they lived. In 1925, Diyarbakır province

was the site of what was later named the Sheikh Said Rebellion (for a detailed study of the rebellion, see Olson 1989). In an attempt to sidestep these conflicting ways of representing the space (by Turkish and Kurdish nationalists), the rebellion was depicted as a religious and tribal reaction to the modernity of the republic. Likewise, the Kurdistan Workers Party, PKK (*Partiya Karkerên Kurdistan*), which had held its founding 'congress' (a meeting of 25 people) in a remote village in a district north of Diyarbakır city in 1978, is also often depicted in Turkish historiography as a product of the backward social relations allegedly prevalent in the southeast of Turkey.

In the imagination of many Kurds, the Sheikh Said Rebellion and PKK uprisings are part of their political and national struggle. The quantification of the war waged by the PKK as the 29th rebellion (Kahraman 2003: 19) is an attempt to give continuity to this struggle (and an impression of a process of continuous uprising, although actually four major uprisings have taken place, at Dersim and Ağri, in addition to Sheikh Said and the recent PKK-led uprising). It is not clear that this perspective holds only for the Kurdish side. The fact that the PKK leader, Abdullah Öcalan, captured in Kenya on February 15th (1999), was sentenced to death by a Turkish court on June 29th, the very same date as the execution of Sheikh Said 74 years earlier, contributes to the idea that the uprisings all mark crisis points in a single struggle for territory between the forces of competing (Kurdish and Turkish) nationalism.

Tribes

Notwithstanding the struggle on behalf of the Kurdish nation, tribal affiliation continues to exert a strong social force. It proved to be an important point of reference in two of the four villages studied here, and for that reason a few words should be said about the tribe as an institution. The Kurdish tribe is a socio-political, territorial and economic unit based on descent and kinship, real or imagined (Bruinessen 1978: 40). Most Kurdish tribes have been sedentary for a long time, with villages bearing their names. Although not all Kurds are tribal, and in some areas non-tribal Kurds form the majority of the population, the tribe has a key role in Kurdish political, social, and economic life. In Diyarbakır province, the local Kurdish population uses the terms *esîret, qebîle, malbat* and *mal* to refer to a tribe and its subdivisions. In this subdivision of descending order, the *mal* is a patrilineage, a consanguineous

male kin group each of whom is related to a common ancestor. The mal is the most important social unit, which may be composed of a nuclear family (husband, wife(s), and children), but may also contain several generations. The *malbat* also refers to a patrilineage, but in a broader sense, comprising several mal. The difference between mal and malbat is that the mal forms a direct line of descent from a close ancestor (mostly a grandfather), while the *malbat* forms a direct line of descent from a more distant ancestor. The *gebîle* also refers to a patrilineage, but wider again, comprising several *malbat*. It ought to be emphasized that not everyone differentiates between malbat and gebîle. The esîret comprises various gebîle, and, in contrast to the gebîle, in which common ancestry can be traced, common ancestry in the esîret is difficult to trace, or imagined. Mark Sykes (1915: 575), who tried to trace the common ancestry of the Milan tribe, relates how he sometimes became desperate as Milan Kurds would suddenly grow vague or change the subject while telling fragments of their history and ancestry.

Legend has it that the Kurds were divided into two branches, the *Milan* and the *Zilan*. The Milan live pre-dominantly in the southwest of Turkish Kurdistan (although there are also Milan living on both sides of today's border between Turkey and Iran), while the Zilan live pre-dominantly in the northeast (although there are Zilan in Batman too, a province in the north-west). It is said that the Milan came from Arabia and the Zilan from 'the East'. A variant on this legend says that the Kurds were divided into three branches, the third being the Baba Kurdi, whose patron saint is Khalid-ibn-Walid, whom they hold in great reverence, saying that he converted them from Paganism to Islam (Sykes 1915: 555). Little is known about the Baba Kurdi, and it is hard to find references to them in the literature. It is suggested that they speak the Sorani dialect or are from Persian origin, but the tribes which are referred to as Baba Kurdi (Ertuşi, Pinyani, Zibar and Barzan) actually speak the Kurmanci dialect of Milan and Zilan Kurds.

Two of the four villages where the research reported here was carried out were inhabited by tribes that are part of the Milan, one by Xedrîkan (*Xedrîk*) and the other by Metîn (*Metînan*). Because the Milan are rather heterogeneous (with component parts from different religious and ethnic backgrounds), they are referred to as confederacy of tribes (Kiran 2003; Sykes 1915). According to legend, the Milan was once a powerful tribe, but scattered by God, who was displeased with them. Some of their component parts vanished, others remained. Ziya Gökalp counted nineteen Milam *qebîle* or *esîret*, Mark Sykes more than

80, including the Berazieh (*Berazî*), which his information held to be a confederation composed of twelve tribes (Sykes 1915). Oral tradition narrates that after their dispersal the Milan were re-established by seven tribes (the Cebikan, Cimikan, Hacikan, Kiran, Kumnaksan, Sinkan, and Xedrikan). Under the leadership of İbrahim Paşa (today also referred to by Kurds as Milli İbrahim, see for example Kiran 2003) the Milan gained considerable power at the end of the 19th century, but after his death in 1909 the confederation fell apart.

The dissolving of the Milan is not to be interpreted as evidence for a gradual dissolving or extinction of tribes in general. Kurdish tribes have shown great resilience. (for a lengthy discussion of this subject see Bruinessen 2003). State policies towards tribes have not been particularly consistent. Turkey has been involved in the deportation and dispersal of tribes and their leaders in order to destroy this social formation, but, conversely, the politics of domination also strengthened the tribe as an institution. First, Turkish political parties used tribal leaders as 'bulk vote generators' (Barkey and Fuller 1998: 77). Participation in the political system (a district system, which allocates to each province a number of seats for the election of parliamentarians) gave tribal leaders access to national power and thus to resources to strengthen their tribal structures (Bozarslan 1996: 141-142). When their party was in power, tribal leaders had the opportunity to reward loyal supporters in the form of infrastructural investments and government contracts (Bruinessen 2003). Deputies also spent part of their time (or their assistants' time) on individual matters, such as support in the transfer (of civil servants, teachers, and others in government service) to a new post or a similar post in another location (e.g. town instead of village), which could be a rather bureaucratic and lengthy procedure without such help. Second, in addition to its use of tribal leaders, the State also mobilized tribes and organized them as paramilitary militia to fight guerrilla movements. This gave the tribes that participated, and their leaders, access to weapons, and the right to use them, as the state shared (at least part of) its monopoly on violence with these tribes.

Villages, Lineages and Households

This study focuses on villages for its case studies, a methodological choice. 'The village' is the traditionally privileged object of study in the field of anthropology, whereas in conventional rural sociology and rural economy it is households and farms that take primacy. The decision

to take villages as units of study here was not inspired by disciplinary considerations, but determined by the fact that settlement policies were executed at the level of rural settlements. Although the village is the unit of case study, however, the main social unit in the rural settlements is not the village as a whole, but the *mal*.

As mentioned, the *mal* is a patrilineage.¹³ It is a patriarchal and hierarchical structure organized around a male head, under whose name the mal is known. Mala Nevo, for example, is the patrilineage headed by a man called Nevo. Even after Nevo's death, his descendants may continue to be referred to by this name if Nevo was respected and his family stays together. The male members of the family make up the core of the mal and remain lifetime members of their natal mal if they do not form a mal of their own. Women usually do not form their own mal. They are part of the mal of their father (or an older brother) until marriage, after which they become part of the (typically newly formed) mal of their husband. In this system of male differentiated *mals*, an exchange of women in marriage creates articulation and interconnection. To articulate *mal* and establish interconnections two mals can decide to perform berdêlî, a form of (double) marriage exchange in which a man from one of the *mals* marries a woman from the other, and the woman's brother marries the man's sister (so one couple will be in one mal and the other couple in the other mal). A mal can develop an extended settlement pattern, in this research implying the development of a pattern of settlement divided over both rural and urban settlement units. It appeared that a *mal* may form one household in the village, while splitting and spreading over several households in the town or city.

The *mal* is the smallest social unit in villages, and may take the form of a household. It is a dynamic unit and changes in size and composition with the life-cycle of the family, a principle also described by Chayanov (Chayanov 1966). A *mal* may run through three different phases: first the nuclear family (husband and wife) without children, then the nuclear family with children, and then the extended family (nuclear family with children, along with parents, brothers and sisters of the husband). The fact that a *mal* is an economic unit implies that it has shared resources, but it does not necessary share all resources. Male members of a *mal*

 $^{^{13}}$ The word *mal* is also used as a synonym for tribe, so *Mala Milan* is the Milan tribe.

may decide to cultivate the land they are entitled to together and share the revenues, while income generated from other work (wage labor in the city or income from entrepreneurial activities) is not shared.

The possibility and probability of forming a *mal* is dependent on a man's ability to mobilize, maintain, and hold resources, both financial and social. Where the *mal* owns land, the mobilization of resources is partly dependent on the hold over the land of the male head of a new *mal* which is separating from an existing *mal*, i.e. on the relative power of the man leaving his family (natal) home and establishing his own (marital home). This phase of separation and formation may be accompanied with bitter and even violent conflict. In one of the study villages, the head of an existing *mal* clashed with his eldest son, who claimed more and better land from his father on which to expand and maintain his *mal*. The conflict escalated when the son started to threaten his father and damaged his possessions (he set fire to a tractor) in order to strengthen his claim, and only came to an end with the sudden and violent death of the son.

A Note on Names

A pressing question during the preparation of this work concerned nomenclature: what should I call the broad region under study and in which the case-study villages lay? Naming is not a neutral activity but loaded with meaning, an important part of the processes comprising the political appropriation of spaces. I preferred to avoid the term *Kurdish area(s)* as it immediately attaches a specific social identity to a particular geographic region or territory. Given that identities are not exclusively and neatly arranged in space, the specification of areas as, for example, Turkish, Kurdish, Armenian, Circassian or Laz therefore constitutes nationalist appropriation, implies patterns of domination and subjugation, and is potentially dangerous (inviting, as it could, the ethnic cleansing of those who do not fit or comply with the cultural identity attached to a particular region). Therefore, the term *Kurdish area(s)* was not an option.

The areas inhabited by Kurds have also been referred to as *the East* (until the 1980s) or *the Southeast* (since the 1980s). Both these terms comprise an area which covers two administrative regions, one of which is called the East Anatolia Region and the other the Southeast Anatolia Region, referred to as *the East* and *Southeast* for short. So the terms *the East* and *the Southeast* refer to both human geography and administrative

division, which of course are rather different. Furthermore, the area is only in the east or southeast from a Turkish perspective: from a Kurdish perspective the area is in the north/northwest, located in their political imagination in the north/northwest of Kurdistan, and Kurdish nationalists are inclined to call the region North-West Kurdistan. As a euphemism for Kurdistan, local Kurds also use the term the region (bölge) or our region (bizim, bölgemiz), the latter distinguished from their region (onların, bölgeleri), which is of course Turkey (minus our region/bölgemiz). For someone doing comparative research in different parts of Kurdistan (in Turkey, Iraq, Iran, and Syria) the use of North, East, South, and West Kurdistan might be convenient. But in this research we deal with settlement issues and the dynamics of people and territory in the context of the making of a Turkish nation-state. Therefore I decided to use as terms the Southeast and the Kurdistan region in Turkey.14 (In order to prevent confusion, the formal names will be used, Southeast Anatolia Region and East Anatolia *Region*, when referring to the administrative entities.)

The issue of naming also reared its head in another way during my research: in regard to the naming of settlements. Like most settlements in the Southeast, the four settlements I concentrated on for case studies had two names, which were referred to in daily speech as the 'old' name and the 'new' name. The use of quotation marks here indicates that the adjectives old and new do not refer to a time difference (only)—the adjective old is a euphemistic reference to Kurdish, Armenian and other non-Turkish place names, reflecting the (former) multiple spatial practices. The adjective new refers to the Turkish name, or renaming.

(Re)naming places is part of a process of drawing boundaries and attaching social meaning and identity, and serves as a repository of values. It is intimately involved in the conversion of *places* to *territories*. The users of name variants such as Yerushalayim (Hebrew) and al-Quds (Arab), or St. Petersburg (Monarchist) and Leningrad (Marxist), or Tunceli (Turkish) and Dersim (Kurdish) are locating these cities in different territorial maps and political agendas. When place name variants express different meanings and invoke conflicting political imaginations,

¹⁴ Of course, both names will sit uneasily with one of the parties to the Turkish-Kurdish conflict, *the Southeast* for the reasons referred to (it assumes the Turkish perspective), and *the Kurdistan region in Turkey* because any reference to Kurdistan by name is anathematic to Turkish nationalism and the Turkish state (e.g. in the recent decensorship of the 1982 Cannes *Palm d'Or* prize-winning film *Yol*, still the shot of a sign announcing the border of Kurdistan had to be edited out before general distribution was permitted).

they may evoke powerful emotions.¹⁵ It has been argued that sweeping changes in place names is inextricably linked to the ideological upheavals of nation-building and state formation. Such toponymic strategies aim to construct a new relationship between culture and space, and either subordinate or annihilate the other from topographic representations (Cohen and Kliot 1992; Öktem 2005). In Turkey, the state has systematically tried to efface 'old' Kurdish, Armenian, Greek and other village names, and to inscribe Turkish a meaning, on the surface at least, by replacing the 'old' names with the 'new' Turkish ones.

Announcements to change 'foreign' village names had already been made prior to the establishment of the republic, in 1915, under the nationalist government of the ('Young Turk') Committee of Union and Progress-a plan that failed to materialize with collapse of the government in 1918, when Mehmed Vahdettin ascended to the sultanate (as Mehmed VI). Again, in the first three decades of the Republic the change of village names was on the agenda, as part of a general policy to erase non-Turkish identities. Ironically, waves of place name changing were initiated or occurred under the so-called liberal governments, notably the period of the Democrat Party of Menderes in the 1950s and the Motherland Party of Özal in the 1980s, each voted into power following repressive cultural politics (the latter after a period of military dictatorship). It was in 1956, during the fourth of Menderes' five terms of office spanning the decade 1950-60, that the 'The Special Commission for the Change of Names' (Ad Değiştirme Intisas Komisyonu) was established under the auspices of the Ministry of the Interior. The Commission brought together representatives of the General Command of the Armed Forces, the Defense Ministry, the

¹⁵ In Turkey, a court case arose over the naming of streets in the city of Batman. The municipality, headed by HADEP, had selected street names as Mahatma Gandhi (anti-colonial and non-violent activist, resisting British dominance over India), Ömer Muhtar (leader of the anti-colonial movement in Libya, resisting French dominance), Halabja (a Kurdish town in Iraq, subject in 1988 to a poison gas attack by state forces under Saddam Hussein), Yılmaz Güney (director of the film *fol*, a socialist and a Kurd), Mehmet Sincar (Kurdish member of parliament, killed by unknown assailants in Batman in 1993), Ahmed Arif (Kurd and poet), Zilan (the name of a tribe in the area, but also the code name of a PKK militant who committed a suicidal action killing several members of the Turkish armed forces in Tunceli/Dersim on the 30th of June, 1996), Elmedina (the Kurdish name of a village flooded in 1927), and Laleş (a village in Northern Iraq, site of the holiest center of the Yezidi religion). The names allegedly encouraged rebellion against the state (e.g. Mahatma Gandhi and Halabja) and separatism (e.g. Yılmaz Güney), or belong to a 'foreign' (i.e. Kurdish) language (e.g. Laleş).

Education Ministry, the Faculty of Letters, History and Geography of the University of Ankara and the Turkish Language Foundation. The Commission embarked on the task of the 'Turkification' of place names, and in 1968 approximately 30 percent of the names of the 45,000 villages that had been counted in Turkey were changed. In 1973 the Commission commenced work on smaller scale maps, changing the names of about 2,000 villages and 12,884 hamlets (out of the 39,000 hamlets listed in their topographical records). Most of the name changes occurred in the East and Southeast (in Mardin, 91 percent of the place names were changed), but significant changes also took place in some provinces in the Black Sea Coastal Region (in Trabzon, 72 percent of the place names were changed). The process of village renaming was put on the agenda again by the military junta after the 1980 coup and more changes enacted by the reconvened Commission in 1984, following the election victory of Özal's Motherland Party, even though up to 90 percent of place names in some of the southeastern provinces had already been changed (for an extensive discussion, see Öktem 2003; 2005: 185–221).

In some cases, the 'new' names expressed a sense of religious, political, or ethnic identity. The name İslamköy (Diyarbakır-Kulp) evokes a religious identity and was attached to a settlement in an area formerly inhabited by Armenians; the name of the model village Cumhur*rivet* (administratively dependent on the central district of Divarbakır) expresses republicanism; and Türkmen (Divarbakır-Çüngüş) arouses the idea of an ethnic identity. However, such names seem to be exceptions. In most of the cases, the names do not have any pronounced religious, political, or ethnic significance, but refer to a general category from nature. In the Cinar district in Divarbakir the villages were given 'new' names such as Gümüştaş (Silver Stone), Ağaçsever (Tree Lover), Akçomak (White Cudgel), Ovabağ (Plains Orchard). These were not translations from the 'old' names. The Kurdish village Kustivan (Killed People) was renamed Soğansuyu (Onion Water); Kanipanık (Flat Spring) was renamed Yarımkaş (Half Eyebrow); and Bımbareki (Holy) was renamed Halkapinar (People's Spring).

In official publications and maps (the state's representation of space) the 'old' names have been expunged and only the 'new' names are shown, but in daily life (the mental mapping or representations of space) the name changes did not have much impact. The authorities even put up signs with the new village names at the entrance to each village, to remind the inhabitants and visitors of the 'new' name, but

locals continued to call their villages and the surrounding villages by the 'old' names. Most of these signs have rusted away over time now. During my research, I had no difficulty in finding villages if I happened to know the 'old' names, yet I often lost my way when traveling to a village which I only knew by its 'new' name (which I had read about in official documents). This was not because of a lack of map readings skills or knowledge of the area where I was traveling. True, available maps were not always very detailed and tended to show only the larger villages, not the many small villages and hamlets, but on several occasions I had company of someone familiar with the area and we still had great trouble reaching our destination. The local people we met on the way could not help us if all we knew was the 'new' names—except for their own village and maybe a neighboring village, villagers simply do not know the 'new' names. Indeed, government institutions with local functions to execute, such as the Office of the Kaymakam (administrator of a district), do have access to village/hamlet information files which include both the 'new' and the 'old' names

A Note on Numbers

Statements about numbers have to be considered with care for a number of reasons. Sometimes numbers are downplayed, while on others they may be inflated. Displacement and return figures are discussed in the coming chapters. Another case in point is the ownership of land. On several occasions landowners confided in me that they never gave a correct statement to government officials about the quantity of land they owned, and neither do I know if they ever gave a correct statement to me. The owners let me know that they were aware of the real reasons for official enquiries, and their possible effects (e.g. taxes and possible expropriation). There are, of course, other ways to seek to acquire such information, most obviously by consulting the Land Register. However, not all land is registered to the legally entitled person and in some cases land is not registered at all. Additionally, in spite of legal regulations stipulating that men and women are equally entitled to inherit land, in reality women do so only in rare cases (many women sign documents under pressure in which they relinquish their rights, and even if land is registered in a woman's name, this is generally just a formality). The Ministry of Agriculture has operated its own database on land ownership since 2001, when, as part of an agricultural support policy, it began providing a per *dönüm* subsidy to farmers. Yet evidence suggests that these numbers are often, if not routinely, inflated, so as to obtain greater subsidies. $^{\rm 16}$

It proved to be informative to ask the obvious, which turned out to be less obvious than it seemed. On one occasion I talked to a landowner in Divarbakir province about the population of the place in which he lived, a small, rural settlement. We were standing on the roof of his house, with a view of the hamlet and beyond, when I asked him how many houses or households the hamlet comprised. The landowner's reply-three houses-astonished me, as it was perfectly evident that there were more than three houses in the hamlet. From where I stood I could see at least six houses, and from the satellite dishes on the roofs it was clear all were inhabited too. As we entered into the subject further, I discovered that the landowner had only counted the houses inhabited by people with land entitlements. For the landowner, only those who owned land were looked upon as villagers. The houses inhabited by farm laborers and their families were not counted, even though some of them had lived in the hamlet for years and their children born in the village: because farm laborers reside in the hamlet as workers attached to a landowner and live in shelters provided by the landowner, landowners do not consider the laborers to be 'inhabitants'.¹⁷

Leaving the issue of numbers in relation to land ownership, figures provided by government sources must be assessed critically too. For example, and critically for our subject, official statistics suggest that villagers have headed back to their homes in large numbers. These figures are of doubtful provenance, however: they tend to be inconsistent and almost never list the actual rural settlements to which villagers supposedly returned (an issue discussed in Chapter 6). Furthermore, it is common knowledge that the official population figures for most cities, towns, and villages are too high—I even had this confirmed by an employee of the State Institute of Statistics, *DIE (Devlet İstatistik Enstitüsü)*. This

¹⁶ A director of agricultural affairs (*tarum müdürü*) in one small town narrated the story of how he had once received the local head of the village guard militia in his office. The man wanted the agricultural director to record his entitlement to subsidy at 500 *dönüm*, which would translate to a subsidy of about 5,000 euro, although his land registration certificate showed only 50 dönüm. To give weight to his claim, the local militia leader arrived with the support of the town's army captain (*yüzbaşı*).

¹⁷ To illustrate the status of such workers, not only do farm laborers have to vacate their shelters if the labor contract is ended, but if they die it is not unusual for the wife and children to be forced to leave the village (generally to move to male relatives, probably the widow's father or a brother).

may be due to exaggeration by municipalities or *muhtars*, attempting to get more resources from the central government (such resources being partly determined by population counts). Also, individuals return to the smaller settlements of their families from the larger settlements where they live and work during census taking, as a civic duty to their homelands for the same purposes of enabling a greater claim for state resources (*muhtars* will, for example, network and even organize buses for people to travel in, 'back' from the big cities to 'their' towns and villages in order to facilitate this).¹⁸

The temporary migration back to homelands at census times obviously skews official figures in 'favor' of towns and villages (and is one reason why the real population of İstanbul is typically estimated to be as much as 30–35% higher than the official figure). Another, contrary, factor regarding population figures is the seasonal difference there may be in the number of people resident in a small rural settlement. It is common practice for people throughout Anatolia to visit or return to villages and hamlets during the summer months, especially if these are not particularly hospitable places in the winter due to infrastructure shortcomings or elevation/cold weather, etc. This phenomenon tends to skew official figures 'against' villages, by ignoring the vast increases on permanent populations in the summer.

Another numerical problem pertinent to the subject of this work is the difficulty of attaining a total figure for rural settlements in Turkey as a whole, including the Southeast. There are village statistics, but numbers mentioned in different sources vary widely and there appears to be a lack of clarity when distinguishing between villages and hamlets.¹⁹ (Upon inquiry, the State Institute of Statistics responded that it

¹⁸ Regarding the sense of 'civic duty', the traditional ties to homelands remain strong even for city dwellers, whose metropolitan urbanization more often than not has a history of less than two generations (i.e. either they or their parents moved from villages and towns to the city—when asked where they are from, such people will usually give the name of their homeland province or town, even though they might never have actually lived there). In the context of nationalist struggle and national identity, this cultural phenomenon of 'expatriate' attachment to the homeland obviously takes on an extra dimension for Kurds in Turkey (especially for those living in cities outside of the Kurdistan region), and a further dimension still if the settlements of their homelands no longer exist. Certainly, this must contribute to a sense of alienation, and foster the conditions for some young Kurds to become politically radicalized.

¹⁹ In a 1983 report by the State Planning Organization, *DPT* (*Devlet Planlama Teşkilatı*), the number of villages is put at 36,155 and the number of both villages and hamlets at 93,553 (Güzelsu 1983a). However, in a 1984 *DPT* report, the number of villages is said to be 36,155 and the number of villages and hamlets 88,553 (Dülger 1984). Again

does not count hamlets, and I was referred to the General Directorate of Village Services, *KHGM (Köy Hizmetleri Genel Müdürlüğü)*, but without success.) It is also difficult to compare numbers used in secondary sources. For example, Gerard Chaliand (Chaliand 1993) states that the names of 12,861 of the 34,957 villages had been changed by 1980, and that some 80 percent of these changes had occurred in southeast Turkey. This implies a change of name for more than 10,000 villages in southeast Turkey, but according to Doğanay (Doğanay 1993) there were only 9,014 villages in the entire area in 1984. Controversies about numbers most likely results from different systems of counting, and pose serious problems in using and comparing statistics, from different sources of course, but even, in the case of the State Planning Organization, from within a single source.

A Note on Data Collection

The State carries out research but tends not like to be an object of research itself. This is definitely true in the case of the Republic of Turkey, and posed serious constraints on the collection of data. Information on resettlement projects was particularly difficult to obtain. Both the Southeast Anatolia Project, and the General Directorate for Village Services, institutions involved in settlement and resettlement projects, did not provide easy access, if any at all, to information on studies conducted or projects implemented. Not only were official reports difficult to obtain, but also the collection of field data was hindered by limited access to villages. The following anecdote illustrates the types of problems encountered in this respect.

On April 19, 2003, I set out on a journey to İslamköy but was stopped at a military checkpoint and, after the soldiers on duty had consulted their commanding officer by telephone, sent back to Diyarbakır. The soldiers told me I was not allowed to go to the Diyarbakır districts of Lice, Hani and Kulp—İslamköy is located in the latter district—and stressed that I had to ask permission from the Governor. On my return I twice submitted a formal request at the Governor's office for permission

another *DPT* report fixes the number of villages at 35,023 and villages and hamlets on 79,342 (Doğanay 1993). In the year 2000, a *DPT* commission counted 73,000 rural settlements, including 35,427 villages (DPT 2000).

to visit İslamköy, but my requests were turned down on the grounds that Islamköy and the districts I had to travel through-notably Lice and Kulp—were restricted areas and therefore forbidden to foreigners. The Governor's assistant advised me to pay a virtual visit to İslamköy through the websites of the Governor and the Southeast Anatolia Project. This was, in fact, the second time that I had been advised to gather my data through the Internet. Some months before, the World Bank had also referred me to its website for information on settlement projects in Turkey that it was considering investing in. Perhaps the virtual world is better ordered to meet the foreign visitor's gaze than reality. On the Governor's and GAP websites, the İslamköv project was presented as a successful example of resettlement and rural development, which intrigued me even more. Hoping for the best, I made further attempts in 2003 and 2004 to see for myself, but was turned back at the same checkpoint on both occasions. Eventually, just days before the end of my last fieldwork period in June 2004, I did manage to visit the village and meet the villagers in their own setting rather than in a coffeehouse in Divarbakır city.

Foreign researchers have been hampered by the inaccessibility of the region and its villages for a long time. Martial Law and State of Emergency regulations have ruled the Diyarbakır area almost continuously since 1928. It was declared a military zone forbidden to foreigners until 1965, and has been administered since 1978 under a Rule of Exception. In addition to that, the area was ravaged by a war between Turkish armed forces and the Kurdish guerrilla, the *PKK*, through the 1980s and 1990s, during which thousands of villages were razed down to the ground and large parts of the countryside turned into military zones and no-go areas. Since the State of Emergency was lifted in November 2002, field access has continued to remain very limited to foreigner investigators, to wit, my anecdote above.

Just as problematically, decades of war have produced a lack of trust among and between people, sometimes even between families and neighbors, so how much more suspicion will settle upon a stranger seeking to probe sensitive issues as village evacuation and return. This was compounded for me in that my language of inquiry was Turkish, as I did not master the Kurdish language. Enquiries in Turkish would occasionally raise doubts as to who I was. On some occasions I was held to be a *subay* (an officer in the army). Although this mistrust could in most cases be overcome by getting acquainted, fear of the authorities did

not always abate. Some people especially who had recently returned to their villages were afraid to talk, concerned in case this might upset the delicate balance between themselves and the authorities, and preferred to avoid contact with me altogether—which, obviously, I respected.

The empirical data in this study suffers from the limitations here described. Conversely, however, these restrictions and limitations also constitute evidence. The absence of information or refusal to speak also conveys meanings of a kind which one should endeavor to interpret.

Structure

This study covers three basic issues. The first is the rationale of resettlement policies of Turkish State institutions in the context of the war during the 1990s, when the predominantly Kurdish east and southeastern (Kurdistan) part of Turkey was the scene of an extended and organized violent conflict between Turkish armed forces and the PKK. State forces evacuated and destroyed rural settlements on a large scale, resulting in the resettlement of a major part of the rural population in urban areas, and leading to the development of several plans for a re-design of settlement structures in the countryside. This work discusses how these resettlement policies were supposed to re-organize social life and with what aims; it also reveals contradictions between different settlement practices and how these contradictions are related to different representations of space.²⁰ The second area of interest is the relationship of resettlement policies from the 1990s with settlement policies and plans from earlier times, policies and plans going back to the 1960s and 1970s, and even the 1930s. This gives a historical perspective to the analysis of resettlement. The third issue taken up is the relationship between particular ideas about what modernization stands for, rural modernization in particular, and its implications for (re)settlement policies and identity politics. Analytically, resettlement practices are related to processes of nation- and state-building.

38

²⁰ It is acknowledged that the PKK was also responsible for some evacuation of rural settlements in the period 1985–1990, but only, in the main, those which had been recruited in the paramilitary system; i.e. PKK guerilla fighters attacked and forced the evacuation of some rural settlements whose inhabitants had joined the Village Guard system and become militiamen for the state (Yıldız & Hughes 2003: 18). The evacuations of rural settlements by the PKK are beyond the scope of this study (although it is touched upon in Chapter 4).

The body of the book is composed of five chapters. To some extent these chapters are arranged counter-chronologically. Chapters 2 and 3 discuss the institutional rationale of resettlement practices in Turkey and their execution (or non-execution) during and since the 1990s. Chapters 4 and 5 move from an analysis of the inherited spatial/settlement patterns and current administrative set-up to a genealogy of concepts used in resettlement policies, a genealogy that follows the break up of the Ottoman Empire and establishment and entrenchment years of the Republic through to the 1960s and 1970s, during which the foundation concepts of contemporary polices were laid.²¹ Chapters 4 and 5 thus add a historical dimension to the social analysis of resettlement; they also link resettlement to the more inclusive concept of settlement. Chapter 6 returns to the end of the 20th and first years of the 21st centuries, with information and analysis from case studies, and discussion of developments 'on the ground'. The counter-chronological format is prompted by the immediate concern of this study: an understanding and social history of the resettlement concepts and practices of state institutions in Turkev in the context of the war with the PKK. The historical perspective afforded by the genealogical approach of Chapters 4 and 5, reveals two different kinds of modes of thinking on the spatial dimension of modernization-with, in addition to the industrial city, a new kind of settlement unit in the countryside, at the same time both urban and rural, a spatial conception that had a profound impact on settlement policies in Turkey.

The analysis of resettlement will start with a discussion of the background of resettlement in southeast Turkey in the 1990s, which is a PKK led insurgency and State-led counter-insurgency. Chapter 2 considers the PKK guerrilla strategy in relation to the concepts of spatial and social environment. It is argued that the PKK initially exchanged a student-urban environment for a popular-urban environment in the Southeast. After the coup of 1980 and the decision to organize a

²¹ It is difficult to use the concept of genealogy without referring to Foucault, who introduced the idea of a 'genealogy of knowledge'. Foucault's genealogy of knowledge consists of two bodies of knowledge: first, dissenting opinions and theories that did not become the established or widely recognized, and second, local beliefs and understandings. Foucault says: 'Let us give the term "genealogy" to the union of erudite knowledge and local memories which allows us to establish a historical knowledge of struggles and to make use of this knowledge tactically today' (Shawver 1999). In this study, although *genealogy* refers simply to ancestry, it does also reveal a struggle between different state and elite groups about how to develop territory and organize a nation's space.

guerrilla war, the PKK then chose a villagers-rural environment for the purpose of building up forces under the protection of a guerrilla army. The chapter will explain how the army strategy of resettlement was designed to contribute to environment contraction and deprivation by depopulating those rural areas where the PKK had established itself. The main proposition of this chapter is that the resettlement of villagers was not collateral damage, but one of the main constituents of the military's counter-insurgency program.

The issue of return entered the political agenda almost simultaneously with the evacuation of villages. Although Turkish politicians were inclined to consider return conditional on approval by the military, the implicit assumption was that the evacuation of the countryside was an anomaly, and return inescapable. In Chapter 3, the most important plans of civil authorities for the development of a framework in which return was supposed to occur are discussed, namely the village-town and center-village approaches. Consideration of these plans reveals differences in institutional thinking between political and military authorities. The main proposition of this chapter is that the return-to-village plans are in sharp contradiction to the objectives of the spatial policy of the military and the governors, and institutional disagreement between various state-institutions are the most important barrier against the implementation of any real plans at all in the region, including those of return, leading partly to a generalized ossification and territorial definition by proxy, a victory for the military strategy of indefinite duration as a *fait accompli*, but partly also in spontaneous and novel patterns of (re)settlement.

The origins of the spatial concepts used for resettlement and settlement practices (center-village, village-town, and village abolition) are discussed in Chapter 4. The genealogy of concepts reveals a quest towards a new type of settlement in the countryside, allegedly responding to the demands of modernity, i.e. by allowing both vertical integration, a means for down-scaling civil administration and cultural identity, and also economic integration, through a refined division of labor. The quest for a new settlement type (by means of the abolition of small rural settlements and their clustering in village-towns or center-villages) is discussed against the background of (what the state and nation-builders considered to be) two major problems: the irregular distribution and large number of small settlement units in the countryside, and the need to downscale administration. Concepts such as the center-village

and village-town were intended as tools for the reorganization of rural space, integrating the small rural settlements into the national administration, economy and culture. A central proposition of this chapter is that settlement policies are influenced by two rather different, but not incompatible, forces: the desire to expand administration to rural areas and an alternative view of urbanization (allegedly producing Turkishness), which detaches urbanization from the prevailing village-to-city migration patterns and instead aims at the urbanization of the countryside. This was the logic in the planning of the new village-town and center-village settlement types.

In Chapter 5, the desire to develop a new settlement type is related to ideas about nation-building emerging in the 1930s. More specifically, this chapter will explain how, in the establishment and entrenchment years of the Republic, the quest for nation-building tools produced the idea of a settlement type *beyond* the modern rural-urban divide. This new settlement type, referred to as *rurban*, was not supposed to contribute to vertical integration (into urban centers, as was the case with the new settlement types developed in the 1960s and 1970s), but rather to wipe out the rural-urban divide altogether. A main proposition of this chapter is that resettlement has been reinvented as a means for the production of a population with the right characteristics. It has, so to say, become an instrument of a Gellnerian type of modernity, employed for the creation of a culture-based polity.

Although obstacles in the way of return have been documented at length, return itself has not been the subject of previous study. Chapter 6 discusses developments on the ground, the actual practices of resettlement. The data here is mainly collected by means of case studies. The chapter gives an indication of the magnitude of return, the role of the authorities, and the difficulties returnees have to cope with. Additionally, an analysis of the cases will show ambiguity in the idea of 'return', not only because new (and unplanned) settlement patterns and structures are emerging, but also because some 'returnees' are not, in fact, former inhabitants of the settlements, but new settlers. The main proposition of this chapter is that the inhabitation of evacuated areas is not leading to a recovery of old settlement structures and patterns. In the areas affected by village evacuation and destruction, fragmentation and hamletization is occurring at the structural level, and novel forms of extended settlement styles arising at the level of settlement patterns. Interestingly, these new structures and patterns are in contradiction to the objectives

of both the resettlement policy of the military and the return plans of civil institutions, as discussed in Chapters 2 and 3, and the very aims of settlement policies as discussed in Chapters 4 and 5.

In the concluding chapter, the analysis of resettlement is related to the more general questions of war and modernity. The discussion focuses on policy issues in Turkey, in particular Turkey's Kurdish issue, which is at the foundation of recent resettlement practices.

SOLDIERS AND SETTLEMENTS

TURKISH COUNTER-INSURGENCY AND THE STRATEGY OF ENVIRONMENT DEPRIVATION

Where there is sea there are pirates. In this province [Hakkari] are 674 villages and hamlets. These settlements form the spider's web in which the PKK feeds itself. (...) [W]hy don't we concentrate all [villagers] in two or three main settlements. General Osman Pamukoğlu¹

Introduction

The notion that a small group of politically highly motivated but relatively poorly equipped guerrilla fighters could defeat the second largest armed forces in NATO in a prolonged war seems incredible. But various attempts by Turkish politico-military organizations to prosecute a counter-insurgency guerrilla campaign against the separatist PKK during the second half of the 1980s had failed dramatically, resulting in the deaths of their leaders and main cadre, and by 1990 the 'liberation of Kurdistan' by the PKK had become not at all unthinkable. The Turkish Armed Forces were rapidly losing control of an undeclared war. They only managed to regain control several years later, after a reorganization of the army and the implementation of a radical (counter-insurgency) war doctrine. The 'new' war was characterized by a harsh resettlement practice, with forcible, wholesale evictions accompanied by summary executions, the slaughter of livestock and the burning of villages. In this chapter, we discuss the military logic for this resettlement. The objective, it is argued, was not merely retaliation, and nor was it a negative side-effect of the war or collateral damage. It was not even a temporary clearance of the countryside in order to break the guerrilla. Rather, the resettlement program constituted a concerted attempt

¹ Pamukoğlu 2003: 59.

by the Turkish military to bring about a conclusive transformation of the regional settlement structure. Its rationale was spatial contraction leading to environment deprivation. The small rural settlements of the Southeast were regarded as the 'negative environment' that fostered the PKK guerilla, and the immediate aim of the Turkish Armed Forces was to solve this problem by changing the spatial ground of the war. The destruction of rural society was simply considered part of the solution.

A top secret letter written in 1993 by President Turgut Özal reveals some of the basic characteristics of the counter-insurgency strategy that began to emerge in Turkey between 1991 and 1993 and was fully implemented in the years after. A key element in this letter was his urging of the need to reorganize the space of war, a need that followed from the spatial strategy of the PKK Commencing with excerpts and consideration of Özal's letter, this chapter goes on to look at the origins and strategy of the PKK. The discussion focuses on the PKK's spatial strategy, which was marked by the decision of the PKK to detach itself from the urban student environments in western Turkey and develop an insurgent strategy that attached major importance to the building up of military forces in rural areas in the Kurdistan region in Turkey. It is against this background of insurgent strategy that the changing counter-insurgency tactics of the Turkish Armed Forces are discussed. We consider how the state military strategy up until 1991 created space for maneuver for the PKK, enabling the organization to establish itself firmly in the countryside; and how the radical change in strategy was developed to combat the PKK guerilla, aimed at environment destruction and based upon a two-pronged approach of i) the penetration of 'PKK spaces', with the use of special forces and peasants villagers seconded as paramilitary 'village guards', and ii) spatial contraction by means of resettlement of the rural civilian population—which ultimately resulted in field domination by the Turkish Armed Forces.

The Özal Proposal

Turgut Özal had been Prime Minister of the Republic of Turkey between 1983 and 1989, the period in which the PKK had developed into a force capable not just of causing the Turkish state problems, but of actually winning the struggle for independence from Ankara and achieving the establishment of a Kurdistan. In 1989 he ascended to the presidency, as the PKK rose to the height of its power, effectively controlling great swathes of 'Turkish' territory. Özal, as much as anyone, was aware of how grave the situation had become. Shortly before his sudden death on the 17th of April 1993, the president wrote a top-secret letter to the then prime minister, Süleyman Demirel, proposing a solution to the PKK insurgency. This letter, with the proposals listed, symbolizes the birth of a new war in Turkey. The following parts of the letter are taken from a translation published in 2002 by the Kurdish Human Rights Project (KHRP 2002: 118–22):

'...In the Southeast, we are faced with perhaps the most significant problem in the republic's history. The 'Kurdish Question' in south-eastern Turkey, what with its political, social and economic aspects, and with bloody acts of terrorism, poses an ever-growing danger. The beginnings of the problem date back to the final years of the Ottoman rule. In the 15 years that ensued after the declaration of the republic, the state had to put down a number of rebellions [by Kurdish secessionists]. Blood was shed when necessary, and a certain portion of the local population was forced to migrate to the west of the country.

'With the annulment of a policy of forced migration following the introduction of democracy in 1950, some of those forced to settle in the west returned. Yet starting from the 1960's, the local population again began shifting towards the west. Despite the lack of definitive official figures, 60 percent of those called Kurds probably live in sectors of the country west of Ankara. Because the migrations were not planned ones, in certain provinces in the West—such as Adana, Mersin, Izmir, Antalya, and even Istanbul—our Kurdish citizens—live in close proximity in certain districts.

'The problem we face is way beyond the simple dimensions of terrorism. Therefore, it is imperative to consider short-, medium-, and long-term solutions and to adopt two separate approaches for dealing with the local population and the terrorists.

'Despite the availability of information on the causes of the problem, no in-depth analyses have as yet been made. In order to add to the efficiency of the policies we have been pursuing, our struggle against terrorism must be backed by comprehensive analyses by scientists, both foreign and Turkish. Research groups should immediately be set up with a view to conducting investigations on socioeconomic and psychological aspects of the issue. Public opinion polls should be conducted to improve understanding of the problem. Research groups should comprise scientists, state officials, statisticians, soldiers, and other relevant experts.

'It must be borne in mind that owing to military measures being taken to wipe out terrorist activity, the locals in the Southeast have been subjected to harsh treatment and feel, as a result, estranged. If there have been mistakes made in tackling terrorism, they should be frankly discussed and realistic solutions must be sought.

'A complete overhaul of the training system of security forces is necessary. This should be accompanied by the modernization of their equipment and of the methods they employ to fight against terrorists. They need re-education in "public relations".

'Starting with the most troubled zones, villages and hamlets in the mountains of the region should be gradually evacuated. With this group of PKK (outlawed Kurdistan Workers' Party) supporters, in number no more than 150,000 to 200,000, being resettled in the Western parts of the country according to a careful plan, logistic support for the PKK will have been cut off and their standard of living will have improved. This group should be given employment priorities.

'With the evacuation of mountain settlements, the terrorist organization (PKK) will have been isolated. Security forces should immediately move in and establish complete control in such areas. To prevent the locals' return to the region, the building of a large number of dams in appropriate places is an alternative.

'On all highways in the region, 24-hour patrol duty by special teams is a must. Helicopters in day-time, and night-vision armoured personnel carriers at night, must be on patrol duty. A complete overhaul of the security network in the region is urgent. Security personnel must be transformed from a defensive force to one that is offensive.

'The purchase of 20 Cobra and 20 to 30 Sikorsky helicopters for the security forces deployed in the area will help create a mobile force that can handle incidents that might occur simultaneously. The restructuring of state intelligence organizations active in the Southeast is an urgent priority, to make up for lack of sufficient information on the (PKK) plans. Coordination must immediately be effected between the National Intelligence Organization (MIT), the gendarme's intelligence command, the armed forces, and police.

'A 40,000 to 50,000-strong special force, comprised of full professional units, with at least one year of special training behind them, should be set up to fight against the PKK. They should be paid satisfactory salaries. Unit commanders in this force should be given leeway to take initiatives on any issue when conditions necessitate it. The special force must not be a force on the defensive. It must be a force that tracks terrorists down and attacks them. Naturally, they should maintain contact with other units deployed in the area and cooperate with them. Ordinary units of the standing army must only be used for routine military duties such as security checks and control.

'Border trade, an important source of income for the local population, must be free. The opening of new border posts with Syria, and the reopening of those that have been closed, are necessary. An improvement in border trade will mean new opportunities for the locals and make life easier for at least some.

'In order to cut off logistic support for the PKK, the local people should be won over to the side of the state. The people settled in faraway mountain villages and hamlets should be encouraged to move into bigger settlement areas. 'Given a tendency for the locals to migrate to the west of the country, it would appear that only 2 to 3 million people will inhabit the region in the future. If this migration is not regulated, only the relatively well-off portion of the population will have moved and the poor will have been left behind. Thus the area will turn into a breeding ground for further anarchy. To prevent this, the migration must be regulated by the state. A planned, balanced migration, including members from all segments of society, to predetermined settlements in the West is essential.

'In addition to committing terrorist acts, [the PKK] is spreading widespread, effective propaganda with the purpose of intimidating and ultimately brainwashing the local people to win them over to its side. Counterpropaganda to strengthen local support for the state, to boost morale, and correct disinformation is of crucial importance.

'Therefore, it is imperative that special efforts be spend to inform both the public and the international community of the true nature of developments. In order to do this, the setting up of a special team of experts to create a favourable climate of public opinion is necessary. Thus the scope of our activity in releasing press statements, leaking news, and, if need be, spreading "disinformation" will increase.

'It is of the utmost significance that the statements made to the press regarding the security forces' struggle against terrorists be regulated with the greatest possible care. Press reports, both written and visual, which could be exploited by [the PKK] to highlight itself as either a 'heroic or an innocent' organization, must be avoided.

Medium- and long-term suggestions

'Such cities as Adiyaman, Diyarbakır, Urfa, Mardin, Siirt, Elazığ, Malatya, Erzincan, Erzurum, Kars, Ardahan, and Iğdır must be turned into centres of attraction for the local population currently settled in the countryside. This should be done through special incentives for investors. Thus, the evacuation of the countryside will have been facilitated.

'Incentives must be provided for the private sector to invest in the region. Corporate tax should be lifted for a long period. Income tax levied on the locals must be decreased and the electricity supply must be cheapened.

'This problem should be debated freely, in an unbiased manner, in the prejudice-free atmosphere. Through debate, the rights and wrongs will come to light, thus leading us closer to the truth. To bar discussion, to cover up the truth, will not alleviate the problem. On the contrary, it will lead to further chaos because of the adoption of a mistaken approach.

Conclusion

'If mistakes are not committed, and inconsistent, unnecessarily hurried action is not taken, the fire in the Southeast will die out in five to ten years, with the weakening of nationalist sentiment and the decrease of foreign involvement (Because the fire has undoubtedly been started and fuelled

by foreign powers which desire to prevent Turkey from using its historic opportunity to accomplish its aim of becoming a powerful nation.)

'State officials must not project an image that shows Turkey as a country afraid of, and intimidated by, terrorism. It will be of great help to show to the world outside Turkey that the state is capable of tackling such an issue and that it is not at all wary of, or worried about, terrorism.

'Therefore, it is the responsibility of all state officials, whatever their rank may be, of politicians, and of the press, to differentiate between terrorists and the local population and to treat them accordingly, in order to maintain our unitary state apparatus and to wipe out terrorism by taking the above-mentioned measures to prevent its incidence....'

President Turgut Özal's proposal was marked by some striking features.

First, the problem was defined as a spatial problem. A direct relationship was made between an effective combat of the PKK and the evacuation of villages and hamlets in the troubled areas and the resettlement of their populations. The clearing of the countryside was supposed to contribute to an isolation of the PKK, and the development of large infrastructure projects, such as dams, to prevent the return of deportees and a recovery of an environment hospitable to insurgency.

Second, a relationship was drawn between an effective war against the PKK and knowledge about the people living in the insurgent areas. Knowledge about people was supposed to contribute to the practicing of control over them. The transformation of the insurgent region and its population into knowable objects became a growing interest of the authorities after 1989 (Özok 2004). The task of turning the region and its population into object of 'knowledge' was mainly allocated to the so-called Southeast Anatolia Project, GAP (*Güneydoğu Anadolu Projesi*).²

² Symbolically, water has always been seen as the spring of life, and the development of water-resources by means of the Southeast Anatolia Project is considered vital for the advancement of Turkey. The Southeast Anatolia Project GAP is a focus for industrialization in Turkey and of modernization of the Southeast. Water resource investigations in the region were initiated with the establishment of hydrometric stations on the Euphrates and Tigris Rivers in 1936 and 1947 respectively. Topographical and hydrological maps of the region were made, reconnaissance studies completed in 1958, and studies to assess the energy potential completed in 1963 (Lorenz & Erickson 1999). Construction of the first major dam in the area (the Keban Dam) began in 1965 and was completed in 1975. In total, the project envisaged the construction of 22 dams, 19 power plants and hundreds of kilometres of irrigation canals. In quantitative spatial terms, the GAP region covers a surface of more than 75,000 km², corresponding to almost 10 percent of the total surface of Turkey, yet the 1.7 million hectares of arable land served by the project is about 20 percent of the total irrigable land in the country. The population in the region is 6.6 million people, which is slightly less than 10 percent of the national total. Although GAP did originally start purely as an

The GAP project can be properly described as a regional development administration aimed at the socio-technological transformation of eight provinces in the southeast of Turkey, bordering Syria and Iraq.³ Between 1992 and 1994 several studies were done that aimed to develop a better understanding of the make-up of the region, including its cultural composition. Studies were carried out on trends of social change in the GAP region (Sencer 1993), on employment and resettlement (Birsen 1994), population movements (Akşit 1994) and the (changing) status of women in the region (Saltık 1994). In these studies, a description of the population was related to 'structural trends', which were thought to mark the process of long term development of the region (and would alter its socio-cultural make-up). The studies also called for a more liberal cultural politics in the region (Akşit 1994),⁴ and better governance (Birsen 1994).⁵

⁴ Without explicitly mentioning Kurds or the Kurdish language, Aksit writes in the executive summary: 'The existence of different sociocultural identities has been confirmed by the present research as well. Various policy proposals can be developed from this sociocultural reality. Researchers working on sociocultural identities have shown that such identities are formed in the context of language. A plurality of such sociocultural identities exist among the household heads in villages and cities of the region and among the migrants to the metropolitan areas in the West. Existence of plurality of such identities have been treated as sources of cultural richness in many of the modern countries. (...) It has to be pointed out that plurality in sociocultural identities and languages have also consequences for extension and community participation programs. These should be taken into consideration while planning and implementing such programs.'

⁵ Also in the executive summary, Birsen Gökçe writes: 'The existing practice in the region is shaped in a manner to exclude local governments and to limit solution finding to the central authority. Being already weak and at its infancy in the region, local governments have been almost left aside in GAP implementation. As a result, participation and commitment of the local pepole could not be realized.' And: 'The process of expropriation and resettiement has once more laid bare the traditional structure of administrative authority—individual citizen relationship in Turkey. The tradition which has strong resistance to sharing any part of central authority with others has also persisted in this process which excluded any form of participation. The people of the region who are already lagging behind country averages in terms of educational status and means are almost helpless and alone against the cold and authoritarian

energy and irrigation project intended to realize the potentially rich water and land resources of the region, it had been expanded to enter the fields of rural and social development by 1989.

³ The GAP area does only comprise the southern part of the Kurdistan region in Turkey, covering eight provinces (Adiyaman, Batman, Diyarbakır, Gaziantep, Siirt, Şanlıurfa, Mardin, and Şırnak). The northern part of that region falls under the authority of the Eastern Anatolia Project, DAP (Doğu Anadolu Projesi), covering 16 provinces (Ağrı, Bingöl, Bitlis, Elazığ, Erzincan, Erzurum, Gümüşhane, Hakkari, Kars, Malatya, Muş, Tunceli, Van, Ardahan, Bayburt and Iğdır) never gained the momentum GAP has.

Thirdly, a relationship was drawn between a reorganization and modernization of the Turkish Armed Forces and successful counterinsurgency. The Turkish Armed Forces had been applying methods of conventional warfare, based on an outmoded doctrine. The cold war had come to an end, but even after the fall of the Berlin Wall, the military strategy of the Turkish army was continued to be based on the doctrine of static territorial defense by a standing army against a coherent mega-threat (an invading Soviet Army, centrally organized and clearly identifiable). The war with the PKK did not fit the doctrinal remnants of the cold war, however, and the army was rapidly losing control. The PKK guerrilla did not fight classic pitched battles. Instead, it was characterized by *poly-centricity* (the 'people's army' had no center, but was composed of innumerable relatively independent units, clustering with and separating from other units whenever deemed necessarily); multi-directionality (the guerrilla army was difficult to localize and there was no front, its militants were permanently on the move and giving the impression of being able to attack at any time and any place); and *multi-dimensionality* (not all party militants were guerrilla, many were active in the political 'front' and within civil society organizations such as trade unions). Özal proposed a reorganization of the Army so as to be able to wage an asymmetric war-which constituted a revolution in the Turkish military and military philosophy of the time.

In the years that followed the letter, most of the measures proposed by Turgut Özal were enacted, such as the idea to deprive the guerrillas from their social environment (by means of the resettlement of its supporters), and the penetration of the physical environment (rural and mountainous areas) by special units. Özal's proposal to resettle people from the most troubled zones 'according to a careful plan' seems not to have been implemented. At least, the resettlement of the civil population of these areas was not carried out *in the form of a scheme*, defined as a systematic plan of action arranging for the physical removal of the people and their settlement in new locations, with compensation of losses, development of new means of support, and the allocation of resources for the execution of the actions and activities identified.

directives of the state which bothers for no further explanation or elaboration." Gökçe concludes that the establishment of the institute of a "regional ombudsman" might be considered, together with 'additional measures' for the protection of citizens and their rights before the state administration (Gökçe 1994: 28–9).

Nevertheless, although resettlement was not schemed, it was carefully planned in the form of *tracks*, as explained below. First, however, let us look at the enemy to whose success Özal was responding, the PKK.

The PKK: Urban backgrounds and rural constitution

Profile

Unlike most Kurdish political parties, which adopted a rather conservative outlook and were organized around tribal leaders and structures, the PKK originated from the radical left in Turkey and drew its leaders, members and militants from the disenfranchised (the undisputed leader of the party, Abdullah Öcalan, was born in 1947 to a poor family in Omerli, a village in the southeastern province of Urfa, bordering Syria). The PKK's fierce stance (the party did not hesitate to use violence, not only against the state but also against the powerful Kurdish tribal leaders), strong convictions, and disciplined but decentralized organization contributed to a steady rise and growing effectiveness of the party through the 1980s.⁶

After years of training, the guerrilla war for the political liberation of Kurdistan and a social revolution in Kurdish society was initiated with simultaneous raids on the gendarmerie stations and officers' apartments in the Eruh and Şemdinli districts of Hakkari on the night of August 15th, 1984. When the PKK began its guerrilla campaign, the organization had no more than a couple of hundred armed fighters—within ten years this number had increased to 15,000–20,000.⁷ This figure alone indicates the success of the guerilla war against the Turkish State and its Army, and which forced Özal to propose his radical counter-strategy. The PKK was not, of course, employing a military innovation in the use of the guerrilla option; on the contrary, guerilla warfare has a long tradition, history is replete with examples of its successful (and

⁶ The PKK shifted perceptions of social reality in Turkish Kurdistan. Not only was the state denounced for its repressive politics and denial (*inkar*) of Kurdish identity, peasants also gained the courage to criticize feudal leaders, and women to denounce male domination. The local ideological effect of PKK propaganda was tremendous.

⁷ In his study of the PKK, Paul White (White 2000: 143) presents the figures of the US State Department, according to which the PKK had a guerrilla force in 1995 of about 15,000 also supported by a part-time militia of 75,000.

unsuccessful) employment, and there were several recent and ongoing guerilla conflicts at the time to serve as models.⁸

At a global level guerrilla warfare had become a means for political change, and in fact innumerable Kurdish nationalist and Turkish socialist parties in Turkey thought that political change was contingent on guerrilla warfare. Nevertheless, until the PKK took up arms, actual military struggle was refrained from by most other Kurdish political groups, notably the Kurdistan Socialist Party, PSK (*Partiya Socialist Kurdistan*).⁹ Earlier attempts that had been made by the Turkish left to engage in rural guerrilla warfare had failed dramatically, resulting in the death of their leaders and main cadre.¹⁰

⁸ Guerilla-type options were outlined by the military theoretician Sun Tzu two and half thousand years ago, as among the military principles enumerated in the classic 'The Art of War' (Sun Tzu 2005); the Roman Fabius achieved success against Hannibal by means of a guerilla military strategy; guerilla warfare was used by Arabs in defense against the Crusaders; and Napoleon Bonaparte's regime in Spain was resisted by Spaniards using guerilla tactics-from whence the name: guerra (war) + -illa (diminutive, to indicate the asymmetric nature of civilians waging war against a state army). Guerrilla tactics (influenced by Sun Tzu's work) had contributed to the victory of the Red Army in China under Mao Zedong, who in turn developed an influential rural guerilla (mobile) warfare theory (later adopted by the PKK-see following section) (Zedong 1961[1937]). Guerilla strategies had been successful during the twentieth century in nationalist struggles against the mightiest of (imperial) opponents, including Nazi Germany (where the Partisans of Yugoslavia liberated most of the country before the Nazi defeat): Britain (enabling the Irish to gain national independence and Jews to establish the state of Israel), and France (gaining independence for Algeria and instrumental in the development of Ho Chi Minh's NLF during the First Indochina War) (Taber 1965). Contemporary, inspirational Marxist guerilla leaders, Fidel Castro and Che Guevara, emerged from the Cuban revolution, but it was the 1975 culmination of the NLF 'Viet Cong' struggle with the eventual victory of the North over US forces in South Vietnam (again following Maoist theory, and at a time when the PKK was in its formative stage) that constituted the most momentous modern example of the prime strategic strength of the guerilla: its success in resisting a foreign force (which Turkey certainly was in Kurdistan, from the Kurdish nationalist perspective). Guerilla campaigns (generally military means to realize a nationalist/separatist independence and/or Marxist-Leninist political agenda) were being waged in many parts of the world during the period of the seventies and eighties when the PKK was developing and coming to prominence, including for example, India/Bangladesh and Tamil Sri Lanka in Asia, Angola and Mozambique in Africa, Columbia and Nicaragua in the Americas.

⁹ Even the PSK, generally considered to relatively moderate, considered establishing a military wing in the early 1980s. Elsewhere, notably in Iraq and Iran, Kurdish political parties were also attracted to the politico-military approach. It was only in Syria that the Kurds refrained from military undertakings (although many Syrian Kurds joined the PKK and fought in its struggle against the Turkish army).

¹⁰ The leadership of the first guerrilla parties, The People's Liberation Army of Turkey, THKO (*Türkiye Halk Kurtulus Ordusu*), established in 1970, and The People's Liberation Party of Turkey, THKP (*Türkiye Halk Kurtuluş Partisi-Cephesi*), established

The use of military means was prompted by the narrow political space. The Turkish state refused to accommodate Kurdish aspirations or enter into political discussions on the matter, refusing to even recognize the existence of Kurds and inventing the concept of 'mountain Turk' (dağlı Türk) instead (in the Republic, 'citizenship' was considered to be equivalent to cultural/ethnic 'Turkishness', and in practice Kurds were forced to qualify themselves thus, as cultural/ethnic Turks (Barkey and Fuller 1998: 10).¹¹ A state of exception and the constant threat of violence established and maintained a particular level of State dominance over Kurds.¹² However, the violence of power was answered by the violence of opposition, and the control of the Turkish State was seriously threatened when the PKK succeeded in gaining mass support and presenting itself as a viable alternative. The violence perpetrated by the PKK, it has been argued, was rational and instrumental in the sense that it tried to change the social and political status of the Kurds. either by independence or some form of autonomy, in circumstances where there was no alternative avenue of genuine political expression (Bozarslan 2004: 23). Today, the threat posed by the PKK to the political system in Turkey and the influence which the PKK has managed to achieve among Kurds in the Southeast is recognized as the most serious challenge yet to the Republic since it was established in 1923 (Özdag 2003: preface).

Clearly, it would be wrong to characterize the PKK as a primarily military organization. Basically, the PKK is a political party that uses military means to achieve political ends. From the outset, the PKK did not proclaim the creation of a unified and independent Kurdistan to

in 1971, were killed through the passing of death sentences (Deniz Gezmis, Hüseyin Inan and Yusuf Aslan) and in a military operations in 1972 (Mahir Cayan, together with 10 other cadres of the party).

¹¹ Cultural interpretations of Turkishness are dominant, but racial ideas have formed a strong undertone in Turkish politics (see, e.g., van Bruinessen 1997).

¹² The southeast of Turkey, or the northern parts of Kurdistan, had been ruled under martial law and emergency regulations since 1927. Until 1952, the area, or more specifically Bitlis, Diyarbakır, Elazığ, Hakkari, Mardin, Siirt, Urfa, and Van, was administered by an Inspector General, an office established in 1927 to bring 'order and discipline' (Kocak 2003). In 1935, two further Inspector Generals were appointed to administer 'Kurdish' areas, one for the 'Murat and Munzur' region, covering Dersim (Tunceli), and the other for the northern part of the Southeast, covering Ağri, Çoruh, Erzincan, Erzurum, Gümüshane, Kars, and Trabzon (the two other Inspector Generals, there had been five, administered Trace in the Northwest and Antakya in the South). The Southeast was closed to foreigners until 1965, and the region subsequently ruled under martial law or state of emergency from 1980 (until 2002).

be its sole goal, but also desired a radical transformation of the social and political organization of Kurdish society. In its 1978 manifesto, *Kürdistan Devrimin Yolu* (The Path of the Kurdistan Revolution), written by (or at least accredited to) Abdullah Öcalan, the PKK made itself known as a 'national democratic' and 'revolutionary' movement. A destruction of colonialism (not only Turkish colonialism, but also the colonialism of the other occupying state-forces in Kurdistan) and the construction of a democratic and united Kurdistan, based on Marxist-Leninist principles, were to be effected from an alliance of workers, peasants and intellectuals.¹³ During the course of its existence, Abdulah Öcalan tried to develop an original understanding of socialism, breaking away from conventional Marxist-Leninist principles, and replaced pan-Kurdish aspirations by a dedication to the idea of a constitution of Kurdish rights within the principle of a 'radical democracy'.¹⁴

After more than five years of extensive preparatory work, the Kurdistan Workers' Party was eventually founded at a meeting that took place over just two days (26th and 27th of November 1978, now celebrated

¹³ The manifesto began with the first of its three chapters outlining 'Class Society and the History of Colonialism' (*Sunfh Toplum ve Sömürgecilik Tarihi*); analyzed 'Kurdistan Society' (*Kurdistan Toplumu*) in the second chapter—including a section, 'The Turkish Republic's colonization of Kurdistan' (*Türkiye Cumhuriyeti'nin Kürdistan't sömürgeleştirmesi*); and concluded by laying out the program for the 'Kurdistan Revolution' (*Kurdistan Devrimi*) in Chapter 3 (Öcalan 1978).

¹⁴ The initial aim of an independent Kurdistan and a revolution in the social structure of Kurdish society was adjusted in the early 1990s as the PKK abandoned the idea of independence, expressing instead the desire for a federal solution. Since 1999, after the capture of its leader Abdulah Öcalan and his imprisonment on an island in Turkey, the party has declared a unilateral ceasefire (in 2000), changed its name at its 8th Party Congress (in 2002) to Congress for Freedom and Democracy in Kurdistan, KADEK (*Kurdish Kongreya Azadi û Demokrasiya/Kurdistan Kürdistan Demokratik ve Özgürlük Kongresi*), and adopted a new political agenda on the idea of a 'radical democracy' and the establishment of a 'democratic republic' (implying a federal state or a semiautonomous region within Turkey). In this transformation, it has been argued, the PKK moved its focus from state building to subject-building, encouraging its followers in the development of a new homo-Kurdicus (Bozarslan 2004: 50).

N.b. The party name was changed to Kongra-Gel in 2003 and back again to the PKK in 2005. In the period 2002–2005 the party was divided by internal struggle. The 'reconstruction' (*yeniden inşa*) of the PKK in 2005 symbolized the (re)establishment of the Abdullah Öcalan ('İmralı') federal line at the expense of what was called the 'nationalist-separatist' line represented by Osman Öcalan, Nizamettin Taş, Kani Yılmaz and others, who had separated from the party and established the Party of Democratic Patriots Kurdistan, PWD (Welatparêzên Demokratên Kurdistan Partîya) in 2004. Kongra-Gel was not abolished, but became effectively a continuation of the former ERNK, the name of the party body responsible for mass organization and politicization of the people in the region ('...halkçı siyasetin yapıldığı ve halkan siyasal mücadelesinin yönetildiği demokratik kurumlaşmasıdır') (PKK 2005).

as the party's Founding Congress). A group of 25 people participated in this inaugural meeting, which established a Central Committee of seven persons headed by Abdullah Öcalan (Yüce 1999: 179).¹⁵ The meeting was organized in a small rural settlement known under its Kurdish name as *Fis* (Turkish name: *Ziyaret*) in the district of Lice in the province of Diyarbakır, the isolated location of the village and the house where the meeting took place providing excellent cover for the enthusiastic young men and women plotting to start a revolution in Kurdistan.

The PKK planned to announce its existence with a spectacular action. the elimination of Mehmet Celal Bucak, a high-ranking member of the conservative Justice Party and exploitive landlord, who owned thousands of hectares of land with more than 20 villages and had the town and district of Siverek in the southeastern province of Sanliurfa in his pocket. The planned assassination was not only a spectacular example of propaganda-of-the-deed to announce existence, but also revealed much about the PKK philosophy and modus operandi. Firstly, it was a declaration of war against the *comprador*, the landlord class collaborating with the Turkish state. The traditional Kurdish elite, of which Mehmet Celal Bucak was a member, had preferred to join in a patronage-based system with the Turkish State, and downplay its Kurdish identity. Participation in the political system gave this elite access to government power and resources. In return, the State acquired the means to impose indirect rule over Kurdistan and its people (Bozarslan, 1996: 141-42; Barkey & Fuller, 1998: 77; Bruinessen, 2003: 9). Secondly, the assassination of the landlord was intended to show a disaffected but diffident peasantry that there was an effective way to deal with the landlords and their grip over the people and the land-shoot them dead. However, the attempts to kill Bucak failed and backfired, pulling the PKK into a long war with his tribesmen.¹⁶

¹⁵ The Central Committee members were: Abdullah Öcalan, Cemil Bayık, Şahin Dönmez, Mehmet Hayri Durmuş, Mazlum Doğan, Mehmet Karasungur, and Baki Karer.

¹⁶ The nephew of Mehmet Celal Bucak, Sedat Bucak, was to become an important figure in Turkey's 'dirty war' against the PKK. He established a militia of some 2,000 village guards (see below, 2.4), and became involved in special operations, as revealed by the Susurluk scandal (for the purposes of claiming state grants to support the village guards, he claimed to have 10,000 men in arms, which would imply a monthly cost to the State of \$1.3 million, while on the HBB television channel, claimed to have 30,000 men!). The accidental crash of an armored Mercedes into a passing truck near the southwestern town of Susurluk on a cold night in November 1996 provided an indication as to the nature of the special operations units, generally supposed to be

As the momentum of war developed, not just the Bucaks but others too, tribes and landowners, strengthened their ties with the state and fiercely resisted the guerrilla. In this, the State was quite willing to use tribes it viewed as criminal or delinquent;¹⁷ and, creating militia by enlisting their peasant populations as village guards, the landlords turned warlords also became an important element in the complex tapestry of local allegiances. From a strategic perspective, the elimination of landlords by the PKK had been intended as a first step, supposed to weaken the grip of feudal institutions over the land and people, and create room for maneuver for in the countryside—this giving early evidence of the PKK intention to organize a rural guerrilla (after the various failed attempts of the Turkish left to start a rural guerrilla, Kurdish resistance to the Turkish state was becoming increasingly metropolitan).

Although the PKK would eventually start a prolonged people's war from the countryside, the party first emerged from an urban and student environment. The foundation work for the PKK was done by Kurdish and Turkish students who had met each other in Ankara.¹⁸ The students disseminated propaganda, recruited members, and established regional committees (Kutschera 1994). In particular the Ankara section of the mass-movement, Revolutionary Youth (*Dev-Genç*), and the Ankara Democratic Higher Education Association, ADYÖD (*Ankara Demokratik Yüksek Öğrenim Derneği*)—both the product and context of activities of many leftist organizations—proved to be a fertile environment for the

involved in and organizing death squads and drug trafficking. Along with Sedat Bucak (the only person other than the driver to escape the accident alive), the passengers in the Mercedes were Huseyin Kocadag, a top police official and the head of special teams; Abdullah Çatlı, an ultranationalist fugitive (convicted drug-trafficker charged with murder); and Gonca Us, Çatlı's girlfriend (and wife by religious ceremony), a former beauty queen turned mafia hit-woman. (By the time of the accident, warlord Sedat Bucak had become an MP, representing Şanlıurfa for the DYP party, the then senior coalition partner and implicated in involvement with organized crime at the highest levels during its 1996–7 period in government under Tansu Çiller, along with the army, secret (MIT) and regular police forces, and various money-laundering business sectors (according to the Turkish media and official reports by the Turkish Government Inspector on Susurluk and the US State Department International Narcotics Control Strategy (INCSR); see Nezan 1988).

¹⁷ One of the most notorious was the Jirki tribe in Hakkari, whose chief Tahir Adiyaman was wanted for the killing of six gendarmes in 1975. Adiyaman made a bargain with the State, and, in return for absolution, raised a village guard force of Jirkis around Beytüsebap in the Serhat region (McDowall 2000).

¹⁸ Two housemates of Abdullah (Öcalan Kemal Pir form Gümüşhane and Haki Karer from Ordu), celebrated in PKK circles for their leading roles in the formation of the PKK, were Turkish students. (Yüce 1999).

recruitment of comrades in arms, and the political development and formation of the young revolutionaries. Their lengthy and frequent discussions contributed to the carving out of a distinctive ideology and the forging of kindred spirits (Yüce 1999). As early as 1972 these radical Kurdish and Turkish students had started to discuss the provocative thesis that Kurdistan was a colony and its inhabitants had the right to self-determination. This thesis was not attached to a plain nationalist approach, however. It was argued that liberation of Kurdistan was not an assignment for Kurdish nationalists, but for socialists, Kurds and Turks alike. In 1975 the group settled on a name, the Kurdistan Revolutionaries (*Kurdistan Devrimcileri*), but others knew them as *Apocu*, followers of Apo, the nickname of Abdullah Öcalan (*apo* is also Kurdish for *uncle*).

The Kurdistan Revolutionaries did not consider the student and urban environment in Ankara to be well suited for the further advancement of their political and social struggle. They decided to disassociate from Ankara and establish themselves in Kurdistan.¹⁹ This decision was taken at a gathering in Ankara in 1976 (and what is called in PKK circles the 'Dikmen-meeting', named after the neighborhood where the gathering took place), and referred to as a 'return' (Yüce 1999: 261), even though the Turkish members of the group had never been in Kurdistan. The 'return' symbolized a retreat from urban areas, where state power was concentrated and strong, to rural areas, where state power was diffused and weak. Since it is easy for the state to concentrate power, including military might, in urban areas, these are tough environments for an insurgent strategy. Insurgency, the development of a counter-power and counter-institutions, including armed forces, was considered best organized in an environment where the State is absent or weak, i.e. in the countryside, in the köys and mahalles of the predominantly agrarian landscape of the Southeast.

Insurgent Strategy

Kurdish nationalism surfaced in the late 1960s and 1970s. Most of the political parties that emerged were either influenced by the Kurdish

¹⁹ The idea was to organize themselves in some of the larger cities and the surrounding areas in Kurdistan. Cemil Bayık went to Urfa, Kemal Pir to Muş, Haki Karer to Batman, and Ali Haydar Kaytan to Tunceli. A member of a rival organization called *Sterka Sor* (Red Star) killed Haki Karer in Antep in May 1977.

nationalist movement in Iraq (Mustafa Barzani and the Kurdistan Democratic Party, KDP), or inspired by socialist/communist countries of the time, resulting in a rather fragmented political spectrum. Among the parties whose (ideological) origins could be traced back to the KDP were the Kurdistan National Liberators, KUK (Kürdistan Ulusal Kurtulusçulari), the Kurdistan Workers' Party, KİP (Kürdistan İşçi Party), a party dominated by landowners, despite its name), the Vanguard Party of Kurdistan Workers, PPKK (Partiya Péseng a Karkerî Kurdistan), Rizgarî (Liberation) and Ala Rizgarî (Flag of Liberation). Other parties with some political influence among Kurdish intellectuals were KAWA, named after a famous figure in Kurdish mythology and inspired by Maoism and Albanian socialism, and the Socialist Party of Kurdistan, PSK (Partiya Socialist Kurdistan), which was oriented towards the Soviet Union. The origins of both KAWA and PSK can be traced back to the Workers Party of Turkey, TIP (Türkiye İşçi Partisi), a classical communist (and parliamentary) party. The PKK had its origins in the new left movement in Turkey, in particularly Dev-Genç (Revolutionary Youth), inspired by experiences in Vietnam and Cuba. The PKK presented itself just as Marxist-Leninist, however, without any particular ideological affiliation to a specific 'real socialist' experience, a Soviet, Chinese, Albanian or Cuban model.

The emergence of Kurdish nationalist organizations followed, ironically, the military coup of 1960. Initially, after a decade of political liberalization under Menderes' Democratic Party, a narrowing of political space had been expected. General Cemal Gürsel, the leader of the military junta that seized power in May 1960, had boasted in November of that year that 'If the mountain Turks [Kurds] give us no peace, the army will not hesitate to bombard and destroy their cities and villages. There will be a bloodbath of such dimensions that they and their country will no longer exist' (PSK 1960). Yet the coup of 1960 was followed by a period in which restrictions were relaxed, eventuating in the establishment of organizations and journals giving voice, although carefully and shrouded, to Kurdish identity and aspirations. In Istanbul the bilingual journal *Dicle-Firat* was established, and ran to eight issues in 1962–63 before being stopped.²⁰ Other journals were

²⁰ The journal editor, Musa Anter, was killed in Diyarbakır on September 20, 1992 by the JİTEM, a special (anti-terror) unit of the Gendarmerie.

published, albeit with similarly brief lives (McDowall 2000: 404). The Labor Party of Turkey (TIP Türkiye İşçi Partisi), established in 1961, was also an important platform for articulating Kurdish aspirations. In 1968, following the full return of civilian government (parliament had been restored in 1961, but Gürsel had stayed on, as president, until 1966 the Revolutionary Eastern Cultural Hearths organization, DDKO (*Devrimci Doğu Kültür Ocaklari*), was established, mainly active in the provinces of Diyarbakır and Batman.

Another military coup occurred in 1970, however, and this was followed by a gradual increase repression of the Turkish left and Kurdish organizations. The decision taken at the Dikmen meeting, at which Abdullah Öcalan and other key-persons (the pre-PKK Apocu and Kurdistan Revolutionaries) decided to withdraw from Ankara and establish themselves in Kurdistan, was partly a reaction to this. Although repression was more severe in the main cities in the Kurdistan region in Turkey, in rural areas the state was almost absent. It was in a remote area in Turkish Kurdistan that the PKK was formally established as a political party in late 1978. With the formal establishment only predating the next military coup, in 1980, by a short period of time, the party was somewhat caught out in the process of party building. Nevertheless, it had already developed into an organization of some politically significance. It has been suggested that in 1980 the PKK was just one of the many Kurdish splinter parties, but records of arrests reveal that the PKK already developed in the major Kurdish political activist group. Turkish authorities arrested 3,177 alleged members and sympathizers of Kurdish organizations in 1980, more than half of which, 1,790 persons, were thought to be PKK related, and 667 were suspected members of the PSK and Tekosîn (Jongerden 1997).²¹

The PKK militants who were not arrested kept a low profile in order to escape the junta's dragnet. Abdullah Öcalan already had fled to Syria in 1979, almost a year before, his escape prompted by the State of Emergency which had come into effect in the Kurdish area the year before that, in 1978. In Syria, Öcalan continued to work on the political formation of the PKK. The first party congress was organized in Lebanon on June 15–26, 1981, one of the decisions taken being to

²¹ Of the remaining detainces, 459 were suspected KAWA members, and the other 1,261 allegedly members of different organizations (including the KUK, *Rizgarî, Ala Rizgarî*, and *Riya Azadî/Özgürlük Yolu*).

withdraw the remaining party militants from Turkey, in order to save them from the ongoing military operations. The party also decided to prepare outside Turkey for guerrilla warfare. The PKK also regretted its conflict with other Kurdish groups (*Tekoşîn*, KUK, *Kawa*, DDKD and others) at this congress, and later, in 1982, together with several parties from the Turkish left, the PKK established the Unified Resistance Front Against Fascism, the FKBDC (*Faşizme Karşı Birleşik Direniş Cephesi*) (Aslan 2005: 72–9).²²

In Lebanon, the PKK found the infrastructure for guerrilla training. They settled in an abandoned training camp in the Beqaa Valley which had been used by the Democratic Front for the Liberation of Palestine (headed by Nayef Hawatmah), for the military education of party activists (Marcus 2007). Other leftist and nationalist Several Palestinian organizations—Ahmet Jibril's PFLP-GC (Popular Front for the Liberation of Palestine-General Command) and George Habash's PFLP (Popular Front for the Liberation of Palestine), Samir Ghosheh's PPSF (Palestinian Popular Struggle Front), Yasir Arafat's *Fatah*, and the Lebanese Communist Party—also provided assistance and extensive military training (Özdag 2003: 13; Yüce 1999; Marcus 2007).

Preparing for a war against Turkey, the PKK first clashed with the Israeli army. Israel invaded Lebanon in June 1982, when the PKK was based in its training camps in the Begaa valley. Forced by the situation, the PKK fought alongside Palestinian organizations against Israeli troops, which led to the death of twelve PKK guerrilla fighters (Yüce 1999). About a year later, in July 1983, a protocol was signed between the KDP (Kurdistan Democratic Party of Iraq) and the PKK, which prepared the ground for the establishment of PKK guerrilla bases in Northern Iraq, close to the international border with Turkey. In 1984, the party established a military wing under the name of the Kurdistan Liberation Union, HRK (Hêzên Rizgariya Kurdistan). The protocol between the KDP and PKK was terminated in 1987, although in truth relations between the two parties had deteriorated rapidly already by 1985, despite meetings between their leaders in Damascus, primarily as a result of PKK guerrilla attacks from Northern Iraq on targets in Turkey, and the resulting pressure of the Turkish military on the KDP to end the PKK presence in Northern Iraq (Kutschera 1994). At their

²² The participating were: the PKK, *Dev Yol*, TKEP (*Türkiye Komünist Emek Partisi*), TEP (*Türkiye Emekçi Partisi*), *DEVRİMCİ SAVAŞ*, THKP/*C-ACİLCİLER*, SVP (*Sosyalist Vatan Partisi*) and TKP/İS (*Türkiye Komünist Partisi/İşçinin Sesi*). The FKBDC dissolved in 1986.

second congress (this time held in Syria, over August 20th–25th, 1982) the PKK decided to initiate a prolonged guerrilla war from rural areas in southeast Turkey.

Following the approach developed by Mao, the PKK envisaged a three-stage struggle: strategic defense (armed propaganda, small scale attacks, mobile warfare), followed by strategic balance, and then strategic offence (İmset 1995; Kutschera 1999; Özdağ 2003). The three-stage model involved a move from guerrilla to conventional warfare, with mobile warfare as transitional between the guerrilla strategy (based on the creation of a space to move) and the conventional (based on the creation of a space of control). In mobile warfare, the rules of regular warfare start to appear, but its guerrilla character remains. Large contingents of guerrillas concentrate not on fighting pitched battles, but on advancing deep behind enemy lines, attacking and then withdrawing swiftly (Özdağ 2003). The shift from guerrilla to mobile warfare was considered necessary to annihilate the enemy's manpower and to liberate land. In combination with a popular uprising, the guerrilla army was supposed to force the Turkish army to leave all of Kurdistan (Özdag 2003), but this final battle was only to be started when the enemy was swamped, groggy, and demoralized, psychologically prepared for defeat (Pimlott 1985b: 59).

Strategic Defense

1. Armed Propaganda. Aim: to gain a popular base of political influence, avoiding clashes with Turkish armed forces 2. Small Scale Attacks at unit level (8-12 guerrillas). Aim: to demoralize enemy and inflict losses 3. Mobile Warfare at level of battalion (40–50 guerrillas), regiment (110-120 guerrillas) and division (240-260 guerrillas). Aim: retreat of the army from the countryside into garrisons.

Strategic Balance

Transition to tactics of conventional warfare. Increase of guerrilla forces from 4,000 to 14,000 armed men and women. Aim: hold and defend territories (liberated zones).

Strategic Offence

Transition of guerrilla army into conventional army. Increase of the number of armed men and women to about 50,000. Aim: defeat of Turkish Armed Forces, liberation of Kurdistan Preparation for mobile warfare commenced in 1986 with a change in the military organization of the PKK and the replacement of the Kurdistan Liberation Union, HRK (*Hêzên Rizgariya Kurdistan*), with the Kurdistan People's Liberation Army, AGRK (*Artêşa Rizgariya Gelê Kurdistan*). The HRK had a guerrilla structure comparable with the Vietcong—the so-called 'three-three' structure in which three squads (of twelve guerrillas) constituted a team and three teams a company. The AGRK had an army structure comparable with a conventional army, with a hierarchy running up from a traditional platoon (40–50 combatants) to the level of a division (240–260 combatants). The transition from the HRK to AGRK reflected the PKK's projection that the war would soon be entering the last phase of the first stage—the so-called mobile war—and marked the beginning of the use of the methods of conventional warfare.

By 1990, the PKK had established hegemony in large parts of the Southeast, in particular in Serhat (covering parts of Hakkari, Van and some territories in Iraq and Iran), Garzan (covering parts of Batman, Siirt, Van, Hizan and Gevaş), Botan (covering parts of Şırnak, Hakkari, Van, Siirt, Eruh and parts of Northern Iraq), and Amed (covering parts of Divarbakır, Bingöl, Genç, and Muş). Although the PKK did not establish permanent control it succeeded in preventing the security forces from entering or remaining within these areas for long periods of time. These areas were considered to be one step away from the establishment of so-called 'liberated zones' and had the status of 'semi-liberated zones' (marking a transition from the phase of Strategic Defense to Strategic Balance). In many of the smaller settlements in the mountainous areas the PKK lodged guerrillas day and night. At times the PKK became overconfident-sometime during 1992, for example, the guerrilla commander 'Dr. Baran' (Müslüm Durgun) recklessly took his troops down the mountain and into the district town Ovacık in davtime.

The first conventional battle took place between August 5th and 12th, 1991, when the Turkish Armed Forces attacked 24 PKK bases in Iraqi-Kurdistan. During this operation the ARGK resisted in positional warfare, defending territory, and did not dilute forces by 'reverting' to a war of movement. Despite suffering serious losses, the AGRK successfully defended its positions (Özdağ 2003: 39). Another indication for the transition to mobile warfare came from PKK attempts to extend control from rural areas to towns, occupying district towns such as Lice, Cizre, Şırnak and Çukurca. Even though the PKK was only able to hold

these towns temporarily and the military significance of the takeovers was limited, the political impact was tremendous. In June 1993, PKK leader Murat Karayılan confidently announced that the Parliament of Kurdistan would be established in the liberated area of Botan. It was now believed by many Kurds, and not only by those in sympathy with the PKK, that the PKK would succeed in reaching its goal.²³

The Turkish Armed Forces

Profile

The Turkish Armed Forces, TSK (Türk Silahlı Kuvvetleri), are headed by four supreme command headquarters: the supreme commands of the land, the naval, and the air forces, and the gendarmerie. All but the naval forces have been involved in counter-insurgency operations. The air force flew combined reconnaissance-bombing missions (recce-bombing) against PKK guerrillas, both in Turkey and in Northern Iraq, but the bulk of the counter-insurgency work rested on the shoulders of the land force and the gendarmerie. The Turkish land force is by far the largest of the three service components. It divides the country into four military sectors on the basis of strategic conditions, terrain, logistics, communications, and the degree of potential (external) threat. The sectors are assigned to four field armies, employing a total of about 390,000 soldiers in 1991. The First Army, with headquarters in Istanbul, is widely deployed in the European part of Turkey, known historically as Thrace, with responsibility for the defense of that province, the Bosporus and Dardanelles straits, and the Kocaeli Peninsula. The Fourth Army is headquartered in Izmir and responsible for the vast area facing the Aegean coast, from the Dardanelles in the north to the southernmost Greek offshore islands. The First and Fourth Armies have defensive missions against Greece and the southwestern border of the ex-Soviet

²³ Some men from one family, for example, who were closely linked to the PSK and not supportive of the PKK, bought two apartments in Diyarbakır in 1992. Living an extended settlement pattern of life in both İzmir and The Hague at the time, these men planned to settle in Diyarbakır, which they assumed would shortly be the capital of an independent Kurdistan. The apartments remained empty for years and were eventually sold in 2000 (author).

block (Bulgaria).²⁴ The Second Army with headquarters at Malatya and the Third Army with headquarters at Erzincan face the southeastern borders of Syria, Iraq, and Iran and the ex-Soviet Union (Georgia and Armenia). Both the Second and Third Armies were engaged in the war against the PKK, operating throughout the rugged mountains and deep valleys of southeastern Anatolia. In 1993 almost half of the Turkish land forces, about 185,000 soldiers, were deployed in the Southeast. The total number of forces involved in the war against the PKK, including gendarmerie, village guards and special units, amounted to somewhere between 300,000 (Human Rights Watch) and 365,000 (General Osman Pamukoğlu) (HRW 1995: 44; Pamukoğlu 2003).²⁵

Regular policing roles are ascribed to the Turkish national police and the gendarmerie (*jandarma*). The police employs around 120,000– 150,000 people and is primarily responsible for security in the urban areas. The gendarmerie is essentially a rural police force organized along military lines. In the 1990s, it comprised 70,000 personnel on active duty, and a further 50,000 reserves, with 40,000–50,000 men stationed in the Southeast. Responsible for security beyond the municipal boundaries of cities and provincial towns, as well as guarding Turkey's international borders, the gendarmerie has jurisdiction over 90 percent of Turkish territory and 50 percent of its population. It is organized

²⁴ Reference here to the ex-Soviet bloc reflects the traditional orientation of the Ottomans to their erstwhile Imperial Russian foes (there were a dozen Russo-Ottoman wars during the 250-year period of stagnation and decline of the Ottoman Empire, from its height in the mid-eighteenth century until Russian troops finally advanced well into northwest Anatolia prior to the 1917 revolution); and later, after a short period of rapprochement following the establishment of the Republic and the Soviet Union, the Turks' European orientation saw them again at odds with their powerful northern neighbor, now with the USSR pit against NATO, of which Turkey had become a member in 1952. The period of the war with the PKK was also, of course, a time of uncertainty as the USSR unraveled and new countries were born.

²⁵ The vast majority of these forces (80–95% of the army and gendarmerie, none of the special units, or village guards) would be temporary (male) conscripts on mandatory military service (*askerlik*), typically for an eighteen-month period, in what is effectively a rite of passage, both personal and social (family permission to marry and fulltime permanent employment are still commonly withheld until its completion). The occasion of military duty is widely held to be an event of celebration—at least by the less well educated and notwithstanding the hardships that will be endured (which may be considerable, especially, obviously, in time of war)—while the army in Turkey is generally held in high esteem by the people a whole. In terms of motivation, probably little can be read into the fact that most of soldiers are conscripted, but they are generally poorly trained, young and inexperienced (UHCR 2001).

into thirteen regional commands encompassing Turkey's 81 provinces. In each province, the principal gendarmerie commander, a colonel or lieutenant colonel, advises the governor on matters of security, and maintains direct charge of the district gendarmerie commands, usually headed by captains. Below the district commanders are commanders of the administrative sub-districts, each of whom controls the fixed posts in his area. There are some 3,600 posts, exclusive of border posts, usually located at intervals along the main roads and staffed by a sergeant and six or more gendarmes (Koivunen 2002: 149).²⁶

On April 4, 1985, the then Prime Minister Turgut Özal added two articles to the Village Act (*Köy Kanunu*) which made it possible for the government to hire 'Temporary and Voluntary Village Guards' (*Geçici ve Gönüllü Köy Korucular*) and legally sanctioned the state's creation of an irregular paramilitary force. The Turkish armed forces effectively put into practice the institution of the village guard from 1987 onwards. Villages were expected to assign sufficient men to form a unit of village guards, which was armed, paid for and supervised by the local gendarmerie. The village guards were not only expected to take defensive positions against the PKK, but also to participate in operations, some of which involved cross-border incursions into Northern Iraq. About 5,000 men joined this paramilitary force in its first year, and by 1995 this number had increased to 67,000 (HRW-Arms Group 1995: 25). In 2003 the number of paramilitary was said to be about 59,000 strong (Table 2.1).²⁷

²⁶ Generally poorly educated and operating with near impunity in the countryside, the gendarmerie gathered a feared and hated reputation working with the Special Teams, committing extra-judicial killings and torture, and continue to be regularly cited in reports on human rights abuses (e.g. Amnesty 2004).

²⁷ Probably many villages had to be coerced by the army into supplying village guards, whereas in others people joined up readily, perhaps as part of a landlord or tribal militia, as mentioned. Following the Susurluk revelations about Turkey's 'dirty war', it should not be surprising if activities surrounding the village guard forces have been less than wholesome. The likelihood that they have been indirectly financed from state-administered drug trafficking is to be coupled with some of their own nefarious activities: a reported 23,000 village guards had been sacked for a variety of major crimes by 1997, the 'divide and rule' policy positively inviting the use of the war to frame the settling of unrelated disputes, feuds and vendettas. Also, regarded as traitors, Village Guards and their families were themselves the victims of some of the worst PKK atrocities. (DHKC 1997; Barkey & Fuller 1998: 147).

Province	Number of Village Guards		
Hakkari	7,643		
Van	7,365		
Şırnak	6,835		
Diyarbakır	5,274		
Siirt	4,680		
Bitlis	3,796		
Mardin	3,360		
Batman	2,943		
Bingöl	2,533		
Maraş	2,267		
Elazığ	2,115		
Muş	1,918		
Ağri	1,881		
Adiyaman	1,510		
Malatya	1,392		
Urfa (Şanlıurfa)	966		
Kars	578		
Antep	565		
Tunceli	386		
Iğdır	374		
Ardahan	96		
Kilis	34		
Total	58,511		

Table 2.1 Distribution of village guards in 2003(Source: Göç-Der 2003: 10–11)

Counter-insurgent strategy

In spite of numerical superiority—in 1993, a state force of 185,000 (excluding the gendarmerie and village guards) pit against some 15,000–20,000 guerrillas—the army lost rapidly control. The Turkish military took up defensive and static positions, especially at night, when soldiers were thought to be safe in their enclosures. Garrisons were built and fortified, and army units confined themselves to these garrisons. Operations were carried out, but units returned to their barracks before dawn. The Turkish armed forces had decided to concentrate on the defense of larger settlements and to refrain from nocturnal operations, which gave the PKK considerable freedom to establish control in the smaller settlements and to move by night. Every now and then, the army would organize large sweeps, sending tens of thousands troops into an area, but these actions were not very effective as the guerrilla escaped into hiding while troops were being massed and during the operation, only to return after their retreat and dispersal. In warfare theory, the conclusion of counter-insurgency specialists is that sweeps don't work (Tomes 2004).

American military sources ascribed the bad performance of the Turkish army during the 1986–1993 period to the lack of an integrated strategic counter-insurgency doctrine (SOT 1997). Until the dissolution of the Warsaw Pact in 1990, the main mission of the army had been that of a static defense, aimed at countering Soviet and Warsaw Pact forces in the Caucasus and any possible attack on Thrace. The PKK posed a very different threat. Over time, and at some cost, the army learned that a counter-insurgency war could not be fought from a defensive and static position. There were serious deficiencies in the army's ability to respond with speed and flexibility, deficiencies that became even more clear with the spread of guerrilla warfare over the entire region of southeastern Turkey.

The Turkish armed forces thus formulated an integrated doctrine of area control, named the 'field domination doctrine', and aimed at the production of a new (contracted rural and urban) war space. The doctrine had been laid down in 1991, but not put into practice until after the reorganization of the army, initiated in 1992, was completed in 1993. The PKK was recognized as the first priority threat, and a change was announced from 'search and destroy' sweeps to a 'clear and hold' penetration strategy (Özdag 2003). The origin of these two strategies goes back to a fundamental disagreement between the Americans and the British during the Vietnam War. The British mission in Vietnam had developed a counter-insurgency plan in which regular forces would clear and take hold of an area. The Americans, however, preferred a 'search and destroy' role for its troops-but eventually came to realize that it was very difficult to find the enemy in large-unit sweeps (Dunn 1985). The Turkish change from 'search and destroy' to 'keep and hold' marked an important shift from an 'American' to 'British' style of counter-insurgency.

The 'field domination doctrine' implied, among other things, that the armed forces would abandon the approach of garrison-line-ofdefense. 'Garrisons,' wrote General Osman Pamukoğlu, commander of the Hakkari Mountain Warfare and Commando Brigade between 1993 and 1995, 'do not provide protection, but because of their static disposition are targets for the enemy.' Commando brigades and Special Forces became key elements in the war against the PKK. Their

soldiers were supposed to stay in the field day and night, searching for PKK units and camps. It is ironic that by 1993 the army had started to apply guerrilla tactics against the PKK at a time that the PKK was preparing for conventional warfare.

The war became not only one of movement—numerical superiority was also considered a key element in the establishment of area control. Between 1993 and 1995, the number of Turkish troops in the region was increased from 185,000 to 360,000 (including as many as 70,000 village guards). The majority of forces continued to perform regular duties. In Hakkari, for example, the land forces comprised fourteen battalions amounting to 56,000 soldiers in 1995, but only five battalions were employed in a war of movement. These five battalions were organized into special units of 'go-getters' who lived in the mountains for weeks, hunting the guerrilla. The nine other battalions had regular tasks to fulfill, generally involved in patrolling an assigned area. When PKK guerrillas were spotted, their mission was not to engage in contact, but to surround them. Special units were transported to the area by helicopter and took up the pursuit.

Following the new doctrine, the General Staff decided to reorganize the army and shifted from a relatively cumbrous divisional and regimental structure (designed in the period of the Cold War) to a relatively flexible corps and brigades structure (to fight a multi-directional and multi-dimensional internal enemy), which was supposed to contribute to a more rapid response and higher mobility (Ministry of Defense 2000). Prior to the army reorganization, the principal tactical units had consisted of sixteen infantry divisions and one armored division, plus twenty-three independent brigades, of which six were armored and four mechanized. Basically, the Turkish land force was a large but badly equipped infantry force. Under the reorganization, all except three of the seventeen infantry divisions were dismantled. The existing nine corps were retained, with brigades directly responsible to the corps commands.

Parallel to the sweeping 1992 reorganization of the army, several other significant changes and additions were made to the structure of the Turkish land forces. Most importantly, there was a major strategic shift, with the army being handed the lead role in the fight against the PKK. Before 1992, the gendarmerie had been assigned the job of fighting the guerrilla, but it was ill designed to perform such a task. The Turkish gendarmerie lacked hardware and had relatively few officers (commissioned or non-commissioned). The main burden of counter-insurgency

	Divisions		Brigades	
	Before	After	Before	
Infantry	16		13	9
Armored	1		6	141
Mechanized			4	17^{2}
Commando				4^{3}
Total	17	3	23	44^4

 Table 2.2
 Structure of Turkish army principal tactical units before and after 1992 reorganization

¹ One armored brigade composed of 6 battalions—2 armored, 2 mechanized and 2 artillery.

² One mechanized brigade composed of 4 battalions—2 mechanized, 1 armored, and 1 artillery (+1 reconnaissance squadron).

³ One commando brigade composed of 4 battalions—3 commando and 1 artillery.

⁴ Not including presidential guard (1 brigade), border defense (5 brigades), coastal defense (1 brigade) and the marines (1 brigade), all counted as ground forces (IISS 2005).

had thus fallen on a poorly equipped force of poorly trained conscripts lacking professionalism or experience.²⁸ With the reorganization of the army specifically in order to deal with the internal guerilla threat, the gendarmerie was able to take a back seat and assume a more supportive role. (Özdag 2003: 2). Also, from 1993 onwards, the gendarmerie was itself tailored to fight the PKK. Specialized sergeants were recruited to replace ordinary conscripts in local, low-level leadership positions, and the gendarmerie was also made better equipped, with additions including helicopters, crucial in a war of movement against guerrilla forces (GlobalSecurity.org 2005).

Similar developments within the army also were enacted, with an upgrading of personnel infrastructure and hardware. First, the ratio of personnel with actual experience in irregular warfare was increased through its so-called 'sergeants with tenure' program (Özdag 2003: 53). Also the armed forces improved the network of roads and communication facilities, and modernized its armaments and means of transport for more effective employment of troops over land and by air. The Turkish armed forces benefited from the Treaty on Conventional Armed Forces

²⁸ In contrast to France, Belgium and Italy, where operations by the gendarmerie are carried out mainly by officers, in Turkey they are not, and it is conscripts who form the bulk of the service (see note 24 above).

in Europe (CFE Treaty) signed in Paris on November 19, 1990, under which provisions NATO and former Warsaw Pact countries agreed to reduce the size of their conventional forces and conventional armaments. As a result of the treaty, Turkey was able to obtain armored infantry fighting vehicles and armored personnel carrier vehicles, from both NATO countries and Russia. Additionally, Turkey obtained modern troop-lift helicopters from the United States, enabling a more effective deployment of commando and infantry troops.

Another major change involved special units. Existing special units were deployed, both army units and others. First, elite army units (the *Bolu* and *Kayseri* brigades) became heavily involved in counter-insurgency operations in the Southeast, as did army special forces, about which relatively little is known, and special operations police and gendarmerie teams.²⁹ Second, Special Action Teams (*Özel Haraket Timleri*), under the authority of the police, and Special Teams (*Özel Tim*), under the authority of the gendarmerie (these with a combined total of 15,000–20,000 men), were created, which, along with the anti-terror and intelligence department of the gendarmerie, JİTEM (*Jandarma İstihbarat ve Terörle Mücadele Teşkilatı*), operated as death-squads, identifying and killing alleged PKK cadres.

Finally, the previously poor performance of state forces was also identified as low levels of information about the enemy, so the Turkish armed forces also tried to improve their intelligence. Intelligence as to the whereabouts of the PKK was often contradictory, wrong, or incomplete. The population did not provide the authorities with information about the hideouts of PKK units, the identity of PKK fighters, or coming operations. In order to secure timely and accurate intelligence, it was emphasized that the army had to show it was in control. The military thought that one of the reasons that people were more inclined to give information to the PKK than to the Turkish authorities was that the PKK had more control of the area. More army control over the population was supposed to result in more intelligence

²⁹ The special operations police teams were organized in 1983 under the Special Operations Branch Directorate (*Özel Harekat Şube Müdürlüğü*) and Special Operations Group Authority (Özel Harekat Grup Amirliği) in the cities of Ankara, İstanbul and İzmir, for the purposes of undertaking 'high risk' 'counter-terrorist' operations. After 1993, these special teams were promoted to a position of active combat against the PKK. They operated in teams of at least twenty, upon the direction of military units under the responsibility of the army if outside a police region (Beşe 2006: 118–120).

(Pamukoglu 2003: 58). The authorities also started to take an interest in social research, turning the people and the region in objects of study in order to know them better (Özök 2004).

International Perspectives

Like the American counter-insurgency specialists in the 1970s (Halperin 1974: 288-89), Turkish generals involved in the war against the PKK started to study relevant manuals and works of military theory in order to acquaint themselves with previous histories and the basic principles of guerrilla warfare. These included guerrilla textbooks-e.g. Mao Zedong's 'Basic Tactics of the People's War', Alberto Bayo's 'What is Guerrilla?", and Carlos Marighella's 'Handbook of the Urban Guerrilla')—as well as Turkish army instruction books from 1934-1936 (Pamukoğlu 2003: 61-2). The content of these Turkish army manuals is not certain, but it is known that several secret documents -in the 90s had been -in the 30s written in relation to the pacification of rebellious areas in the Kurdistan region in Turkey during the thirties. In relation to the Dersim area, envoys now advised the government in secret reports to destroy those rural settlements in areas i) difficult to access, and ii) at strategic locations, in order to make possible an effective control of people and peoples' movements (Anonymous 1998: 199). Construction of new roads was recommended in order to afford government forces better access to the area. The total or partial deportation of the population was advised concomitant with a dispersed settlement of their populations in 'real Turkish' villages (ibid. 182-183: Bayrak 1993: 506-509). In addition to revolutionary handbooks and old army manuals, army textbooks on counter-insurgency operations in (non specified) 'third countries' were studied (Pamukoğlu 2003).

There are indications that American specialists and Vietnam veterans instructed special forces of the Turkish army in the effective combat of Kurdish insurgents (Şahan & Balık 2004). Little is known about American involvement, but we do know that American specialists and CIA intelligence officers were already instructing Turkish forces and had been since the 1970s, when the American counter-insurgency specialists had instructed special units of the Turkish Army to combat leftist militant and guerrilla organizations during the 1970s. According to former Turkish military prosecutor and Supreme Court judge Justice Emin Değer, there were close ties between the CIA and Turkish army counter-insurgency units (Değer 1977). It has also been argued that the US military mission was housed in the same building that headquartered the Turkish contra-guerrilla department (Roth and Taylan 1981).

Even though Vietnam and the American involvement (and ultimate failure) there provides the central image of guerrilla and contra-guerrilla warfare, the most successful example of counter-insurgency was actually that of British troops in Malaya in the 1950s (the British military mission in Saigon also advised the Americans in Vietnam, advice that was initially ignored and only implemented when it was already too late). The combat of British troops against the communist guerrilla in Malava (1948–1955) is regarded by military experts as the *piece* de resistance in counter-insurgency, a model operation and one of the greatest successes ever in anti-guerrilla warfare (Newsinger 2002: 31). Basically, the Malayan situation resembled the Turkish one in many respects. The Malayan Communist Party's guerrilla strategy involved widespread and continuous attacks on forces associated with the British, attacks that were supposed to result in the British concentrating their forces on the defense of communications, supply lines and towns, and thereby allowing the guerrilla to then switch to conventional warfare tactics in order to liberate rural areas, establish administration, and build up forces; as their strength increased, they would later expand the liberated areas and launch large scale attacks, until the British position would become untenable and their forces compelled to surrender and leave. Essentially, this was Maoist guerilla-mobile-conventional warfare transition strategy-the PKK had a similar strategy in mind, and the Turkish armed forces applied against them many of the same British tactics which had proved so successful in Malay.

First, the British had brought in overwhelming force. They increased the regular police from 10,000 to 40,000 and including auxiliaries numbers reached a peak strength of 100,000 in 1951 (Newsinger 2002: 46). The Turkish armed forces similarly moved in more troops, with the proportion soldiers to guerrilla increasing from 30 to 1 in 1993 to 60 to 1 by 1995 (Özdağ 2003).

Second, the British had moved in combatants to Malay who had gained experience fighting (albeit losing) an irregular war against the Zionist insurgency in Palestine and enlisted them as sergeants in the army that fought against the Malayan communists (Newsinger 2002: 46). Likewise, the Turkish armed forces started its so-called 'sergeants with tenure' program to increase the ratio of experienced soldiers (Özdağ 2003). Third, numerical superiority and increased experience had been combined with a painstaking approach involving small patrols and ambushes, guided by improved intelligence. These tactics replaced a failing broad-brushed approach that involved sweeps over large areas where the guerillas were expected to be hiding (Newsinger 2002: 46). The Turkish armed forces made the same transition in adopting the 'clear and hold' strategy (Özdağ 2003).

Fourth, the British had established in Malaya an indigenous armed force, the Home Guard. Complete populations of villages were drafted into paramilitary militias. The establishment of a local, indigenous militia enabled regular troops to be freed from defensive positions and redeployed more aggressively in the anti-guerrilla war (Marston 1979: 46). In Kenya also, the British had formed so-called village guard detachments, which freed regular forces from static defense roles (Pimlott 1985a: 22), and in Vietnam the Americans too established paramilitary forces, deployed at platoon strength in villages and hamlets on their arrival (Dunn 1985: 94). Again, the Turkish armed forces did likewise, supporting the establishment of an indigenous militia of village guards manned mainly by Kurds.³⁰

Fifth, the British counter-insurgency forces in Malaya had imposed rigorous food controls and resettled populations away from areas of guerrilla activity. Between 1950 and 1952, the British resettled about 400,000 people, mainly Chinese, in 400 new villages (Newsinger 2002: 50).³¹ Resettlement of the population was intended to isolate the guerrilla forces from the population and deprive them of finance, intelligence, food, shelter, and recruits, while at the same time creating kill-zones in the open and empty countryside. The Malayan communists reacted by retreating into enclaves deep in the countryside, in mountainous areas where they had to devote their energy to mere survival, at the expense of offensive action (Pimlott 1985a: 22–23), and where they could be pursued eventually by the armed forces of the state (Marston 1979: 49).³²

³⁰ Only the French in Algeria had reservations about arming local militias (Pimlott 1985b: 57).

³¹ The British had also attempted to resettle the indigenous Malayan populations, but this was abandoned after between a quarter to a third of the resettled aboriginals native inhabitants died of disease and despair in these camps (Newsinger 2002: 55).

³² The reason for success of the British military counter-insurgency was also related to two important problems the guerrilla had to cope with. First, the guerrilla had a 'Chinese' character and never really gained extensive support among the majority

The British resettlement operations in Malaya were carried out with force and brutality. In the course of the resettlement, houses and crops were burned, agricultural tools smashed, and livestock killed. The newly created settlements were little more than camps surrounded by a barbed wire fence and illuminated by searchlights (Newsinger 2002: 31–59). Clearance of the countryside satisfied a military need, but the prison-like camps were not really appropriate environments to win the 'hearts and minds' of the people. It was argued that not only was evacuation a military necessity, but also that resettlement provided an opportunity for the state to (re)establish its relationship with the population. The new settlements, therefore, were to be developed as starting points for development, and also, importantly to be perceived as such (Sutton 1981; Sutton and Lawless 1978; Zasloff 1962–1963).

In South Vietnam, the Americans took up the idea of disassociating resettlement from narrow military objectives and incorporating into resettlement the idea of development. This eventuated in a plan for large-scale rural resettlement in the southern part of South Vietnam, announced in 1959 and implemented with some urgency over the subsequent two years. Essentially, the scheme sought to regroup peasants into rural concentration centers, termed 'agrovilles'. A compelling reason for the establishment of these centers was security, as outlined by the then Vietnamese Minister of Agriculture in an instruction to governors, the prefects of Saigon and Cholon, and the mayors of all large cities:

The reason for this work is that the population, especially in the South, is living in such a spread out manner that the government cannot protect them and they are obliged to furnish supplies to the Vietcong. Therefore, it is necessary to concentrate this population... (Zasloff 1962–1963: 328).

The new, nucleated settlements were expected to bring the population living in small and dispersed settlements nearer to roads and the main arteries of communication, enabling military forces to provide surveil-

Malay population. The British established positive political links with non-communist Malayan political parties, and gradually moved towards independence for Malaya, which the British made conditional on crushing the communists. In the end, the guerrilla was not fighting British colonial rule, but the new government of an independent Malaya. Second, the guerrilla relied completely for their resources on whatever they could gain locally—they had no bases in other countries, nor did they ever receive substantial support from the outside world (Newsinger 2002).

lance and control population movements more easily. It was hoped that in these 'agrovilles' the population could be isolated from the guerrilla. The agrovilles were not single settlements, but compact conglomerates, consisting of a central settlement and one or more dependent settlements. Eighty center-villages were envisaged and an unknown number of dependent villages.

The head of the British Advisory Mission in Vietnam, Robert Thompson, who had helped implement counter-insurgency measures in Malaya in the 1950s, proposed that the South Vietnamese integrate economic and social programs into their resettlement policy in order to (re)establish influence in the heavily populated Mekong Delta. Resettlement was to be disassociated from exclusive military concerns, and coupled to development targets. The then president of Vietnam, Diem stated:

This year I propose to create densely populated settlement areas in the countryside, where conditions are favorable to communication and sanitation and where minimum facilities for the grouping of the farmers living in isolation and destitution in the back country exist. These settlement areas will not only improve the life of the rural population, but they will also constitute the economic units which will play an important role in the future development of the country as a whole (ibid.: 327).

The agroville was portrayed as the happy marriage of a bustling city life and placid rural existence (its other name was *ville charnière* or 'hinge city'). Just years after its announcement, however, the idea of agrovilles was abandoned, to be replaced by 'strategic hamlets', also known as 'new life hamlets' (Donnell 1970). The strategic hamlets were smaller in size, and would not require the massive resettlement of an unwilling population. They were meant to aggregate into a fine-meshed network of locations under control of the central government. The development of a bureaucracy and the organization of a local political party system was to contribute to 'state-building' in the countryside (the only functioning institution for the integration of the population under the state was a local militia force).³³

Further instructive parallels to the Turkish case can be found in Algeria. Like Turkey, the rural settlement structure in Algeria was

³³ Like the agroville policy, however, the strategic or new life hamlet policy also failed to materialize and the rural population never was resettled.

dispersed and lacking nucleated settlements. This settlement system underwent considerable upheaval between 1954 and 1961 with a mass eviction of the rural population and the concentration of at least two million people into about 2,300 so-called 'regroupment centers' (*Centres de Regroupement*) (Sutton 1981). The French colonial authorities used the policy of concentrating population to destroy resistance, weaken social (tribal) structures, and colonize fertile land for European settlers.

Between 1955 and 1957, rural population concentration was the result of a policy creating no-go zones, particularly in mountainous areas, no-go zones that became free-fire zones for the French ground and air forces in their struggle against the insurgent National Liberation Front, NFL (*Front de Libération Nationale*). Initially, no provision was made to resettle the displaced population, who fled to villages and towns in the foothills of the mountains and in the plains. The Turkish resettlement of population in the Kurdistan region in the 1990s resembles this initial policy of the French. It was only later, after 1957, that the French created the regroupment centers. This policy was not a default to the creation of no-go zones, but an orderly complement (Sutton and Lawless 1978).

The establishment of regroupment centers was a subject of debate and suffered from discord between the military and civil authorities. The military created temporary regroupment centers with the aim of clearing territory to their rear, without giving any real consideration to their future development. The civil authorities, however, sought to transform the consequences of military operations into a belated attempt at rural development, and wanted to create permanent new settlements only where they might develop into viable agricultural communities (ibid.: 333). The 'new villages'—as the regroupment centers were termed—were to be provided with basic amenities. Nevertheless, by 1961 there were still more temporary 'military' settlements than 'civilian' development centers.³⁴

³⁴ Of a total of 2,380 centers 1,217 were temporary regroupment centers and 1,163 permanent 'new villages' (Sutton and Lawless 1978: 331–350).

Box 2.1 Resettlement in Algeria

In some cases, concentration of the population in new settlements involved a movement of only 3-5 km. In others, the people had to move to more distant localities. New settlements were usually located near a road, which guaranteed good access for the colonial forces. Even if the population movement was geographically limited, its impact was enormous, Standing agricultural plots were generally located in no-go zones. Although in some occasions the rural inhabitants were allowed to cultivate their land. the pattern of work had to conform to a military and not an agricultural timetable. As a result, agricultural work was neglected on a large scale. Crop production dropped and most livestock was lost. Additionally, forests that had provided complementary resources for the local people were now closed and in a number of cases affected by napalm bombing. Alternative sources of income to maintain the economics of day-to-day life were scarce. Where possible, peasants hired out themselves to work on French estates or engaged in trading activities, and where this was not possible, they joined the army of the unemployed.

The morphology—shape and structure—of the regroupment centers and new villages conformed to the military requirements of control and supervision. No longer were dwellings dispersed and loosely clustered as in the mountain settlements: the new settlements were compact and geometrical constructions, sometimes with a simple grid-iron lay-out. The houses were built from concrete and corrugated iron, and consisted of two rooms, a kitchen and a small courtyard. Each settlement was usually surrounded by barbed wire fences and overlooked by one or more watch towers. The new settlements not only concentrated, but also compartmentalized the population, not just because of their individual morphological structures, but also because a failure to establish good linkages between the new settlements.

At independence in 1962, it was expected that many of the displaced persons would abandon the forced settlements and rebuild their devastated hamlets and villages. However, only a minority of about 25 percent (some 250,000 persons) actually did so. Return was most limited in the plains and in areas in close proximity to towns and roads, but it was still significant in the mountainous areas. According to Sutton and Lawless the disruption in social life produced by the resettlement had left many peasants in a limbo, caught somewhere between a rural and urban life, yet neither one nor the other. The displaced were no longer peasants, but not yet urban dwellers either (Sutton and Lawless 1978; Sutton 1981).

Environment deprivation

The armed forces were quite suspicious of the villagers in so-called 'PKK populated areas' (Özdag 2003: 33), and enforced firm measures against the rural populations. In addition to curfews, villages were put under food-embargoes, allowed only to bring limited amounts of flour, rice and other food products into their settlements. The armed forces started to evacuate and destroy villages considered supportive for the PKK. This came to be increasingly regarded as a productive strategy, since it cut off the guerrilla from the intelligence, shelter, recruits, and food supplies, on which it depended (in Mao's terms: 'Because guerrilla warfare basically derives from the masses and is supported by them, it can neither exist nor flourish if it separates itself from their sympathies and co-operation') (Asprey 2002: 255). The military openly hinted at large scale evacuation of rural settlements and the concentration of the population in a few large settlements (e.g. see quotation from General Osman Pamukoglu at chapter head). The evacuation of rural settlements was made possible in 1987 by the Decree No. 285 concerning the State of Emergency, which granted the governor formal authority to order the temporary or permanent evacuation of settlements in the interest of 'public security' (in real terms military commanders decided about the evacuation of rural settlements). Governors in State of Emergency provinces hinted at the concentration of the population in centers where they could be controlled effectively (see Governors' Letters in Ovan 2001a). However, resettlement of the population was not declared openly as official (civil or military) policy, since the ratification of the 2nd Protocol Additional to the Geneva Conventions had banned this practice in 1977.

The evacuation of villages was not a side-effect of the counterinsurgency of the Turkish Armed Forces—notwithstanding the gradual and undeclared way in which it was introduced and extended—but one of its primary aims, intended to contribute directly to the 'environmental deprivation' of the guerrilla. Rural guerrilla fighters prefer to operate in areas providing both plenty of cover and concealment (typically mountainous and forested areas) and also practical support from the indigenous population—a physical and social environment that operates as a force-multiplier for the force conducting a war of movement (the guerrilla). For the force holding a static position of territorial occupation (the state), areas where the population is dispersed, the physical terrain rugged and the communication and transport infrastructure poor are difficult to command. They have the effect of a force-diffuser (the military 'dilute' in the territory). This is a serious disadvantage for supervision and control of the population and effective combat against the guerrilla. The evacuation of villages was a means of destroying these positive environments for the guerilla, which were negative environments for the state. It was intended to force the guerilla either into isolated retreat (high in the mountains, across the border with Iraq) or else into undesired or over-hastily planned combat in 'urban' environments.³⁵

The doctrine of 'field domination' was translated into what was effectively a policy of 'draft or destroy'. Villagers were placed before a frightening dilemma: they could either become members of the paramilitary village guards and take up arms against the PKK, or be evacuated and see their houses and villages destroyed. The evacuation of villages was supposed to destroy the social environment of the PKK. The countryside, once the livelihood of the insurgents, was to be altered in a kill-zone and the insurgents forced to retreat high into the mountains or cross the border to Iraq, where they were relatively safe, but suffered from hardship and isolation from the rural population, their source of supplies. The 'paramilitarization' of the peasant population was to create a permanent state of low-level counterinsurgency in the preferred physical environment of the PKK (while also releasing the army from the impossible task of having to garrison every single settlement). The evacuation of the rural settlements was no collateral damage or simple reprisal, but a constituent part of the counter-insurgency program.

Evacuation took place on a large scale. Since reliable statistics are not available, the numbers of internally displaced persons and evacuated or destroyed villages are necessarily estimates. Human rights organizations have claimed the figures issued by the authorities to be of doubtful provenance and contradictory (HRW 2002: 25). According to official figures from 2001, for example, 55,606 households, or 384,792 people were evacuated through the decade of the 1990s, from 833 villages

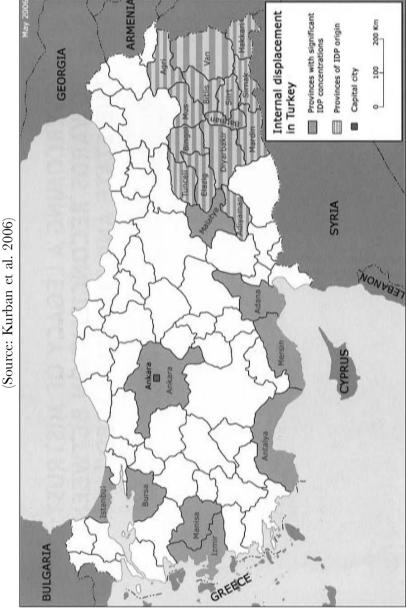
³⁵ The evacuation of villages did, in fact, lead to a contracted environment for guerrilla warfare (itself then penetrated by special units using guerrilla tactics) and a retreat of PKK forces. The PKK did not switch to urban guerrilla warfare, but it did establish a 'front' with the Revolutionary People's Liberation Party/Front, the DHKP/C (*Devrimei Halk Kurtuluş Partisi/Cephesi*), a Turkish, left-wing, urban guerrilla. The attempted collaboration proved ineffective, however, and was terminated by the DHKP/C in 1998.

and 2,382 small rural settlements (totaling 3,215 settlements) in fourteen provinces in the East and Southeast (Adiyaman, Ağrı, Batman, Bingöl, Bitlis, Diyarbakır, Elazığ, Hakkari, Mardin, Muş, Siirt, Şırnak, Tunceli and Van: see Graph 2.1) (Oyan et al. 2001a). Ministry of Internal Affairs figures from February 2006, however, put the number of villages evacuated at 945 and the number of hamlets (referred to as *sub-villages*) at 2,021 (totaling 2,967—248 less than five years earlier!) (Dağ 2006).³⁶ Notwithstanding the mysterious reduction in settlements affected, the population figures rose: the 2006 figures determined the number of households affected by the evacuations at 58,856 (42,220 from villages and 16,639 from hamlets), and the number of persons displaced at 385,335 (245,605 from villages and 112,730 from hamlets). Examining this rise more closely, we see that the additional evacuees between 2001 and 2006 supposedly numbered 542 people from 3,250 different households!

The approximate number of settlements depopulated and destroyed (about 3,000) is not really in dispute, but the number of people affected has been a subject of great controversy. Human rights organizations and NGOs claim that Turkey deliberately presents low numbers to camou-flage the magnitude of the displacement. Some estimate the number of displaced persons to be as high as three or even four million (KHRP 2002). Other NGOs, however, such as the Turkish Economic and Social Studies Foundation, TESEV (*Türkiye Ekonomik ve Sosyal Etüdler Vakfi*), consider the number of three to four million displaced persons to be a rather high estimate, and tend more towards 1.5 million (Aker et al. 2005: 8). Research conducted by the Hacettepe University Institute of Population Studies under the coordination of the Prime Ministry's State Planning Organization, DPT (*Devlet Planlama Teşkilat*) puts the figure at between 950,000 and 1,200,000 (Tezcan & Koç 2006).³⁷

³⁶ Figures presented by the Ministry of Internal Affairs, Strategy Development Board at 'The Internally Displaced Persons (IDP) Conference', Ankara, February 23, 2006, co-organized by the Turkish Ministry of Interior Affairs and the United Nations Development Program (UNDP 2006).

³⁷ The Hacattepe survey was carried out in the fourteen provinces focused on by Oyan et al. (2001a), between December 2004 and June 2006 (following a 2002 UN recommendation), and covers people displaced during the period 1986–2005. It gives (rather specific) estimated figures of between 953,680 and 1,201,200 IDPs ('security-related migration' within and out of the fourteen provinces), 80% of whom originated from rural areas and 20% form urban.



Graph 2.1 Internal displacement in Turkey (Source: Kurban et al. 2006)

CHAPTER TWO

Numbers provided by the IHD suggest that most evacuations occurred in the period 1991–95, peaking in 1993–94 (see Table 2.3). The KHRP report divides the process into five main sections: the Initial Period (*Başlangıç Dönemi*), 1985–89; Centralization of Village Evacuation (*Köy Boşaltmalarının Merkezileştirilmesi*), 1990–91; Systematic Village Evacuations (*Sistematik Köy Boşaltmaları*), 1992–93; Escalation of Village Evacuation (*Köy Boşaltmalarında Hızlanmış*), 1994; and then the (unnamed) year groupings of 1995–96, 1997–99, and 2000–01 (KHRP 2002).

Table 2.3 Number of evacuated and burned villages 1991–2001(Sources: IHD 2001; KHRP 2002)

1991	1992	1993	1994	1995	1996	1997	1998	1999	2000	2001
109	295	874	1,531	243	68	23	30	30		3

The Turkish Armed Forces preferred settlement of the evacuated population in urban entities, where the concentration of counter-insurgency units operated as a force-multiplier. The village evacuations did indeed effect a sizable demographic shift from rural areas (not under the control of the Turkish Armed Forces) to urban areas (relatively well controlled by Turkish security forces) as the people left (and fled) their villages and hamlets and made for the towns and cities. This population movement was not schemed as such, and resulted in huge numbers of displaced persons indefinitely housed in unprepared urban environments (Box 2.2). From a military perspective, this disregard of resettlement schemes was a logical and rational choice. Empirically, the case against resettlement is overwhelming. The schemed evacuation of villagers has been part of only one successful counter-insurgency campaign (that of the British in Malaya), and military experts warned that the success of resettlement in Malaya should be regarded as an aberration rather than replicable model (Marston 1979: 49).

Box 2.2 Schemes

The aim of the resettlement was military: environment contraction and deprivation of the guerrilla of its environment. Resettlement took the form of non-schemed, forced migration, creating resettlement *tracks* from rural to urban areas. Only with the involvement of civil authorities in 1994 did the idea of resettlement *schemes* enter the political agenda. Several plans were made to scheme the resettlement of rural populations in urban-type

82

settlements, both near cities and in the countryside, but these plans largely failed to materialize. Two prominent examples of these urban-type resettlement plans were the 1994 *toplu kondu* and *toplu ciflik* plans.

Developed by the Housing Development Administration of Turkey (Toplu Konut İdaresi Başkanlığı), the toplu kondu (collective shelter) project was designed as a hybrid of the shantytown type dwellings known as gece kondu (literally night shelters, implying that they are put up overnight, under cover of darkness), and the government housing program called *toplu konut* (collective housing). In the toplu kondu blocs the government would provide for a basic, one-floor shelter of 538 square feet built on a piece of land that varying in size between 2,100 and 4,300 square feet. Inhabitants were supposed to construct additional floors, extra rooms or workplaces according to their own needs and means. Several of these *toplu kondu* blocs, with a total of 8,000 shelters, were planned far away from the depopulated areas, in rural the areas near the economic growth-poles of Adana, Urfa, Divarbakır and Gaziantep. Another 2,000 shelters were planned in the proximity of several district towns in these areas. Turkey requested for a loan of \$50 million from the World Bank to prime the scheme. After initially favorable moves, however, the World Bank pulled out, for reasons that were never explained. The Turkish authorities did not decide to finance the schemes from their own funds (Meclis Arastırma Raporu 1997: 44).

A similar plan proposed by then Prime Minister Tansu Ciller envisioned the construction of large settlements with an average population of 1,000 inhabitants apiece. These settlements were referred to as toplu ciftlik modeli projesi (collective farm model projects), or simply toplu ciftlik (collective farms). Despite its name, the toplu ciflik plan was meant to resettle the population in the vicinity of urban areas. According to a government circular dated October 24, 1994, the resettled people would again be provided with shelters of 538 square feet, but now were also to be given access to agricultural land (50 acres of irrigated land or 120 of rain-fed land) (Genelge 1994/51). The plan was approved by the National Security Council on November 30, 1994 and officially announced by Tansu Ciller. In December of that year the government contacted the Social Development Fund of the European Council for support. Ciller requested \$278 million for the implementation of the project, but Turkey was soon compelled to abandon its application. The main reasons for the failure to raise funds-according to a Dutch diplomat, an anonymous source at the Dutch Ministry of Foreign Affairs, interviewed September 2, 2002—was the idea that Turkey was shifting the costs of village depopulation and destruction onto Europe. The scheme was considered the tail-end of a policy of forced migration, devised to keep the displaced permanently away from their former villages.

Although these two schemes were not implemented, a few projects incorporating ideas enclosed in the *toplu kondu* and *toplu çiftlik* projects have been realized—not, however, in the form of urban entities established in a rural environment (which is also a basic idea of the village-town project, discussed in Chapter 4), but as out-of-town developments near urban

centers. Examples are the construction of Beşyüzevler, near the city of Diyarbakır; 75nci Yıl Toplum Merkezi—Yalimerez Mahallesi, near the city of Van; Doğankent; near the provincial center of Hakkari; and Kandolar Mahallesi, Afet Evleri (literally, Kandolar Quarter, Disaster Houses), also known as 80 Evler (80 Houses), near the a district town of Ovacik in the province of Tunceli.

Beşyüzevler was constructed for the resettlement of displaced persons from Lice, a district north of Diyarbakır where most of the rural settlements were evacuated. The Doğankent and 75nci Yıl Toplum Merkezi projects were established for people from Hakkarı, in particular from settlements near the border with Iraq—*Doğankent* was intended for inhabitants of the Uzungeçit area, and many of the 75nci Yıl Toplum Merkezi inhabitants were resettled from Uzundere (a settlement not officially recognized as evacuated: following its actual evacuation in 1995, Uzundere was 'abolished' in 1998 and thus evaded formal listing) (HRW 2005: 14). 75nci Yıl Toplum Merkezi has about 300 houses, of 60–70 m² on 500 m² plots. Ovacik has prefab housing, for people from evacuated and destroyed rural settlements in the proximity of the district town itself.

Sources of income in these settlements are scarce. Most men remain unemployed and continue either to seek work as day laborers (e.g. most 75nci Yıl Toplum Merkezi men go into Van) or to roam the streets with barrows selling vegetables. Women make a small income knotting carpets, or are occupied in subsistence farming. With such poor prospects for daily survival in the settlement schemes, many people have left, or did not even move there in the first place (e.g. Uzungeçit evacuees did not settle in the Doğankent settlement scheme, but just headed straight for Van).

Such projects were not implemented on a large scale, for two major reasons. First, the plans for scheming resettlement came at the tail-end of displacement policies, only entering the political agenda after the greater part of the mass displacement had already taken place. Second, resettlement schemes are physical symbols that reveal the magnitude and gravity of internal displacement (a matter successive Turkish governments have been at pains to avoid), while resettlement tracks, on the other hand, render the displaced largely invisible.

The evacuation of villages was organized in the form of what I term *rural-to-urban resettlement tracks*, defined as (multiple) routes from rural to urban settlement entities along which people were forced to move (without support or assistance from authorities). Armed forces evacuated and destroyed villages, mapping out the direction of movement, which was basically from the countryside to cities. In the cities, the displaced were left to their own devices. Most of them found a place to stay and shelter, mainly through chain-migration and self-help. The chain-migration mechanism implied that the evacuated selected urban centers which had already been established as settlement destinations by

their relatives or *hemsehri* (people from the same place—village, district or region—of origin). The self-help implied that they would re-establish themselves in the urban entities through informal support networks, and without state assistance (or compensation for losses incurred during the eviction).

The extent of the actual change in the rural-urban environment of the war may be illustrated by the data presented by Matthew Kocher (2004), using population counts from to show the change in ethnic geography for the period 1990–1997, when the majority of evacuations took place. The war-affected region is determined using two methods: first, the area falling under the State of Emergency, OHAL (*Olağanüstü Hal*), legislation (thirteen provinces, at its peak); and second, the Kurdistan area, defined as those provinces with over 10 percent native Kurdish speakers according to the Turkish census of 1965 (in which the number of native Kurdish speakers was seriously undercounted)—twenty-one provinces.³⁸

In gross terms, shown in Table 2.4, Kocher's data reveal the rural population in the OHAL and the Kurdistan areas to have dropped by 11.9 and 10.3 percent respectively between 1990 and 1997, as against a general population growth in these areas for the same period of 14.0 and 12.8 percent. The urban populations increased drastically, by almost 45 and 40 percent. In Non-OHAL and in non-Kurdistan Turkey, the comparable figures show a decline in rural population by just 4.0 and 3.4 percent and an increase in the urban population by a little less than 21 and 20 percent. Defining the war-affected region by the two measures, OHAL and Kurdistan, does not show significant differences (and likewise for the non-OHAL compared with non-Kurdistan areas), whereas the differences between the war-affected area (however defined) and the rest of Turkey are obviously huge.³⁹

³⁸ The OHAL state of emergency area was created in 1983 (and the office of the Regional Governor of the region in 1987), maintaining military control in the Southeast after executive power was otherwise transferred back to the civilian authorities following the 1980 coup. Civilian rule was later returned to the area, albeit slowly and piecemeal, until the final lifting of OHAL law from the remaining four provinces and termination of the region in 2002. The OHAL organization was presented by the Turkish state as an administrative disaster management rather than counter-terrorist measure, established to deal with natural disasters and social unrest (like the US FEMA). A reestablishment of OHAL law continues to be mooted by politicians and the military (e.g. Korkut 2006).

³⁹ Although not officially reported, village evacuations also occurred outside of the OHAL area (HRW 2005: 16). This would seem largely to explain the Kurdistan non-OHAL figures, which approach those of the Kurdistan and OHAL areas, but do not

	(
Provinces	% ∆ Population 1990–1997	% A Rural Population 1990–1997	% ∆ Urban Population 1990–1997
OHAL (13)	14.0	-11.9	44.5
Non-OHAL (67)	11.0	-4.0	20.9
Kurdistan (21)	12.8	-10.3	39.8
Non-Kurdistan (59)	11.0	-3.4	19.9
Kurdistan Non-OHAL (8)	11.4	-8.3	34.3

Table 2.4 Population growth in OHAL and Kurdistan Provinces in Turkey (Source: Kocher 2004)

The same dramatic changes in the social geography of the OHAL and Kurdistan areas for the 1990–1997 period (as compared to the rest of Turkey), are revealed when the population changes are presented in relative (rural-to-urban) terms (Table 2.5). In 1990, the majority (approaching 55%) of the Kurdish population lived in rural areas, but by 1997 this proportion had dropped to under half (less than 45%).

Provinces	% Rural	% Rural	% ∆ Rural
	1990	1997	1990–1997
OHAL (13)	54.2	41.9	-14.0
NON-OHAL (67)	39.6	34.2	-5.4
Kurdistan (21)	53.9	42.9	-11.0
Non-Kurdistan (59)	38.2	33.2	-5.0
Kurdistan NON-OHAL (8)	53.7	44.1	-9.5

Table 2.5 Proportion of the population living in rural areas

 (Source: Kocher 2004)

The decline in the rural population) is serious (14% and 11% respectively as a proportion of the total populations of the OHAL and Kurdistan areas), and much greater than the trend for the rest of Turkey (around 5%). Clearly, however, many people continued to live in the countryside, which may lead to a questioning of the real extent of the rural 'depopulation'—doubts assuaged when the regional distribution of the depopulation is taken into consideration. This is best illustrated by looking at the *district* rather than *provincial* statistics (Table 2.6).

reach the same extent. The Kurdistan non-OHAL area, that is, specifies a partially war-affected region.

SOLDIERS AND SETTLEMENTS

District (listed by ascending order of population)	% ∆ Rural Population 1990–1997	District Center 1990–1997 Cum. ∆ Rural Population	% ∆ Urban Population 1990–1997	District Center 1990–1997 Cum. ∆ Urban Population
Kocaköy	-23.0	-2,567	19.3	819
Çüngüş	-20.4	-5,248	5.2	1,022
Hazro	-36.5	-11,058	-25.5	-1,029
Lice	-73.5	-37,101	-20.2	-3,378
Eğil	-1.0	-38,729	-7.2	-3,722
Hanı	4.0	-38,050	5.1	-3,194
Kulp	-56.4	-62,323	46.6	291
Dicle	-19.6	-68,322	140.4	7,891
Çermik	-1.7	-68,885	128.1	10,009
Çınar	-0.4	-69,048	56.3	15,684
Érgani	-4.8	-71,022	28.2	26,237
Silvan	-12.1	-77,105	22.8	39,894
Bismil	-15.1	-86,027	154.6	101,469
Province Center	48.2	-43,737	34.2	231,965
Province Total	-9.0	-43,737	38.6	231,965

Table 2.6 Cumulative population growth in Diyarbakır districts (Source: Kocher 2004)

When changes in the rural and urban population disaggregated to district level (aggregated population statistics for provinces in the Kurdistan region are listed in Table 2.7), the statistics show that while in Divarbakir province as a whole the rural population declined by some nine percent over the period in question, in about half the districts the reduction was at least double that, and as high as 73.5 percent in one district (Lice). Rural population numbers dropped dramatically in the districts of Lice, Kulp, Hazro, Kocaköy, Cüngüs, and Dicle, all of which had relatively high numbers of mountain villages. In Hazro and Lice the rural de-population coincided with an urban de-population. In Kulp on the other hand, the rural de-population coincided with urban population growth. According to information collected by oral interviews with people in Kulp, the growth of the urban population there was caused—at least in part—by the withdrawal of village-guards to the district center from its outlying villages (e.g. see case study of İslamköy, Chapter 6).

		Census Year			Census Year			Annual Growth	
Province	Total	1990 City	Village	Total	2000 City	Village	Total	Kate % City	Village
Ağrı	437,093	158,758	278,335	528,744	252,309	276,435	19.03	46.31	-0.68
Batman	344, 121	194,664	149,457	456,734	304,166	152,568	28.30	44.62	2.06
Bingöl	249,074	86,648	162,426	253,739	123,470	130,269	1.86	35.40	-22.06
Bitlis	330,115	144,029	186,086	388,678	219,511	169, 167	16.33	42.13	-9.53
Diyarbakır	1,096,447	595,440	501,007	1,362,708	817,692	545,016	21.73	31.71	8.42
Elazığ	498,225	274,045	224,180	569,616	364, 274	205,342	13.39	28.45	-8.77
Erzincan	299, 251	144, 144	155,107	316,841	172,206	144,635	5.71	17.78	-6.99
Gaziantep	1,010,396	738, 245	272, 151	1,285,249	1,009,126	276, 123	24.05	31.25	1.45
Hakkari	172,479	71,522	100,957	236,581	139,455	97, 126	31.59	66.76	-3.87
Malatya	704,359	369, 243	335,116	853,658	499,713	353,945	19.22	30.25	5.46
Mardin	558, 275	249,032	309,243	705,098	391,249	313,849	23.34	45.16	1.48
Siirt	243, 435	110, 221	133, 214	263,676	153,522	110,154	7.98	33.13	-19.00
Tunceli	133,584	50,799	82,785	93,584	54,476	39,108	-35.58	6.99	-74.97
Şırnak	262,006	125,264	136,742	353,197	211,328	141,869	29.86	52.28	3.68
Urfa	1,001,455	551,614	449,841	1,443,422	842, 129	601, 293	36.55	42.30	29.01
Van	637, 433	262,562	374,871	877,524	446,976	430,548	31.96	53.19	13.84

⁴⁰ The name of the *State Institute of Statistics*, DIE (Devlet İstatistik Enstitüsü) has been changed since these statistics were issued, to the Turkish Statistical Institute (Turkstat), TÜİK (Türkiye İstatistik Kurumu).

88

CHAPTER TWO

The net effect of the evacuation of rural settlements was an increased urbanization of the Southeast. In Diyarbakır, the urban population increased by 38.6 percent. And although the total population of the Southeast as a whole did not decline, the rate of increase did. Between 1985 and 1990, the annual population growth in the region was 3.49 percent, which fell to 2.43 in the period 1990–1997.⁴¹ Disaggregated to the level of provinces, it is again only the rate of population growth which declines, except for Tunceli where there is an absolute reduction of 35.6 percent for the province as a whole and 75 percent for the rural area (Table 2.8).

The dramatic effect of the evacuations on the human geography of the region may also be illustrated by data on economic losses, although it must be emphasized that reliable statistics are lacking and numbers are necessarily estimations. According to a rough and non-specified figure provided by David McDowall (2000: 440), agricultural losses for the region amounted to as much as \$350 million in the year 1994. The president of the Society of Agricultural Engineers (*Ziraat Mühendişler Odasi*) in Diyarbakır valued the loss of live-stock alone in the decade 1990–1999 at \$2.3 billion—in terms of meat production/consumption, Turkey went from a net exporting to a net importing country during this period (Tutkun 2002: 55). The sudden drop in animal husbandry and life-stock production was not only caused by the village evacuations, but also by a ban on the movement of animals to the summer grounds (*yayla yasağı*) which seriously affected production capacity.⁴²

Conclusions

The PKK developed within a student and urban environment (the founding members of the party met in Ankara as housemates, in university classes, and left-wing student and youth organizations) but its strategy was mainly based on building up forces in the countryside under the protection of a guerrilla army. In contrast to 'revolutionaries', who aim to take over the state in a moment of great change and fight in the center of power in order to conquer it (an institutional strategy), the PKK used an insurgency strategy, a spatial strategy

⁴¹ In 1985 the population of Southeast Anatolia was 4,346,947; in 1990, 5,159,464; and in 1997, 6,128,973 (DIE 1997).

⁴² The *yayla yasağı* are mountainside villages/hamlets and grazing areas, high up and away from the heat, but also, of course, in prime PKK territory.

L	Table 2.8 (City and villa; (S	ge population Source: Stat	and annual e	lage population and annual growth rate of population i (Source: State Institute of Statistics: DIE 1997)	Gip and village population and annual growth rate of population in the Southeast by province (Source: State Institute of Statistics: DIE 1997)	the Southeax	st by province	
			Census year	s year			Annual gı	Annual growth rate population	opulation
		1990			2000			0/0	
Province	Total	City	Village	Total	City	Village	Total	City	Village
General Total 56	56.473.035	33.656.275	22.816.760 67.803.927	67.803.927	44.006.274	23.797.653	18,28	26,81	4,21
Ağn	437.093	158.758	278.335	528.744	252.309	276.435	19,03	46,31	-0.68
Batman	344.121	194.664	149.457	456.734	304.166	152.568	28,30	44,62	2,06
Bingöl	249.074	86.648	162.426	253.739	123.470	130.269	1,86	35,40	-22,06
Bitlis	330.115	144.029	186.086	388.678	219.511	169.167	16,33	42,13	-9,53
Diyarbakır	1.096.447	595.440	501.007	1.362.708	817.692	545.016	21,73	31,71	8,42
Elaziğ (2)	498.225	274.045	224.180	569.616	364.274	205.342	13, 39	28,45	-8,77
Erzincan	299.251	144.144	155.107	316.841	172.206	144.635	5,71	17,78	-6,99
Gaziantep	1.010.396	738.245	272.151	1.285.249	1.009.126	276.123	24,05	31,25	1,45
Hakkari	172.479	71.522	100.957	236.581	139.455	97.126	31,59	66,76	$^{-3,87}$
Malatya	704.359	369.243	335,116	853.658	499.713	353.945	19,22	30,25	5,46
Mardin	558.275	249.032	309.243	705.098	391.249	313.849	23,34	45,16	1,48
Slirt	243.435	110.221	133.214	263.676	153.522	110.154	7,98	33,13	-19,00
Tunceli	133.584	50.799	82.785	93.584	54.476	39.108	-35,58	6,99	-74,97
Şırnak	262.006	125.264	136.742	353.197	211.328	141.869	29,86	52,28	3,68
Urfa	1.001.455	551.614	449.841	1.443.422	842.129	601.293	36,55	42,30	29,01
Van	637.433	262.562	374.871	877.524	446.976	430.548	31,96	53, 19	13,84

90

CHAPTER TWO

involving the gradual development of a counter-power and a counterstate, with a building up of forces where the State is weakest, i.e. the peripheral countryside. Initially, the Turkish armed forces contributed to the fulfillment of the PKK strategy, in particular as a consequence of the decision to defend larger villages and towns. By ignoring the smaller rural settlements, the Turkish armed forces created the space for the PKK to establish a guerrilla network throughout the Southeast. However, its dependence on this space is also a guerilla's weak point, and spatial deprivation the Achilles heel.

The 'field domination doctrine' announced by the General Staff in 1991 and systematically implemented from 1993 onwards changed the situation dramatically. The objective of the new doctrine was the destruction of the PKK environment, both by contraction (resettlement of the population) and penetration (deployment of special forces, applying the principles of a war of movement, and penetrating the spaces of the PKK, as well as drafting the civilian populations in PKK areas into the village guard system). At a tactical level, the resettlement and drafting policies both denied the guerrilla food, shelter, intelligence and recruits, and created kill-zones in the countryside. At a strategic level, the army engineered a new settlement pattern by accelerating ruralto-urban migration (under duress, by threat and intimidation and by burning houses and destroying villages), thereby forcing the guerrilla to choose between retreat or engagement in a confrontation with the state in urban entities (a tough environment for insurgents, but favorable for the state).

The main conclusion of this chapter is that the evacuation of thousands of small rural settlements in the countryside was not collateral damage or reprisal, but a constituent part of the field domination counter-insurgency strategy. The resettlement of the population was not openly declared, since this practice was outlawed in 1977 under the ratification of the 2nd Protocol Additional to the Geneva Conventions. However, high ranking military personnel openly hinted at a large scale evacuation of rural settlements and the concentration of the population in a few large settlements. A striking feature of the resettlement effected by the Turkish armed forces was the absence of any policy of resettlement schemes. The resettlement of villagers took the form of tracks, defined as pathways of forced migration from rural to urban entities (without any support or assistance from the authorities). This made resettlement in Turkey in the 1990s not only inherently cynical, but also externally invisible. The displaced Kurds dispersed and, in spatial terms, vanished.

CHAPTER THREE

SETTLING THE SOUTHEAST

THE RISE AND FALL OF A REHABILITATION DOCTRINE

Apart from the social and economic problems, the event of evacuated villages in East and Southeast Anatolia has created new opportunities and dynamics for the formation of new standards that can accomplish a new rural settlement pattern; for the transition from dispersed and unsuitable settlement units towards settlements units of sustainable size and potentials.

Oğuz Oyan (et al.)

The millions of displaced people (...) are nothing but refugees of an unacknowledged war. And we are condoning it by looking away. Why? Because we're told that it's being done for the sake of the greater common good. That it's being done in the name of progress, in the name of national interest. Therefore gladly, unquestioningly, almost gratefully, we believe what we're told. We believe that it benefits us to believe. Arundhati Rov¹

Introduction

The military authorities, and not the civil authorities, controlled the evacuated territory in southeast Turkey in the 1990s. Things had gone so far that on several occasions top-level politicians were refused access to areas where resettlement operations had been carried out. The military prevented Prime Minister Tansu Çiller from visiting Lice in October 1993, and Deputy Prime Minister Murat Karayalçin from visiting Hozat in October 1994, while in 1997, Hüseyin Yıldız, a member of the Parliamentary Commission on Migration, was prevented by the Governor of Mardın and the chief of police from going to Çınarönü. Nevertheless, civil authorities did gradually become involved in the issue of resettlement. In 1997, the Commission on Internal Migration, headed by Haşim Haşimi, Diyarbakir MP for the Welfare Party, RP (*Refah Partisi*), put the nightmare of the army's resettlement policy squarely on record (HRW 2002). The Commission was initially established to

¹ Oyan et al. 2001: p7 and Roy 1999.

CHAPTER THREE

deal with the effects of migration to the cities, but extended its terms of reference, studied the evacuation of villages, and advised an unconditional and voluntary village return (Meclis Araştırma Komisyonu 1997).²

The issue of village return had entered the political agenda already in 1995, when a coalition government of the True Path Party, DYP (Doğru Yol Partisi) and the Republican People's Party, CHP (Cumhuriyet Halk Partisi) proposed a return-to-village program in the context of the Southeast Restoration Project, GAP (Güneydoğu Onarım Projesi). Not much information is available about this program, although it was reportedly a blueprint for the organization of a gradual return to those evacuated villages where security could be provided. Apparently, in order to mitigate the economic burden in reconstructed villages, the program was to provide funds to support traditional agrarian occupations, such as bee keeping and animal husbandry for men, and carpet weaving for women. The proposed program was not exactly trail-blazing, but from a political perspective it was significant, most especially in that it involved the idea that villages which had been evacuated and destroyed had to be eligible for return (an idea opposed by the military and governors in the region, who claimed that a re-habitation of evacuated villages would create a security risk). In 1997 the leader of the Motherland Party, ANAP (Anavatan Partisi) and the then prime minister, Mesut Yilmaz, also announced that his government would support the return of evacuated populations to their villages. Again, return was made conditional on the ability of the army to provide security, but the implicit, and fundamental, purport was that the evacuation of

94

² The establishment of the Commission should be seen partly as the result of international pressure, but also in the context of domestic politics, set against the ongoing tensions between the military and civic authorities in general and the government of the day in particular. Heading the government as the major coalition partner when the Commission was set up, the Welfare Party had a significant conservative Kurdish franchise. It was also the first Islamic party to form a government in the history of the Republic of Turkey, and as such, was in constant conflict with the army during its short spell in office after winning the 1996 election. The ideological clash between the Kemalist armed forces and the Islamicist politicians was negotiated through political maneuvers and meetings of the military-civil executive body, the MGK. Finally, the Welfare Party was forced out of power in the 'post-modern' coup of 1997, its leader, (ex-)Prime Minister Necmettin Erbakan, served a life ban from politics, and the party formally outlawed in 1998—after which it re-emerged as the Virtue Party (*Fazilet Partisl*), but having already lost the leadership role in Islamic politics in Turkey to Tayip Erdoğan's AKP.

the countryside was an anomaly, and return inescapable. And again, nothing happened.

This chapter will discuss the most recent plans for the development of a framework in which return was supposed to take place, namely the village-town (*koy-kent*) and the center-village (*merkez-koy*) models. These plans will be discussed from an institutional perspective, as attempts to reorganize rural space in the conflict areas. The argument is that different state institutions have different spatial strategies, i.e. they think differently about the organization of rural space.

Institutional thinking

We have defined the state as a set of interconnected institutions concerned with the administration and control of a geographically determined population and backed by the capacity to use force to implement its policies (Chapter 1). Like any other type of institution, state institutions produce and maintain ideas, an issue elaborated upon by Mary Douglas in her book, 'How Institutions Think' (Douglas 1986). Of course, as Douglas freely admits, institutions do not really thinkrather, it is people in the institution who do the thinking (and develop and maintain ideas), and it would, therefore, be more correct to talk about institutional thinking (of social actors) (see Douglas 1989). Drawing primarily upon the work of Emile Durkheim and Ludwik Fleck, Douglas explains the social origins of individual thought (i.e. that it is constituted within collective practices, referred to as *institutions*). Institutions do not only produce and maintain ideas, but in pursuit of these ideas also enable people to act collectively (Becker 1999). In other words, institutions lead people to work in particular ways in order to materialize ideas, conceptions that are themselves importantly institutional in origin. The idea of 'working-concepts' synthesizes the notions of (institutional) thinking and doing. Such working-concepts are nothing more than practical applications of institutional thinking, guiding people in their day-to-day actions and the collective nature of their endeavors.

At its broadest, the institutional thinking of the Turkish Armed Forces in respect of the PKK was to view it as an enemy to be defeated, by whatever means, which came to be crystallized as the doctrine of field domination. The working concept related to this doctrine to guide

CHAPTER THREE

actions on the ground was (and indeed, still is) that of *draft or destroy*, which involved both a low-level militarization (turning villagers into paramilitaries) and evacuation of the countryside (turning villagers into displaced persons). This chapter will argue that the institutional thinking of civil institutions may be grouped under the general heading of a *rehabilitation doctrine*. This doctrine was linked to the working concepts of *village-town* and *center-village*, which were based on the idea that rural space has to be reorganized by means of horizontal and vertical integration (of places and people into the spatial, economic, social, and cultural landscapes of the nation-state). It will be argued that the materialization of ideas in the working concepts of field domination on the one hand and village-town and center-village on the other, and the strain between these two, very different concepts, resulted in a failure of the rehabilitation doctrine.

Note on sources

A number of methods were used for the collection of data for the study of the rehabilitation doctrine, and specifically, the village-town and center-village models. These included formal and informal interviews, field trips, and the study of reports and secondary literature. Unpublished documents form the basis of the study of, in particular, the center-village model and the East and Southeast Anatolia Return to Village and Rehabilitation Project Sub-Regional Development Plan (Doğu ve Güneydoğu Anadolu Bölgesi Köye Dönüş ve Rehabilitasyon Projesi Alt Bölge Gelişme Plan)—henceforth the Village Return and Rehabilitation Development Plan. This plan is certainly the most important such document to be considered here.

The research for the Village Return and Rehabilitation Development Plan was coordinated by GAP and guided by a steering committee composed of the Minister of Internal Affairs, the (twelve) governors of the war affected provinces, the State Planning Organization, DPT (*Devlet Planlama Teşkilatı*) and the General Directorate of Rural Services, KHGM (*Köy Hizmetleri Genel Müdürlüğü*). Research was supervised by and written under the auspices of Prof. Dr. Oğuz Oyan and Prof. Dr. Melih Ersoy. At the time of the study, Oğuz Oyan was president of the Turkish Social Sciences Association, TSBD (*Türk Sosyal Bilimler Derneği*) and vice-president of the Republican People's Party, CHP (he was elected to Parliament as a CHP MP in 2002); Prof. Dr. Melih Ersoy was professor at the Department of Urban and Regional Planning, Faculty of Architecture, Middle East Technical University, ODTÜ (*Orta Doğu Teknik Üniversitesi*), in Ankara.

Under the supervision of Oyan and Ersoy interviews were carried out with governors, deputy-governors, district officers and mayors, and 'focus group' interviews organized. Focus group interviews are based on facilitated discussions with a group of individuals selected because they are believed to be representative of some category-in this case, displaced persons. The method is centrally concerned with understanding attitudes rather than measuring them. It approaches attitudes and priorities tangentially by allowing respondents to talk freely (Greenbauw 1998). Focus group interviews were carried out in 297 villages in eleven of the war-affected provinces (Batman, Bingöl, Diyarbakır, Elazığ, Hakkari, Mardin, Mus, Siirt, Şırnak, Tunceli, and Van), involving 1,097 people (most of them displaced villagers). The villages were selected from three different lists provided by national, regional and provincial authorities (the Government, GAP and governors), nominated as potential locations either for concentrated settlements or for the provision of center functions (serving the surrounding, evecuated settlements).

Essentially, the Village Return and Rehabilitation Development Plan is constituted by twelve volumes, one per (war-affected) province (the eleven provinces where focus group interviews were carried out, plus Bitlis). Each volume, of 100 to120 pages, contains four parts. The first part, the Definition and Scope of the Return to Village and Rehabilitation Sub-Region Plan (Köye Dönüş ve Rehabilitasyon Alt Bölge Planının Tanımı ve Kapsami), is repeated in each volume and sets out the conceptual framework. The second part, Planning Organization and Focus Group Activities (Planlama Çalışmasının Yöntemi ve Odak Grup Çalışmaları), gives the results of the focus group interviews, including quantitative information on pre- and post-migration work and income, and qualitative information in the form of opinions concerning the return-to-village process, the support expected from the authorities, and ideas about a future, post-return reality. The third part, 'A Sub-Regional Development Plan' (Alt Bölge Gelişme Planı Yöntemi ve Raporu), is the most extensive (covering almost half of each report), and comprises a feasibility study which assesses the local socio-economic, agricultural, geological, and climatologic variables. The fourth and final part is an investment action plan. Parallel to the twelve provincial volumes, a Summary for

CHAPTER THREE

Administrators (*Yönetici Özeti*) was prepared for each province, serving, in effect, as proposals for pilot projects (Oyan et al. 2001b, c, d, e, f, g, h, i, j, k, l, m). These pilots include an assessment of development potentials, an action plan and a budget, mainly for road construction, the supply of drinking water and electricity, and the construction of boarding schools for children, and Turkish language and handicrafts education centers for Kurdish women.

There are other related, and unpublished, documents, such as the Return-to-Village and Rehabilitation Project (*Köye Dönüş ve Rehabilitasyon Projesi*) (GAP 2000) and the Return-to-Village and Rehabilitation Project, Return-to-Village Urgent Action Plan (*Köye Dönüş ve Rehabilitasyon Projesi*, *Köye Dönüş için acil uygulama Programi*) (Office of the Prime Minister n.d.). In the document produced by GAP, the concept of return and rehabilitation is discussed abstractly, as a rural development strategy supposedly contributing to a *balanced distribution of the population* and the establishment of center-villages. The document prepared by the Prime Minister's Office is merely an incomplete list of villages where return had allegedly taken place, but lacking any details. Discussion here of the projected return to and rehabilitation of the evacuated rural settlements therefore relies on the Village Return and Rehabilitation Development Plan.

The village-town model

General backgrounds

The village-town model entered the political agenda with the rise to power of the senior politician Bülent Ecevit in 1999, and was dropped again after his fall in 2003. For the greater part of his long political life (he was first elected to Parliament in 1957), Ecevit had thought that the village-town model could change the future of Turkey. The model comprised a reorganization of rural space by means of a simultaneous horizontal and vertical integration of rural settlements. The vertical (administrative) integration of rural settlements aimed to establish the state as a stable center. The horizontal integration was supposed to turn self-contained villages, under the influence of superstition and conservatism, into an integrated part of the nation-state, loyal to the principles of Atatürk and engendering close cooperation with the state (see Chapter 4 for a further discussion of the model). Simply, it was considered that spatial integration would provide a common basis for political and social life.

Bülent Ecevit had gained power three times in the government carousel of the 1970s—for about ten months in 1974, one month in 1977 and eleven months in 1978—and preparations to implement the village-town model had finally materialized in 1978 with two pilot projects in Van and Urfa (both provinces in the Kurdistan region in Turkey). The projects were terminated with the fall of his government in 1979, however, and one year later, after the 1980 military coup, it seemed this would be the fate of Ecevit's political career also, as he was banned from politics (along with the prominent leaders of other political parties). Yet, within a few years, he had returned, founding a new party, the Democratic Left Party, DSP (*Demokrat Sol Partisi*). Initially, the party was headed by his wife, Rahşan, but eventually the military backed off and the 'generation of the 1970s' returned into politics, among them Ecevit The DSP, tightly organized by husband and wife, played a rather insignificant role in politics throughout the 1990s.

An expeditious, albeit short-lived, comeback started when Ecevit was asked to form a caretaker government, which took office on January 11, 1999. Later that year, after the May 28 elections, the DSP became the biggest party in Parliament, mainly as a result of voter aversion to the parties then in power and what may be called 'the Öcalanbonus'-on February 16, 1999 prime minister Bulent Ecevit startled the country with the news that the Kurdish rebel leader Abdullah Öcalan had been captured in Kenya the day before in a joint operation between the U.S. Central Intelligence Agency, the CIA, and the Turkish National Intelligence Agency, MIT (Milli İstihbarat Teşkilatı) and flown to Turkey.³ Following his election victory, Bülent Ecevit formed a coalition government-his leftist-nationalist DSP being joined by the right-wing nationalist National Action Party, MHP (Millivetci Hareket Partisi), and the conservative-liberal Motherland Party, ANAP (Anavatan Partisi)—and on June 4, 1999, presented his government's program. In this presentation, he referred the government's intention to establish village-towns (without using the term as such), and associated this with a return to the villages in the Southeast (Ecevit informed Parliament that his government would establish coordination and cooperation between

³ Allegedly, Turkish special service agents captured the PKK leader after his cell phone call locations had been tracked by U.S., British, and Israeli intelligence agents.

rural settlements located in close proximity and accelerate the process of village return).⁴

The Çavdar-Mesudiye and Dorutay-Özalp Projects

In a letter to the Prime Minister dated January 5, 2000, the Hürrivet journalist Oktay Eksi, a confidant of Ecevit, proposed his hometown of Mesudive as a suitable site to accommodate a village-town pilot project. Mesudiye is a rather inward, high altitude and not easily accessible town in the north of Turkey. Located in the province of Ordu, the district of Mesudive is administratively dependent provincial capital, the town of Ordu on the Black Sea coast (although the inhabitants of Mesudive consider themselves 'inner Anatolians'). A single road connects Mesudive with Ordu, meandering along and high above ravines as it passes through the mountains. The 120-kilometer distance can be completed in three hours by an experienced driver. On a development index of district towns in Turkey, Mesudive occupies place 632 out of 858 (Anonymous 2000: 4). Measured in terms of per capita income, Mesudiye was placed 575 out of Turkey's 918 districts (Ovan et al. 2001a: 91-5).⁵ This was explained by Mesudive's rural character-in Turkey the rural population was about 40 percent, but in Mesudiye it was about 80 percent (Eksi 2001: 4). The mountains accommodated militants of the Liberation Army of Turkish Workers and Peasants, TİKKO (Türkiye İşçi Köylü Kurtuluş Ordusu), the armed wing of one of Turkey's illegal communist parties.

Bülent Ecevit gave a positive response to his confidant on June 12, 2000, and a feasibility study was prepared just two weeks later. This feasibility study, into the construction of a village-town in Mesudiye, grouped the rural settlements in the district into nine clusters, which was later reduced to eight.⁶ The Çavdar cluster of nine rural settlements

100

⁴ The village cooperation and coordination plan announced in the coalition program was intended to make urban opportunities and possibilities available at village level. It was also intended to speed up return-to-village by those who had been forced to leave their homes as a consequence of terrorism: Birbirine yakın köyler arasında işbirliği ve eşgüdüm sağlanarak, altyapı hizmetlerinin ve sosyal hizmetlerin tüm köylülere daha düşük maliyetle ulaşması gerçekleşecek ve böylece köylüler kentlerdeki olanaklara yerlerinden olmaksızın kavuşabileceklerdir. Terör nedeniyle yerlerini terketmek zorunda kalmış yurtlaşlarımızın köye dönüş olanakları da hızlandırılacaktır.'

⁵ In 1996, average per-capita income was \$3,021 in Turkey as a whole, \$1,543 in Ordu province and \$897 in the Mesudiye district.

⁶ These were: Arıkmusa-Güneyce (ten rural settlements), Bayırköy-Mahmudiye

was chosen as the site of the first village-town, partly because it was said to be the least developed of the eight clusters, but also because its inhabitants tended to religious conservatism. The planned transition of the sub-district's economy from agrarian to agro-industrial, and concomitant increase of prosperity, it was anticipated, would lead these people to disassociate themselves from their religious conservatism (in a manner similar to that in which a transformation of the Southeast was supposed to disengage people from their 'tribal'—read *Kurdish*—identity). The population of the Çavdar cluster was put at 3,023, although it was acknowledged that the actual population was rather elastic (the summer population being double that of the winter—many people in the area had left to Istanbul and Germany, using the district as their summer resort (TKV 2000: 9, 20).⁷

The village-town plan did not come cheap. Construction of roads was a key component of the Çavdar project and accounted for the bulk of the costs, which were estimated at \$10 million (the amount assumed as the average cost of a village-town project).⁸ In earlier times, a rude calculation had led to the estimation that the clustering of all rural settlements in Turkey would require a total of some 5,000 village-towns at a cost of \$50 billion (Bulguç 1976). Given the financial resources at the disposal of the Ecevit government, his expansive vision would remain an expensive dream without outside investment, so a loan was applied for from the World Bank.

The World Bank gave a positive response and released credit to the tune of \$300 million on November 28, 2002.⁹ Half of the loan was to be expended on improving the rural infrastructure—specifically, the roads and highways—with the other half to be invested in the improvement of social services, such as development of the education sector and income generating activities (World Bank 2002: 1). At an average of \$10 million per project, the World Bank credit would allow the

⁽eleven rural settlements), Çavdar (nine rural settlements), Mesudiye (eight rural settlements), Topçam (seven rural settlements), Üçyol (six rural settlements), Yeşilçe (six rural settlements), and Yukarı Gökçe (eight rural settlements) (Anonymous 2000: 4; Basa and Eksi 2002: 4).

⁷ The 3,023 figure was made up from: Çavdar 2,168 inhabitants, Esatlı 130, Türkköyü 74, Kıslacık 71, Çardaklı 161, Göçbeyi 134, Dayılı 166 and Yuvalı 119.

⁸ (Anonymous) coordinator of village-town projects at the Office of the Prime Minister, 10.10.2002 (personal communication).

⁹ The Mesudiye pilot project had been ceremonially initiated on September 2, 2000; its 'opening' ceremony on October 27, 2001 was attended by Prime Minister Ecevit and the representative of the World Bank in Turkey, Ajay Chhiber.

establishment of thirty village-towns, and with the loan being planned to be released in equal amounts over a period of three years, ten projects a vear were envisaged, starting in 2003. This posed a serious problem for the government, since it said it had received 250 applications from those wishing to replicate the Cavdar-Mesudiye village-town experience.

The World Bank released the first installment of the loan on November 28, 2002, but by that time early elections had already resulted in the fall of the Ecevit government-his party was decimated, failing to pass the ten percent threshold and deprived of parliamentary representation (even in Mesudive, the DSP only received a few votes). One of the first decisions of the new government formed by the conservative-Islamic Party of Justice and Development, AKP (Adalet ve Kalkınma Partisi or AK Parti), which had won a landslide victory, was to end the village-town plan and to return the \$300 million loan to the World Bank.¹⁰

The new government also left the model project in Mesudive-Cavdar to its own devices, but in truth, the model project was already in decay shortly after its opening. Although road construction was a key component, road connections in the Mesudive-Cavdar village-town remained poor and construction was abandoned after the ceremonial opening of the project. In Türkköy, one of the villages within the Mesudiye-Çavdar village-town, a brand-new school was built, but remained empty, as did the library, cultural center, and health clinic. The village-town sporting complex, where the small stadium had been used for the opening ceremony of the village-town, and which offered football, basketball, and volleyball facilities, also went unused and had weeds growing rank in the playing fields just a year after the opening ceremony.¹¹ To stimulate economic activities, a Village-town Forest Products Factory (Köy-kent Orman Ürünleri Fabrikası) was opened in 2001, but by 2002 only two of the original fifteen workers were still employed there and in 2003 the factory was closed. There had been problems with maintenance of machinery from the start due to a lack of qualified personnel. Furthermore, the accessibility and transport problems meant that the factory was unable to find a market for its products.¹²

102

¹⁰ An 'agricultural town' project was announced, which did not aim at the development of a village group, as in the village-town project, but at the unification of several rural settlements into new villages, to be constructed in 'packages' of 100, 200, or 300 houses. A location in Batman was selected as a pilot, but no action followed.

¹¹ Throughout a journey there (October 3–5, 2002), I did not see more then ten people—it looked like a ghost town. 12 The fact

The factory produced furniture, including school-desks, and at the time of my stay,

The Office of the Prime Minister, in consultation with the World Bank, planned one other village-town project in addition to Mesudiye-Çavdar, in Dorutay, a sub-district town in Van-Özalp. The province of Van is located in the east of Turkey, on the border with Iran, and is divided today into twelve districts (including Özalp) with a further ten sub-districts (including Dorutay) containing 576 villages and 401 hamlets. The population of the province is 772,132 (see Table 3.1).

District	Sub-district	Village	Hamlet	Population
Van Central District	2	90	34	288,794
Bahçesaray	_	19	43	17,415
Başkale	1	63	61	49,676
Çaldıran	_	64	27	48,155
Çatak	1	26	90	21,034
Édremit	_	12	1	15,696
Erciş	2	85	39	145,229
Gevaş	_	4	30	29,629
Gürpinar	3	71	81	37,797
Muradiye	—	39	11	44,287
Özalp	1	52	20	54,143
Saray	_	23	11	20,277
Total	10	576	401	772,132

 Table 3.1 Districts and number of sub-districts, villages and hamlets in Van (Source: Van Varliliği 2006)

The district of Özalp is located in the east of the province close to the border with Iran, with which it has a road and railway links. It received its district (*ilçe*) status in 1948, although the town is said to have been founded as an administrative center in 1869, under the name of Mahmudiye. Allegedly, it was renamed *Kazımpaşa* in 1932, after Kazım Paşa (General Kazım), one of the heroes of the War of Independence and who became president of the Parliament in the early 1930s. After the Surname Law of 1934 (which introduced surnames to the republic, not an Ottoman tradition), Kazım Paşa chose the surname *Özalp* (meaning *Real Hero*), and this eventuated in the renaming of the town, in

the workers had just finished picnic-sets with an inscription of the Şişli municipality of Istanbul. These picnic sets were not going to be transported to Şişli, the richest district of Turkey, however. The mayor of Şişli, Mustafa Sarıgül, at the time member of Bülent Ecevit's party, the DSP, had placed an order to support the village-town factory and donated the sets to the Mesudiye municipality, which simply piled them up.

1937. Although the places Mahmudiye and Kazımpaşa were identical, Özalp is different. Together with the change of name from Kazımpaşa to Özalp, the administrative center was moved inwards, away from the border, to a new location, the village Kargalı, which today is a neighborhood of Özalp (Mahmudiye/Kazımpaşa are identical to the settlement now named *Saray*). The rationale behind the movement of the administrative center was a reorganization of space for reasons of security. It followed a land exchange and border adjustment agreed between Turkey and Iran. The exchange of territory between Iran and Turkey was intended to give both countries better access to the Ağri Mountains, the scene of a Kurdish uprising. Had it not been moved, the administrative center, Kazımpaşa, would have become a bordertown, which was deemed a security risk (Özgen 2004: 5–7).

Dorutay is the only settlement with the status of a sub-district in Özalp and was considered as the center of a village-town project in 1978 as well as in the period 1999-2002. A particular feature of the sub-district is the presence of two 'Turkish' villages, Dönerdere and Emek. The inhabitants of these two villages originate from the village Uzungöl in the Caykara district in Trabzon province. Their settlement history dates back to 1961, when then Prime-Minister, İsmet İnönü, and Finance Minister, Ferit Melen, who originated from Van, visited the Caykara district after it had been hit by flooding. The decision was taken to permanently evacuate the inundated area and resettle the population hundreds of kilometers to the east, in Van-Özalp, which had plenty of uncultivated and productive land. The Dönerdere village was established with the construction of 85 houses and Emek village with the construction of 15 houses, a total of 100 houses for the settlement of 400 people. Dönerdere and Emek were supposed to function as *hearths*, a concept involving the establishment of ethnic Turk settlers in ethnically non-Turk areas, intended to contribute to a modernization of agriculture and the spread of 'Turkish' culture 'from within' (ethnic Turk settlers were established in Diyarbakir province in the 1930s for the same reason, an issue discussed in Chapters 5 and 6). Turkey and World Bank agreed upon the implementation a village-town project in Dorutay in the Özalp district of the Van province, and preparations for the establishment of a village-town of Dorutay-Özalp were initiated in 2001, leading to road construction and the establishment of a new school and village-hall. However, the project was abandoned after the rise to power of the AKP, and with it the efforts to cluster the settlements as a village-town, integrating the participating settlements and people into the national economy, administration, and culture.

Organization

The implementation of the pilot in Mesudiye-Çavdar was organized by the Office of the Prime Minister, illustrating the importance attached to it by Prime Minister Bülent Ecevit, and its continuation was to be overseen by a Project Management Unit (PMU), to be established under the authority of the General Directorate for Rural Services, KHGM (*Köy Hizmetleri Genel Müdürlüğü*). The PMU, it was intended, would be headed by a director and staffed by a small number of project consultants, who would assist the PMU director in day-to-day management. The unit would make the budgetary estimates, monitor the implementation and progress of the project, provide quarterly implementation reports and activity plans and disseminate project results.

The KHGM fell under authority of the Office of the Prime Minister, its remit and organization specified in Law 3202 passed on May 9, 1985, which made it responsible for the mapping, maintenance and development of road infrastructure, the maintenance and development of clean and sufficient water supplies and the construction of waste water facilities, and the installation of electricity. The Directorate was also made responsible for the execution of resettlement policies (mainly the preparatory infrastructure work). The director of the KHGM was also given the task of establishing cooperation and coordination between institutions in the public sector for the enforcement of national security policies and development plans. Historically, the KHGM office was the continuation of the General Directorate for Settlement (İskan Umum Müdürlüğü) and the General Directorate for Land and Settlement Works (Toprak ve İskan İşleri Genel Müdürlüğü), which was responsible for the implementation of the Settlement Act 2510 of 1934 (discussed in Chapter 6).13

Although the KHGM PMU was in charge of the village-town projects in Turkey as a whole, in the resettlement zones in the Southeast it was the military which was in control. As a general rule, the military did not support the implementation of village-town projects in areas containing

¹³ The KHGM, with its many provincial departments, experience in village works and resettlement, and responsibilities for the coordination of the village-town projects, was later abolished (on January 13, 2005), by the AKP government under Tayyip Erdoğan: the maintenance and development of infrastructure was transferred to the provincial authorities, while settlement issues were considered of national interest and transferred to the Ministry of Public Works and Settlement. In 2002, the period under current discussion, the KHGM was in the middle of negotiations with the World Bank regarding the establishment of a PMU and the implementation of village-town projects.

or near to evacuated settlements, and there are strong indications that the military had their reservations against the village-town as a viable model for development of the Southeast in general. Anyway, the military simply rejected any spatial approach aiming at a reconstruction, even partial, of the evacuated settlements and a return of the civilian population. The military favored concentrated settlements. In fact, the Turkish Armed Forces had been actively involved in the construction of a compact settlement in the area (between the villages of Yalınca, Sıcaksu, Akdoğu and Kılıçtutan). The foundations of this project had been laid by the commander of the 2nd Army in 2000, but the project was aborted in the summer of 2001 after army units were withdrawn from the area (Arisoy 2002: 94).

A former commander of the Artillery Battalion of 61st Internal Security Brigade in Van was plainly negative about the Özalp-Dorutay village-town project, concluding that the village-towns were expensive but ineffective. The village-town Dorutay had not initiated social-cultural change in the area, the officer remarked, and people were 'adverse' ('*tep-kisel*') to the State, as shown by their majority vote in the 2002 elections for DEHAP, the main Kurdish party at the time (Arisoy 2002: 97–9). Indeed, when village-town project of Özalp-Dorutay was abandoned in 2002 after Bülent Ecevit fell from office and the village-town program discontinued, many villagers believed that the reason for the policy change was local, because they had given their votes to DEHAP.

¹⁴ The Democratic People's Party, DEHAP (Demokratik Halk Partisi) was a left-of-center party advocating (Kurdish) civil rights formed in 1997 following a serial opening and banning of Kurdish/civil rights parties through the 1990s: the People's Labor Party, HEP (Halkin Emek Partisi), 1990-93; Democracy Party, DEP (Demokrasi Partisi), 1993-94; and then the People's Democratic Party, HADEP (Halkin Demokrasi Partisi). This history of Kurdish/civil rights political parties was initiated in 1990 by a break of Kurdish MPs from the then Social Democrat Populist Party, SHP (Sosyal Demokrat Halkçi Parti)—which then emerged as the Social Democrat People's Party, also SHP (Sosyaldemokrat Halk Partisi) and became junior partner to the Demirel-Ciler governments; the history was defined by the conflation of the Kurdish/civil rights parties with the PKK in the eyes of the Turkish establishment, which led to the (military instigated, constitutionally declared) bans on the HEP, DEP and later HADEP. In the 2002 election, DEHAP managed to poll over 6% of the national vote, but which was insufficient to take it past the 10% threshold for parliamentary representation. It did, however, continue its predecessors' successes in achieving considerable political power at municipal level throughout the Southeast, and beyond. In 2005, DEHAP was finally merged into the Democratic Society Party, DTP (Demokratik Halk Partisi), founded by Leyla Zana after her release from prison along with three other former DEP MPs who been jailed for alleged treason and PKK membership a decade previously (Leyla Zana had dramatically proclaimed her Kurdish identity, in Kurdish, at her swearing in ceremony as an SHP MP in 1991).

Although the Özalp-Dorutay village-town project was not in a waraffected area, the civil authorities did envisage village-town projects in evacuated areas, and in this they not only faced opposition from the military: the World Bank opposed the implementation of village-town projects as *village return* projects, and consequently wanted exclusion of the evacuated areas from the area of implementation of the project to which it was lending its name and money. The vice-president of the KHGM stated that 'international organizations' (he referred to the London-based Kurdish Human Rights Project in particular) were pressurizing the World Bank to withhold support for implementation of the village-town projects insofar as they were to be used as village return projects, even though, the vice-president emphasized, the villagetowns did not aim at a spatial concentration of population, but local development. Pressure from international non-governmental organizations was confirmed by the World Bank.¹⁵ Not only the KHRP, but also organizations such as Human Rights Watch urged the World Bank to withhold support for village-town projects in the Southeast (on the basis of an inconsistency with the UN Guiding Principles on Internal Displacement and the rights of internally displaced communities) (HRW 2002: 8; KHRP 2002: 106).

The World Bank had assessed the village-town model as a rural development tool (World Bank project information file).¹⁶ The villagetowns were supposed to improve infrastructure services, social services, and support income-generating activities, thereby contributing towards rural development in Turkey. The 'working concept' that guided the work on the ground was mainly construction (of roads and education/ administrative facilities). In the Southeast however, the main work to be done was the complete construction of new rural settlements. Ecevit's government had thought that the village-town model could create the conditions for a re-population of evacuated areas in the Southeast, forging national and territorial integration in a region badly affected, sometimes devastated, by insurgency and counter-insurgency: there were serious doubts whether such a program would be in accordance with UN standards. Furthermore, the domain of conflict-induced resettlement falls under the province of the United Nation High Commissioner for Refugees UNHCR, which had no presence in Turkey. The World Bank

¹⁵ Sudipto Sarkar, August 13, 2002 (personal communication).

¹⁶ This project information was originally available on the World Bank Internet site, at www.worldbank.org, but it has since been removed.

CHAPTER THREE

covers only development-induced resettlement (Cernea and McDowell 2000; Muggah 2003a; Voutira and Harrell-Bond 2000: 57). The absence of the UNHCR and concern with violating the UN Guiding Principles on Internal Displacement thus led to the decision by the World Bank not to become involved in projects the areas where the standard (World Bank) working practice of infrastructure construction was not valid, i.e. in the evacuated zones of the war-affected areas.

The center-village model

Appreciative of the special situation in the Southeast, which fell outside the scope of the World Bank project, Bülent Ecevit announced the exclusion of the conflict areas from the village-town approach at the initiation of the Çavdar village-town at September 2, 2000. He announced that in 'regions distant from the border in Southeast and East Anatolia' they were 'going down the route of Village-Townships,' but that in 'Southeast and East Anatolia, as a consequence of terrorist actions in recent years, many of our villagers have had to leave their homes. If they return now, they may encounter the curse of terrorism once again. Their economy will not easily be re-established. For that reason, in border areas, necessarily, we are going down the route of central villages' (HRW 2002: 33).

Ecevit gave GAP the assignment of making a study into the most appropriate framework for organizing settlement in the Southeast. Field research for the study was carried out between the February 19, and March 1, 2001. The master plan resulting from this study starts opened with the acknowledgement that the evacuation of villages and the displacement of people had inflicted great pains and sorrows on those involved, but that the forced evacuation had to be considered an opportunity for the creation of something new. Therefore, a plan for reconstructing the region should not be concerned merely with 'return', but with the creation of the conditions in which the 'forced migrants' could become more productive, both for themselves and for 'their country'. The evacuation is regarded as an opportunity for the development of a new settlement structure that is more 'rational' and 'vital'.¹⁷ Dispersed and unproductive settlement units were to be

108

¹⁷ The full (Turkish) text runs as follows: 'Doğu ve Güneydoğu Anadolu Bölgesi Köye Dönüş ve Rehabilitasyon Projesi Alt Bölge Gelişme Planı'' projesinin amacı, istemsiz

changed into settlements units of sufficient size and potential (Oyan et al. 2001a: 1).

In this narrative, the evacuation and destruction of rural settlements and the displacement of their inhabitants was transformed from an *act* of involuntary exclusion—both geographic exclusion and exclusion from social and economic networks—into a *context* that provided opportunities for the creation of something new. The aim of the plan was neither the restoration of property nor reparation of possessions of those whose houses and assets had been destroyed, but a more 'exalted', supra-individual objective—a rehabilitation of 'the region' (ibid.: 1, 7). It seemed as if past displacement and future development were only laterally related, linked in place and time but causally disconnected, which allowed for a separation of 'past' and 'future' as separate entities, with the present serving as a transitional phase. The jump from a war-induced displacement *past* towards a development-associated resettlement *future* put regional development first, and pushed the displaced to the margins.¹⁸

The plan disassociated itself both from a restoration of settlements and straightforward return of people, but also from the idea of a spatial concentration of the population in a limited number of settlements, either newly constructed or pre-existing. Although the researchers affirmed that it is not difficult to understand why a spatial concentration of the population would be deemed desirable by the governors and military, mainly because of their desire to supervise and control populations, they did not consider the spatial concentration of populations a viable option (ibid.: 11–12). First of all, it is emphasized that settlements in the area are not places for a random housing of individuals and family units, but the spatial expressions of kinship. For its inhabitants,

göçe maruz kalan ve bunun sorunlarını en şiddetli yaşayan kesimleri, hem kendilerine hem de ülkeye çok daha yararlı olacak üretken bir konuma getirmek; istemsiz göçün topluma ve ekonomiye yüklediği maliyetleri, köye geri dönüşün doğru planlanması yoluyla bir firsata dönüştürmek ve bağlamda, geri dönüş sürecini doğal akışına bırakmak yerine, dağınık, ulaşımı güç, hizmet götürme maliyeti yüksek, tarımsal faaliyetlere aşırı bağımlı yerleşim dokusu yerine, yeni bir yerleşim deseni oluşturmak, tahrip olan konut ve kırsal hizmet altyapısını yeni bir anlayışla düzenlemek ve daha akılcı ve yaşanabilir bir fiziksel ve sosyal çevre oluşturmaktır.'

¹⁸ The separation of time in two separate entities—the past and the future—related in time, but not in substance, is a remnant of the modernization approach in social theory, which identified the past with the domain of tradition (rural, agriculture, particular) and the future with the domain of the modern (urban, industry, universal). 'Today' was an in-between category, which, was supposed to achieve the conditions for modernity.

place is not an arbitrary location in an abstract grid, which can be changed at will. Through generations, people come to feel attached to a particular place, which has become part of family, or tribal, history. Secondly, concentration of the population can run up against economic difficulties. The economy in the Southeast is agriculture-based and peasants are inclined to establish their house on or near their land. A concentration of the population implies the separation of farmers from their land, with negative affects on their livelihood. Thirdly, the resettlement in settlements other than those from which they were evacuated was met with opposition. A survey executed among evacuated 1,097 people from 297 selected villages revealed that around 90 percent of all respondents indicated that their desire to return home, to the settlements from they were evacuated, with even more, 98 percent, rejecting the proposal that they be resettled in settlement than other their own (Oyan et al. 2001a).¹⁹

The master plan for the Southeast was a development plan with rehabilitation as one of the key concepts (ibid.: 1). The concept of rehabilitation was used differently, however, than is the norm. In the international body of literature, the concept of rehabilitation is used in relation to actions that aim at a re-establishment of incomes, livelihoods, living and social systems (ADB 1998). Yet in the Village Return and Rehabilitation Development Plan, rehabilitation was defined as the rehabilitation of rural space and concretized, that is, realized as something physical-road and highway construction, construction of buildings. This new rural space would create the necessary framework for the establishment of State institutions (Oyan et al. 2001a: 5). The plan introduced two working-concepts: the sub-region (alt-bölge) and center-village (merkez-köy). The concept of a center-village was defined as a demographic-administrative project, comprising the concentrated settlement of people, but not necessarily into a single settlement unit. The center-village was preferred to the village-town, which also had an economic dimension, because the latter was considered too complex (among other things, entailing the establishment of rural industries, based on a division of labor between rural settlements) and therefore too costly.

¹⁹ In Batman, Bingöl, Diyarbakir, Elazig, Hakkari, Mardin, Muş, Siirt, Şirnak, and Van the surveys gives identical results, with 93.6% of the respondents reported as wanting to return to their old settlements in each of these provinces. In Bitlis and Tunceli the number given is 85%.

The concept of a *sub-region* was defined as a cluster of settlements distinguished from other settlements by economic, cultural, administrative or social characteristics. Supposed affinity and coherence between people and villages were used as characteristics to 'border' sub-regions. The center-village was defined as the settlement within a sub-region, which, by its characteristics—size, location, and infrastructure—could be turned into a junction or hub for the other settlements, and developed into an intermediate entity between the district town and small villages and hamlets. The center-village concept did not refer to the spatial concentration of people, but rather to the spatial concentration of services, and the articulation of surrounding settlements with this center.²⁰ The concept of center-village was twinned to that of sub-region, the center-village as a nucleus, the sub-region as its surroundings.

Organization

The Ecevit government did not assign the coordination of the feasibility study and the implementation of return to village projects to either the General Directorate for Rural Services, KHGM, or the governors, but to the Regional Development Administration of the Southeast Anatolia Project BKI-GAP (*Bölge Kalkınma Idaresi-Güneydoğu Anadolu Projesi*). The choice of GAP was logical, made on the grounds of its administration, construction, and development capacity.

First, GAP was a regional administrative body and therefore could coordinate the preparation and implementation of a program and the regional level. The GAP region included Adiyaman, Batman, Gaziantep, Kilis, Mardin, Siirt, Şırnak, and Urfa, covering 75,358 km², almost ten percent of Turkey's total land area. Although the war-affected provinces of Bingöl, Bitlis, Elaziğ, Hakari, Muş, Tunceli, and Van were beyond GAP's mandated territory, in practice this was not a major obstacle. GAP did conduct research for the feasibility study in provinces outside its mandated territory (and also conducted the feasibility study for the village-town in Van-Özalp).

²⁰ The center-village concept was surrounded with controversy. Originally, it was used to identify settlements that could (potentially) perform center-functions (in providing public services, administration, etc) for surrounding settlements. During the course of the war, however, the concept was redefined, and came to mean a physical and social concentration of the population of small rural settlements into a nearby center.

CHAPTER THREE

Second, GAP had considerable experience with large-scale infrastructure projects. GAP had originally been envisaged for the implementation of projects for hydraulic energy and irrigation, in which the construction was foreseen of 22 dams, 19 hydraulic power plants, and irrigation systems covering an area of 1.7 million hectares. Additionally, the GAP administration had experiences with resettlement projects (for the construction of eight dams in the region, 336 settlements had been or were to be evacuated, affecting, according to government statistics, about 181,000 people living in approximately 25,000 households, to rural or urban resettlements or else receiving compensation payments).

Third, GAP was concerned with rural development issues (although GAP had initially been established as an infrastructure project, the mandate was changed in 1989). The concern with 'rural development' was in fact a response to the emergence of the PKK. Development of the region was supposed to contribute to the struggle against what the authorities referred to as separatism and terrorism. The government hoped that rural development would help to minimize the number of PKK supporters (White 2000: 111). In addition to the objective of rural development, the subject of 'social development' entered the agenda as a consequence of the government's search for a more thorough understanding of the process by which millions of 'mountain-Turks' had turned into Kurds (Akin 1993; Özok 2004: 4). While rural development was supposed to contribute to the development of a market oriented. capital-intensive agriculture, social development was supposed to contribute to abolition of the extended family and tribal institutions, and to the dissemination of a modern lifestyle, characterized by emergence of nuclear families and reliance on the state instead of tribe for security and resources. The modern lifestyle identified with development and loyalty to the state was thought to be the best possible weapon against the existence and persistence of a Kurdish identity, regarded as form of pre-modern tribalism.

The KHGM and the governors had also had experience with large projects, but had obvious disadvantages. The KHGM could execute projects at the regional level and it was a strong in construction, but it was weak in development. The governors could coordinate projects at the provincial level, but not at the regional level since the abolition of the State of Emergency (OHAL) and the State of Emergency Regional Governor. Additionally, the governors had proved to be unwilling to execute projects in areas that had been evacuated. Taking all this into consideration, GAP emerged as the most appropriate institution for the coordination of the study and the initiation of projects. However, this did not imply that the governors were excluded. As the highest provincial authority, the governors were to be involved in the coordination of projects in their respective provinces.

The Pilots

The Village Return and Rehabilitation Development Plan proposed twelve pilot projects, one pilot per province (see Table 3.2).

Province	District	Suk Center- Village ²¹	o-Region Number of dependent settlements	Date of Nomination as Center-Village and Nominating Institute	Budget (in billion TL) for implementation of the pilot
Batman	Gercüş	Vergili	13 villages,	1983 Council of	5,403
Bingöl	Genç	Yağızca	4 hamlets 3 villages, 22 hamlets	Ministers 1997 Council of Ministers	5,279.5
Bitlis	Center	Karınca	6 villages	1983 Council of Ministers	2,493
Diyarbakir	Çüngüş	Yeniköy	9 villages, 3 hamlets	1983 Council of Ministers	2,973.5
Elaziğ	Palu	Arındık	2 villages, 6 hamlets	_	4,746
Hakkari	Center	Kaval	6 villages, 4 hamlets	_	11,750.5
Mardin	Ömerli	Kocasırt	7 villages, 1 hamlets	_	5,122.6
Muş	Center	Üçevler	9 villages, 18 hamlets	1995 State of Emergency Regional Governor	5,972
Siirt	Center	Sağırsu	8 villages	1983 Council of Ministers	3,129.5
Şırnak	Cizre	Sırtköy	4 villages, 9 hamlets	1983 Council of Ministers	3,619.5
Tunceli	Mazgırt	Bulgurcular	4 villages, 2 hamlets	1983 Council of Ministers	3,694
Van	Gürpinar	Yalınca	6 villages, 36 hamlets	1995 State of Emergency Regional Governor	6,703.5

Table 3.2Center-village pilot projects(Sources: Oyan et al. 2001b, c, d, e, f, g, h, i, j, k, l, m;

Meclis Araştırma Komisyonu 1997; Doğanay 1993)

²¹ See Annex 1 for maps of the pilot projects.

The Village Return and Rehabilitation Development Plan proposed 12 pilot projects, one pilot per province. The pilot projects were not about 12 settlements, but about 12 sub-regions, each of them including one center-village and a number of dependent villages and hamlets, varying in number between 6 and 42. The total number of settlements involved was 12 center-villages, 77 villages and 105 hamlets, or 194 all told.

The pilot plan did not mean that 194 depopulated villages would be reconstructed, for not all the settlements included in the pilots were depopulated settlements. In one case—the settlements that were part of the Yeniköy pilot project in the Çüngüs District of Diyarbakir province—the villages and hamlets were all inhabited. As the government study explains (Oyan, Ersoy et al. 2001: 7):

Just since the end of the 1980s and in particular since the 1990s, for reasons of terror, village evacuation in East and Southeast Anatolia occurred on a wide scale. It is necessary to give priority to the issue [in these areas]. The solution to the problem is not to stay within the boundaries of a return to the evacuated villages.... Villages that have not been evacuated at all have to be included in the alternative models that are part of the framework of the sub-regional development plan.

Other pilot projects, such as those in Batman, Bingöl, Bitlis, Muş and Van, were composed of both depopulated and inhabited settlements. Villages inhabited by village guards recruited during the original scorched-earth campaign were also included in the pilot projects. It would appear that prospective returnees were to be settled next to village guards, as far as information is available—leastways, this is the case with the projects in the provinces of Batman, Bingöl, Bitlis, Hakkari, Muş, Şırnak and Van.²²

Finally, not all the 'evacuated' settlements were eligible for repopulation. The pilot in the Yağızca sub-region in the Genç district of Bingöl showed that some of the evacuated settlements (Küçükbayırlı and Bayırlı) were not to be reconstructed: their populations were to be resettled at locations more suitable to the State (see Map 1).

114

²² In three out of the twelve provincial research reports the additional income from *koruculuk* is quantified: in the sub-region Kaval, in Hakkari, 9.1 percent of the population has additional income from *koruculuk*, in the sub-region Yalınca, in Van, it is 9.3 percent, and in the *sub-region* Sırtköy, in Şırnak, 12.8 percent.

Box 3.1 Destruction, Reconstruction and Legislation

In the course of military operation, rural settlements were evacuated and destroyed on a large scale. Occasionally, major towns were also targeted. In 1992 the provincial town of Şırnak was nearly obliterated by Turkish security forces. Turkish authorities stated that the PKK had attacked the town, provoking a military reaction, although Şırnak residents denied that claim. Homes and businesses were so badly damaged and the residents so fearful that only between 2,000 and 3,000 people remained in a town that had contained 35,000 inhabitants (Helsinki Watch 1992). That same year, the Turkish military also attacked and nearly destroyed Çukurca, a district-town in the province of Hakkari.

The near destruction of the two towns was not in itself a military objective. On the contrary, the towns were appropriate urban pockets for spatial concentration, of both inhabitants and state security forces, and the establishment of control in a predominantly rural and mountainous region, where guerrilla forces were able, at the time, to move around with relative ease. Therefore the authorities put significant efforts into the reconstruction of both Şırnak and Çukurca. For reconstruction purposes, the Turkish parliament amended the Disaster Act No. 7269 with a law numbered 3838 in 1992. This law gave the authorities the means to release resources for the repair or reconstruction of damaged or demolished houses and other properties. The aim of reconstruction was to prevent a permanent, collective migration from the two devastated towns and encourage return. An exodus of civilians from the two towns would have been a problem for a successful counter-insurgency, as it would imply the loss of urban pockets where state security forces could establish control.

Such an amendment to the Disaster Act had not been considered when a return to rural settlements first entered the political agenda. Since 1997, however, different governments have considered new drafts of Settlement Act No. 2510, a law that was originally passed in 1934 and had achieved notoriety when it was used to organize the forced resettlement of Kurds in the 1980s and 1990s, to settle Kurdish nomads²³ and to resettle populations affected by the construction of dams.²⁴ It was against this backdrop that feasibility studies were carried out in 2003 for the establishment of a center-village project in Çüngüs and Return and Rehabilitation Projects in Buçuktepe (Diyarbakir Center), İnkaya (Kulp District of Diyarbakir) and Dibek (Lice District of Diyarbakir).

²³ The settlements of the Beritan people in the villages of Alibeyköy, Tepekonak, and Çeltikli (in the Bismil district of Diyarbakir), the Kosan in Tepekonak and Çeltikli, and the Alikan in Çölgüzeli (Siirt) were all carried out under the provisions of the Settlement Act 2510.

²⁴ This includes villages affected by the construction of the Atatürk, Dicle, and Batman Dams.

A revision of the law was deemed necessary because many revisions (17 amendments since 1934) had turned it into a regulatory patchwork lacking any real cohesion. An integrated, new version of the law was considered desirable in anticipation of the implementation of large-scale settlement projects in the war-affected Southeast, in particular since the authorities were planning to develop a new settlement structure (rather than merely revamp the old one of village-towns). The draft of the revision clearly anticipates the intended settlement structure changes (and later proposed in the Village Return and Rehabilitation Development Plan). Article 16 of the new draft states that 'for the purposes of a physical organization of settlements in rural areas (...) villages without prospects' (i.e. settlements whose location was deemed inconvenient or inappropriate, for reasons of economics or security) might be 'moved to more convenient settlement locations.'

The new law also shifted implementation responsibilities from an interdepartmental settlement commission to the National Security Council, MGK (Milli Güvenlik Konseyi), formally an advisory board established by the military after their coup of 1960, but until a reform in 2004 de-facto the highest state-institution (see Chapter 4). The institutional responsibilities are explicated in Article 13, which states that the Council of Ministers was to decide on evacuations 'for reasons of national security' in accordance with recommendations made by the National Security Council, after which the Office of the Prime Minister was to indicate a settlement alternative. The draft law continues with Article 14 thus: '...if [the displaced] decline to live in the places directed by the Office of the Prime Minister, their rights [to resettlement] will be annulled by the local settlement commission. Families in this situation may not make a second housing application'—which effectively turns the law into legislation for forced resettlement.

The draft law was sent to Parliament by three subsequent Prime Ministers (Mesut Yılmaz of the Motherland Party, ANAP, on May 10, 1997, Bülent Ecevit of the Democratic Left Party, DSP, on July 5, 1999, and Abdullah Gül of the Justice and Development Party, AKP, on January 7, 2003), putting return-to-village projects firmly on the agenda. As of the end of 2006, however, the proposed legislation still had not been put to a vote.

The pilot projects were not implemented. Mainly, this was because of institutional backlash, the overt and covert opposition and rejection of state-institutions to projects decided upon by the Office of the Prime Minister. No information is available about the reaction of the army to the master plan for a return to villages, but, as discussed above, the preference of the military generally was for settlement in urban or urban-like settlements, where population is concentrated. Information is available, however, regarding the response of the governors. From the start, the governors in the region (including the regional State of Emergency Governor, who remained in office until the State of Emergency was lifted in 2002) had preferred a study that would result into the classification of the evacuated rural settlements into two types: those settlements which, mainly for reasons of security, were not deemed appropriate for reconstruction, and those settlements which were appropriate for reconstruction because of the feasibility of turning them into centers for the spatial concentration of populations, appropriate for supervision and control of the population. The researchers however, kept to an approach of articulated settlement, distancing themselves from the governors' proposal to concentrate the population into a limited number of settlements for the reasons discussed above (people's emotional attachment to their villages, the likely economic difficulties of spatial concentration due to its separation of villagers from their land, and the rejection of concentration by the villagers).

There thus developed, it would appear, something of an impasse between the two positions, an institutional conflict and power battle between the appointed governors opposed to the plan (with implicit military backing) and the Regional Development Administration of GAP. Ultimately, some of the governors of provinces openly prevented implementation of parts of the program, on the basis of security concerns. The governors in question were those of Bingöl, Hakkari, Siirt, and Van (Oyan et al. 2001d, g, j, m). The Governor of Bingöl rejected the inclusion of the settlements Servi-Sarıbudak in the pilot. The Governor of Hakkari only allowed return if resettlement was accompanied by the opening of police stations. The Governor of Van did not consider re-population appropriate to six of the settlements included in the Yalınca pilot in his province.²⁵ The Governor of Siirt stated that the dispersed settlement pattern was the major problem in the war against terror and subsequently refused to give permission for a pilot project intended to effect a return to nine evacuated villages in the Bağgöze valley in the Eruh district. Further to this, the governor then stipulated in a letter to the GAP Regional Development Administration that settlements should be within a radius of five kilometers of a police station (Oyan et al. 2001j).

It should be noted that the governors were not all of one mind on this. The Governor of Şırnak, interestingly, proposed a pilot in Sırtköy, assessing its development potential to be better than that of Düzova, and in spite of the fact that, it was said, security could be more easily

²⁵ These villages were: Sımali, Dokuzdam, Cepkenli, Topyıldız, Dikbıyık and Keçilioba.

CHAPTER THREE

in provided Düzova, with the Cizre-İdil military base close by (Oyan et al. 2001j). Nevertheless, the governors did not implement the pilot projects for the settlements proposed in the master plan, and persisted instead in their desire to establish concentrated settlements, such as the İslamköy project in the Kulp district of Diyarbakir.

Conclusions

The basic argument of this chapter is that the two so-called 'returnto-village' models, those of the village-town and center-village, were essentially concerned with a re-construction of rural space, each developing an articulated and integrated settlement structure. When used, the concept of 'rehabilitation' did not refer to a rehabilitation of the displaced (by means of a recovery of their livelihood), but to the treatment of structural disabilities in the settlement structure of the region: the many small rural settlements, their dispersed distribution, and lack of inter-settlement articulation. The center-village model, laid down in the Village Return and Rehabilitation Development Plan, straightforwardly considers the evacuations of small rural settlements as an opportunity for designing a more promising (integrated, productive) settlement structure. Both of the models, village-town and center-village, were considered as tools for the development of a new settlement structure, eventuating in a modernization of the region. Neither of the models was implemented, primarily because of institutional opposition, both national and international. Implementation of the village-town model was seriously hampered when the World Bank decided not to release loans for its implementation in areas where internal-displacement as a result of war had occurred. Furthermore, and more importantly perhaps, plans for a reconstruction of rural space was regarded with great suspicion by the military and the local administrators (governors and district-officers), who were reluctant to move forward with such a plan for fear that re-population of the evacuated areas might contribute not to the development of the Southeast, but rather to the restoration of a supportive environment of the PKK.

118

CHAPTER FOUR

THE INTEGRATED SETTLEMENT NETWORK

Towards a New Spatial Organization of the Countryside

Up to now we know of no city which has rural characteristics. But the converse, a village possessing elements of the town, is feasible.

Haim Halperin

A central issue I wish to address is the rural-urban divide that pits cities against the countryside as two irreconcilable social, moral and physical formations. Since the early decades of the nineteenth century, overcoming the rural urban divide has been a persisting but largely unrealized dream.

John Friedmann¹

Introduction

Having considered the resettlement practices in the areas affected by the war between the Turkish Armed Forces (TAF) and the Kurdistan Workers Party (PKK) we now turn to the genealogy of some key concepts: abolition and concentration of villages, village-towns and center-villages. This discussion links the '(re)settlement issue' in the Southeast to the 'settlement issue' in Turkey in general, and adds to it an historical perspective. The genealogy of concepts will reveal a quest of bureaucrats, politicians and intellectuals for a new type of settlement entity and structure in the countryside. The organization of space by means of the establishment of a new type of settlement and an articulated structure was supposed to consign the irregular dispersal of small settlement entities to history. Regardless of the details of the new entities and their concomitant structures, they were all supposed to stimulate a trivalent process consisting of the down-scaling of administration (state-building), the fostering economic integration (through a refined division of labor), and the creation of a common cultural basis for social life (nation-building). This chapter will discuss some of the intellectual foundations of this quest for a new settlement type and

¹ Haim Halperin 1963: 7 and John Friedmann 1996: 129.

CHAPTER FOUR

structure, considering the issues of rural settlement and administration, and looking at the proposals for a reorganization of space (under such names as *center-village* and *village-town*).

Modern Spaces

Philosophically, modern space is conceptualized as uniform and continuous in all directions. Sociologically, modern space is characterized by the domination of industrial and urban forms. Urban-based industrialization has been considered to be the driving force of the modernization of society. Although many accepted the coincidence of urbanization and industrialization as a law of history, the idea has not gone unchallenged. Different thinkers (Howard 1902; Kropotkin 1912; Köymen 1937; Mumford 1961; Halperin 1965; Friedmann 1996) have criticized this spatial representation of modernization, arguing that the coincidence of these two processes (urbanization and industrialization) was not an unfolding law of history, but its gravest mistake.

In Turkey, this critique of the classical conceptualization of modernization as a simultaneous process of industrialization and urbanization eventuated in the fermentation of new ideas on the making of an original settlements entity with a new economic foundation, a settlement entity that was beyond the modern divides of rural and urban, and agricultural and industrial. In the 1950s and 1960s such ideas were inspired by the work of the spatial planner, John Friedmann, and the agrarian economist, Haim Halperin. Both Friedman and Halperin argued that the urbanization of industry creates cities and villages as irreconcilable social formations, fostering the former, draining the latter, and having a tremendous negative impact on society (Friedmann 1996: 129-30; Halperin 1963: 1-9). Halperin in particular was influential on the Turkish social scientists (rural sociologists) who had put efforts into re-thinking the rural-urban and agricultural-industrial divides (Koctürk 1967; Oğuz 1976; Tütengil 1975). The book in which Halperin proposed the development of a new type of settlement, one founded upon the integration of agriculture and industry, was translated into Turkish in 1965 (Halperin 1963; Halperin 1965) and elaborated upon by the nutritionist Osman Nuri Koctürk. Koctürk, who graduated at the Military Veterinary Academy, was adviser to the (İnönü) government in 1963 and initially much concerned with what he called food-colonialism, which he defined as the assimilation of Turks by the new empires of

modern (American) food habits and diets (Koçtürk 1966). Koçtürk thought that the independence of the Turkish nation needed to be safeguarded against this ever-growing menace with the development of agro-industrial centers in rural areas, fortresses which would foster social, cultural and economic activities to support national life (Koçtürk 1966). Introduced by Koçtürk (1967), the concept of *tarsan*, which could be translated into English as *agrindus*, was derived from the components *tarim* (agriculture) and *sanayi* (industry). It bears a close resemblance to the concept of the village-town, as explained below.

Halperin (1963: 7) deemed it necessary to create new forms of human settlements, which he envisaged as industrial centers in a rural setting. Historically, he argued, this search for intermediate forms was not new, but its realization had remained incomplete. Among the ideas that Halperin refers to was the proposal during the early years of the existence of the Soviet Union to create agrogorods. These agricultural towns were envisaged as vast collectives (kolhozen). Although the notion was not taken any further and the idea itself remained somewhat unclear, Halperin recognized in it a quest for the making of a new spatial formations be based on an economic integration of agriculture and industry. Thus it was that he preferred to name the new spatial formation tarsan (agrindus), etymologically derived from its two dominant roots. Halperin's agrindus envisaged not only an integration of agriculture and industry, but also the formation of a new settlement type, for which the industrialization of agriculture formed the material base. Basically, the agrindus synthesizes the rural and the urban and the agricultural and the industrial:

Ours is a bewildered generation. We have scaled the heights but it seems that the ground is slipping from beneath our feet (...) (T)he village is beginning to vanish from the face of the earth (\ldots) Are we so certain that no crisis is in store for industry and that we have not gone beyond the bound of prudence in concentrating millions of human beings in single cities (...). It is difficult, if not completely impossible, for any man in our age to imagine the future city with teeming millions. Can it possibly be an integrated unit? (...) But why should we give up rural society entirely? Are we indeed capable of developing a better, more integrative society; one that is more robust-not only physically but also morally-more patriotic and more upright? (...) Agriculture can be combined with industry without undermining the age-old social asset-the village. We can improve and even reform the village and bring it into line with changing conditions (...) Up to this day we know of no city which has rural characteristics. But the converse, a village possessing elements of the town, is feasible. Moreover, it is far more desirable to establish an industrial center in a rural setting. Within a group of 25, 30 or even 40 villages, let us say, an

CHAPTER FOUR

industrial setting would be developed possessing all those attributes of a city, which the villagers find so attractive. The urge towards mobility, so deeply rooted within us, would also be satisfied. (Halperin 1963: 4–5).

Friedmann's model of spatial integration seeks to transcend the ruralurban and agriculture-industry divides. He uses the terms agropolitan development (Friedmann 1988) and modular urbanization (Friedmann 1996) to describe an alternative development model going beyond these divides. The basic idea is that urbanization is not only to be understood as the migration from village to city, but that it is possible also to consider urbanization and industrialization in terms of components or modules, and that new settlement entities can, and should, be created by the implantation of urban and industrial modules into the countryside (Friedmann 1973: 24, 54). Friedmann describes social change associated with spatial integration as resolving into four processes: i) an increase in the level of transactions between territorial divisions which (supposedly) lead to a more complex territorial division of labor, ii) an increase of State control, iii) extension of a common basis for social life, a shared culture, and iv) an increase in migration from rural areas to various centers (ibid.: 1973: 24, 68, 70). It is assumed that the 'traditional', selfcontained space is gradually dissolving and being replaced by a modern integrated space. Friedmann's model of spatial development was used by the Ministry of Village Affairs and Cooperatives in the explanation of the modernizing effects of the village-town project implemented in Özalp-Dorutay in 1978.

The Rural Settlement Issue

In 1982, the State Planning Organization, DPT (*Devlet Planlama Teşkilatı*), published a study ranking settlements in Turkey, using a classification system of settlements based on the functions performed (administrative, economic, social, cultural, political) and their spatial impact (local, sub-regional, regional, national, and international). The study was to contribute to a constructive policy in which settlements would be linked in a vertical network, from village group centers connecting the rural grid to regional and national centers and ultimately the international centers joining Turkey to the outside world. This tying together of settlements may be defined as the way in which the state, as a spatial construct (the capital), establishes itself as the center of society.

The idea of categorizing and ranking settlements was not new in Turkey, but its all-embracing implementation was. The study was executed state-wide and revealed that Turkey had only one international center, İstanbul, four national centers (Adana, Ankara, Gaziantep, and İzmir), and eleven regional centers (Bursa, Diyarbakir, Elaziğ, Erzurum, Eskişehir, Kayseri, Konya, Malatya, Samsun, Sivas, and Trabzon). The other centers were classified as sub-regional centers, small town centers, and village group centers (the idea of center-villages wais based on the category of village group center).

	Rank	Number	Average size of the area influenced (km²)	Average diameter of the area influenced (km)	Average number of settlements influenced	Statistical average
International Center	7	1	780,576	500	4	4
National Center	6	4	156,115	223	2.20	2.75
Regional Center	5	11	15,530	125	3.62	5.27
Sub-Regional center	4	58	10,548	58	6.82	8.71
Small Town center	3	505	1,348	21	2.20	2.65
Village	2	1,337	407	11	18.33	26.28
Group center Village	1	35,132	21	2	_	

 Table 4.1
 The ranking of settlements in Turkey (Source: DPT 1982)

The DPT study revealed a particular weakness of Turkey's spatial system. Turkey had relatively few centers which connected the rural grid to the sub-regional, regional and national centers, particularly when taking into account the large number of uncategorized and unranked hamlets, a number probably greater than that of villages, the lowest ranked category of settlements). In fact, the number of settlements in category 1 and thus dependent on or 'influenced by' those of category 2 is expressed in relative terms at over 70:1 (compared to five or so sub-regional centers dependent on each regional center, or 5:1). The high average number of settlements dependent on these village group centers indicates a thin distribution of centers (or high level of settlement scatter) in the countryside. This idea of weakness may be illustrated by

CHAPTER FOUR

comparing the last two columns in Table 4.1, the average numbers of settlements influenced by a center, and the statistical averages. Only at the level of the international center are the actual average number of settlements influenced and the statistical average the same. At the other levels, the actual influence is lower than the statistical average, indicating a weak integration of settlements in the space of the nation-state, in particular (but not exclusively) at the level of villages.

The methodology and results of this ranking appear somewhat questionable, particularly in respect of the validity of the settlements influenced and area of influence columns-certainly there must be a high degree of subjectivity in the various weightings presumably afforded to the various criteria factored in. One may ask, for example, what it means to arrive at a calculation for Istanbul, the international center, that affords it an area of influence spanning (exactly) 500km, or how it was that the international-to-national settlements influenced average arrived at was precisely the same as the statistical average. The pyramidal structure is an idealized modeling rather than an accurate reflection of reality (whereas administrative hierarchies may be strict, this is not the case for other, socio-economic and cultural, functions), suggesting a measure of artifice, particularly at the upper end of the scale. The important point here, however, is that the state employed a centralized model which recognized a great weakness in terms of integration at the local, rural-to-urban level. The number of villages influenced by the small town centers compared to the statistical ratio (of villages to small town centers) showed a higher discrepancy (a 'shortfall' of almost a third) than any of the other ranking category proportions. This perception by the state of its own workings, or failings, had profound implications for policy, suggesting the necessity for major reform in order to further integrate the system, draw the rural grid more closely into the state system and continue the nationalist state project initiated with the republic. Indeed, it was this perception that lay behind the center-village and village-town ideas that became key concepts in the 1970s and 80s, and were later revived in the 1990s when return-to-village came onto the agenda.

Notwithstanding the extent of any problems there might have been in the way that figures were calculated in the DPT study, or what it was exactly that was being calculated even, these were not its greatest weakness. This was the glaring omission of hamlets, the category zero in more than one sense. Indeed, the total number of all the settlements counted in the study was probably smaller than the number of settlements omitted, for this reason. Striking, not to say incredible, is the absence of reference in the system of classification and ranking to the tens of thousands of hamlets dotted throughout the nation, as if there are no words to name them. It calls to mind the idea of 'negative villages' ('menfi' or 'negatif köyleri'), a term used by the architect Abdullah Ziya to depict settlements 'without value' and being 'not worth describing' ('negatif kölerin şekli ve bedii bir kiymeti olmadığından fazla bahse lüzum görümyoru') (Ziya 1933: 374). Categorized as negative villages, these settlements were denied existence in the legitimate discourse (and therefore not described), their inhabitants likened to dead bodies ('I felt as if I had stepped on a grave') or to non-humans ('bodies wiggling in the cavities of the slope' (Nalbantoğlu 1997: 205–206).

The Rural Settlement Grid

The study reflects the concept of modern space as a unified whole of interrelated and hierarchically organized elements, to be created by a process of spatial integration, and defined as the multiplication of dependency relations between settlements.² The modern settlement system represented in the DPT study is composed of four settlement types: metropolis, city, town and village (hamlets, of course, going unmentioned). The settlement type *metropolis* (*büyükşehir*) specifies a settlement that has a population of more than 250,000; *cities* (*sehir*) are defined as settlements with a population of under 250,000 but over 20,000; while *towns* (*kasaba*) are settlements with between 2,000 and 20,000 inhabitants—which is where the rural-urban divide comes in, cutting through the category of towns, because towns with a population below 10,000 are termed *urban*, while towns with a population below 10,000 are termed *rural.*³ As for the settlement named *village* (*köy*), this

² Indeed, Friedmann's work is inspired by that of Neil Smelser, who looked upon modernization as a process of 'structural differentiation' and integration. For Smelser, this process of differentiation and integration denoted the move from a 'traditional' society, where integration is bound up with kinship status or tribal membership, to a 'modern society' which is integrated through political and cultural networks (Long 1977).

³ It is hold that 'urbanity' and 'rurality' are not only a matter size graduation, but also of structural differentiation. A primary (agrarian) economy makes a settlement rural, while a secondary (industrial) or tertiary (service) economy makes a settlement urban. This means that a town of 5,000 inhabitants, with its population employed in tourism, is said to be more urban than a town of 10,000 inhabitants, with its population employed in animal husbandry (Özgür 2002).

is defined by The Village Act (*Köy Kanunu*), passed by Parliament on March 18, 1924, which recognizes a village not only in terms of its size (150–2,000 inhabitants), but also in structural terms, as a settlement with its 'people living compactly or dispersed, who jointly own a mosque, a school, a pasture, a summer pasture and part of a forest reserved for fire-wood form a village, together with their vineyards, gardens, and fields' (Village Act, Articles 1, 2, and 89) (Resmi Gazete 1924).

That Turkey's tens of thousands of hamlets went unrecognized in the DPT study, like Ziya's 'negative villages', is quite remarkable really. Essentially, the hamlet was not considered an appropriate settlement type for a modern society, but a (mere) remnant from a traditional (outmoded) past. With its view to a modern settlement system into which Turkey should aim to be transformed, the study implicitly passed judgment over the value of hamlets-they had none. Nevertheless, for the purposes of state administration, hamlets had to be categorized, but this turned out to be somewhat problematic. The Village Acts defined hamlets in terms of size, as settlements with a population of less than 150. The State Institute of Statistics, however, which keeps the records for the numbers of villages and hamlets in Turkey, uses an upper limit of 250 inhabitants. Meanwhile, in a decree issued on November 16, 1987, the Minister of Internal affairs determined the minimum population of a village to be 500 people, although the 150 minimum figure could be employed, but only where the Minister considered it appropriate. The same decree also stated that to qualify for the status of a village, a settlement had to be at least five kilometers distant from the nearest town or village, thereby adding a social dimension of spatial positioning to that of population size.⁴ Yet ten years later, the same ministry proposed in a draft law for the reform of local administration to determine the minimum population of a village at 300 people, and to end village status for settlements with fewer inhabitants-but in the final draft of the law, the provision was struck out (Özefe 2001a: 82). Hamlets, as rural settlements, also have their lower limit, defined according to interpretations of laws and directives in terms of population size, physical size (span) and number of houses. To be counted as a rural settlement, the

⁴ The Ministry could deviate from this rule and give special permission for the establishment of a village *within* five kilometers of the nearest town/village in cases of particular social or cultural conditions, safety or public security concerns, barriers (infrastructure or natural) like dams, rivers, etc, preventing access, or for reasons of public services.

inhabited space must have a radius of at least 150 meters; also, there must be a population of least 50 people, or, alternatively, the settlement must be composed of at least five houses with a minimum of 30 inhabitants. If an inhabited area does not conform to these standards it is mot considered to be a 'settlement' but a 'settlement core' ('*iskan cekirdeği*') (Güzelsu 1983b: 7, 10).

The rural settlements classified as hamlets are defined not only by size (however measured, by population, houses or span), but also by regional, socio-economic and characteristics. We saw this indicated above in the spatial positioning specification referred. Definition by state organizations represents a 'top-down' approach to settlement; a 'bottom-up' approach assumes the cultural facts as starting points, most obviously expressed in language. The language of settlement is very rich in Anatolia, especially in respect of hamlets, which are referred to by such names as *mezra*, *ciftlik*, *oba*, *yayla*, *kom*, *divan*, and *mahalle*. These names reflect a system of classification not based on size, but on socioeconomic characteristics and regionality. The mezra for example is a permanent settlement of a somewhat dispersed type. Literally, mezra means arable field. Its economic foundation consists of arable farming, even though animal husbandry might be an important source of income also. The *mezra* is a common settlement type in Turkey, including the Southeast. Because it is such a common settlement type, the concept *mezra* is also used in government statistics to refer to the category of small rural settlements in general, carrying the meaning of the English word hamlet. In Ottoman surveys, the concept of mezra was used in a similar way. It was simply considered a cultivated but only periodically inhabited area. A *ciftlik*, literally meaning farm, is another settlement type based on arable farming. The *ciftlik* provides a livelihood for several families and consists of a couple of houses established on a large land estate, which makes the *ciftlik* a smaller version of the *mezra*. This settlement type is widespread in the plains and lower parts of the country (Güzelsu 1983b: 5-8; Tuncdilek 1974: 55-61).

The *oba* is a settlement type widely diffused in mountainous areas and based on animal husbandry. *Oba* literally means 'large nomad tent' or 'nomad group'. The settlement type is established on summer pastures and associated with semi-nomadic animal husbandry production. The *oba* used to be a semi-permanent settlement type, inhabited in summer, and left behind in winter. However, some *oba* have been turned in permanent settlement units, under influence of more intensive land use for example. A *kom* is also a settlement type based on animal husbandry,

CHAPTER FOUR

but it is said to be smaller than the *oba*. However, *oba* is of Turkish origin and *kom* might be of Kurdish origin. The *yayla* is another name for a seasonally inhabited settlement associated with animal husbandry (summer grazing), and common in mountainous areas of the Southeast, (like *oba*, but without the nomadic connotations, and instead with connotations of a summer retreat).⁵

Strictly speaking the *divan* is not a settlement type, but an administrative body, established in the *Tanzimat* period of the Ottoman Empire. As an administrative body, the *divan* was established after the administrative clustering of rural settlements in a *nahiye*, to be defined in today's terms as a sub-district center. In the northern part of western Anatolia, the Istanbul-Bolu-Samsun triangle, the term *divan* is also used to designate small rural settlements of a compact kind. The word *mahalle* is used as an administrative term also, and to designate a city neighborhood; it has another use, however, that of referring to a settlement in transition from settlement core and hamlet(s) to village. Somewhat teleologically, the *mahalle* is regarded as a 'village in the making', a village which comes into existence by means of a multiplication and unification of settlement cores or groups of houses. Interestingly perhaps, the idea that a reverse process could occur, from village to hamlet, is not recognized in the Anatolian taxonomy of settlement names.⁶

Number and development of the small rural settlements

The large number of villages and hamlets was a matter of great concern to bureaucrats, politicians, and developmentalists (their decline or persistence was considered an indication of the success or failure of the modernization process). Given this concern, one might expect statistics to have been widely evaluated and discussed. This seems not to have been the case, however. On the contrary, statistics are difficult to obtain, and if available, have to be considered with care due to a lack in clarity in the definition of the units counted. Table 4.2 presents statistics from various (secondary) sources. Exercising due care in

 $^{^5}$ *Tayla* has also a second meaning referring to a high mountain area/plateau near the sea with high humidity/rainfall, but this being a geographical term rather than settlement type.

⁶ This 'reverse development', from village to hamlet, has been seen, for example, in the case of Mira, discussed in Chapter 6. Another form of 'reverse development', the phenomenon of once permanently inhabited settlements becoming seasonally inhabited, significantly so at least, is also considered in Chapter 6.

comparing and interpreting these numbers we can nevertheless draw three main conclusions. First, the number of rural settlement is high, in particular compared to the total number of settlements. Second, the 'smaller' (population less than 150-250) rural settlements (i.e. hamlets) tend to outnumber the 'larger' ones (population more than 150-250). Third, the number of rural settlements grew during the this perid, but the rise in the number of hamlets was greater than that of villages (both proportionately and in absolute terms—in fact the hamlet number seems to have overtaken the village number during the second half of the twentieth century). Fourth, the proportion of people living on the countryside reduced considerable (from 73% of the national population in 1950 to 35% in 2000), but their absolute number increased.

	DP1	Intisas Kap	boru 2000, 1	DIE Gen	el Inulus a	Sayimi 2000)
	Population (million)	Rural population (million)	Rural population (%)	of	Number of Hamlets	Total number of rural settlements	Total number of settlements
1950	19	14	73	34,063	30,198	64,261	64,825
1970	36	22	62	35,400	38,600	74,000	74,934
1985	51			36,155	52,398	88,553	89,076
2000	67	23	35	35,427	37,573	72,990	75,860

Table 4.2Population, villages, and hamlets in Turkey(Sources: Tütengil 1975; Güzelsu 1983; Dülger 1984; Doğanay 1993;DPT Ihtisas Raporu 2000, DIE Genel Nüfus Sayimi 2000)

These statistics on the number of settlements seems to contradict the dominant idea in Turkish social sciences that the small rural settlements are bygones from an earlier era, with their ultimate disappearance being just a matter of time and the task of policy being to speed up the demise. Also, historical studies reveal that the small rural settlements are not necessarily remnants from the past at all, as many were formed in various modern situations. Hütteroth shows that until the middle of the 19th century there had been no new settlement of note in the greater part of Anatolia for about 350 years, and derelict villages and abandoned fields dominated. During the last decades of the 19th century, however, conditions for the colonization of land for permanent settlement improved as a result of increased control of the army over nomadic tribes, the security of property, and the development of transport (the railway system) connecting land to markets. The settlement of *mühacir*—migrants from lost territories of the Ottoman Empire—also

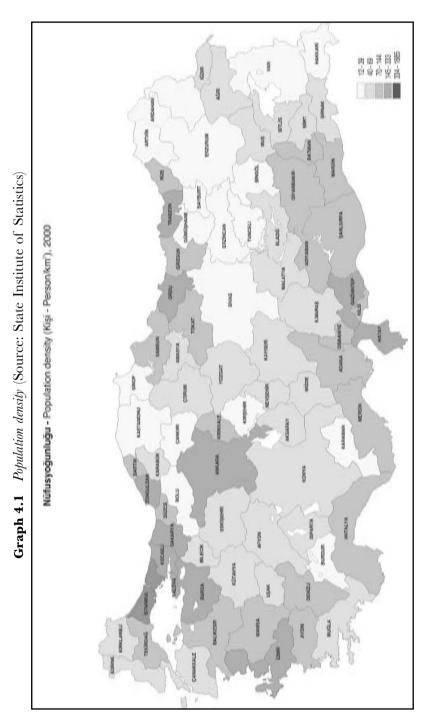
CHAPTER FOUR

impacted on the settlement pattern. Indigenous peasants lost parts of their traditional pasture land to *mühacir* settlements and tried to secure the rest by more intensive usage. After the arrival of the migrants, peasants started to use their summer pastures in the mountains more intensively. Some of these pastures even developed into settlements in their own right (Hütteroth 1974: 21–7).

Tuncdilek (1974: 51) enumerates five (interrelated) factors, which also give an idea of the various factors underlying modern settlement (hamlet) formation. First, social systems depending on patriarchal family organization lost importance. The desire to live independently led to an increasing number of newly-formed small settlements. Second, disputes and feuds between relatives led family members to abandon their homes and establish new settlements. Third, population growth resulted in an increase in the number of households, the basis of rural settlement patterns and economy, and thus to a rise in the number of settlements. Fourth, numerical increase in family members and diminishing subsistence led to the colonization of new land, and consequent settlement establishment. And fifth, families squatted on governmentowned land and forest areas in order to benefit from the legal possibility of acquiring ownership rights. A dispersion of settlements and the formation of hamlets, or settlement cores, importantly took place in reaction and relation to modern developments (population growth, industrialization, private land-acquisition opportunities). These settlement entities are clearly not to be located in history in the sense of things past, as though of little contemporary significance.

Dispersed rural settlement structure

The rural settlement structure is characterized by a large number of small settlements (Table 4.3) and a high level of dispersion. This dispersion has three dimensions. First, rural settlements are irregularly distributed in space. They form a thick scatter in some areas and thin in others. For example, in the Marmara (İstanbul) region there is an average of one settlement for every nine square kilometers, while in Hakkari each settlement occupies an average of 77 square kilometers (figures that obviously refer primarily to rural settlements, given their overwhelming preponderance). (Tunçdilek 1974: 50). Furthermore, the population density in particular areas is rather thin (such as in Van and Hakkari, and provinces in East-Anatolia Region: see Graph 4.1).



Second, this irregular spatial distribution of rural settlements itself conceals a further irregularity, within the category of rural settlements, that of the proportion of villages to hamlets. Village-to-hamlet ratios in Turkey of shows huge variations at provincial level (see Table 4.3). The primary reason for this is geographical—mountainous areas tend to have a relatively high numbers of hamlets compared to the number of villages. Thus, for example, the village-to-hamlet ratio in the mountainous Black Sea province of Ordu, provincial setting for the Çavdar-Mesudiye village-town project, is calculated at 1:6, and in Hakkari, another mountainous province, it is 1:5. In flatter provinces, there is a more even split, such as Diyarbakır's 2:3 ratio (approximately), and

		Number of Rural Settlements	
Province	Villages	Hamlets	Total
Adana	720	905	1,625
Adiyaman	347	647	994
Afyon	428	150	578
Ağri	559	371	930
Amasya	346	217	563
Ankara	1,075	241	1,316
Antalya	585	1,425	2,010
Artvin	475	1,798	2,073
Aydin	485	334	819
Balikesir	911	243	1,154
Bilecik	246	39	285
Bingöl	329	774	1,103
Bitlis	298	357	655
Bolu	797	988	1,785
Burdur	189	108	297
Bursa	697	97	794
Çanakkale	572	96	688
Çankiri	471	359	830
Čorum	744	402	1,146
Ďenizli	406	313	719
Diyarbakır	741	1,254	1,995
Edirne	255	0	255
Elaziğ	558	646	1,204
Erzincan	561	245	806
Erzurum	1033	488	1,521
Eskişehir	394	73	467

Table 4.3 Number of villages and hamlets per province(Source: Doğanay 1993, pp. 6–7)

Province	Villages	Number of Rural Settlements Hamlets	Total
Gaziantep	600	276	876
Giresün	511	2,166	2,677
Gümüşhane	331	525	856
Hakkari	104	503	607
Hatay	371	394	765
Isparta	179	133	312
Içel	524	662	1,186
İstanbul	230	64	294
İzmir	646	325	971
Kars	778	178	956
Kastamonu	1,068	2,552	3,620
Kayseri	448	109	557
Kirklareli	176	22	198
Kirşehir	242	42	284
Kocaeli	235	388	623
Konya	842	328	1,170
Kütahya	599	105	704
Malatya	511	1,207	1,718
Manisa	770	527	1,297
Maraş	479	968	1,447
Mardin	513	331	844
Mugla	401	519	920
Muş	369	216	585
Nevşehir	143	10	153
Niğde	290	48	338
Ordu	496	2,673	3,169
Rize	315	1,325	1,640
Sakarya	479	277	756
Samsun	868	2,127	2,995
Siirt	750	320	1,570
Sinop	425	1,465	1,890
Sivas	1,267	717	1,984
Tekirdag	268	3	271
Tokat	651	393	1,044
Trabzon	552	4,075	4,627
Tunceli	416	804	1,220
Urfa	755	1,776	2,531
Uşak	252	264	516
Van	570	466	1,036
Yozgat	1,267	717	1,986
Zonguldak	762	1,927	2,689
Total	35,023	44,319	79,342

Table 4.3 (cont.)

in Van, home to the Dorutay-Özalp village-town project, where the ratio is about 5:4 (notwithstanding the low population density there, as in Hakkari). In the flattest, central and western, provinces 'inverse' ratios predominate, such as İzmir, which averages about two villages to each hamlet, and Bursa, at 7:1—to the extremes of Thrace/Trakiya, the Northwestern (European) part of Turkey, where Tekirdağ has a reported ratio of almost 90:1 and Edirne apparently has 255 villages and not a single hamlet!

The third dimension of the high level of dispersion of small (rural) settlements goes down a level further, to an intra-settlement level: the distribution of houses *within* a settlement is irregular. Settlements tend to lack a center and the distribution of houses appears random. This observation is not new. The sociologist Nusret Kemal Köymen remarked in the 1930s that internal cohesion is absent in the small rural settlements (Köymen 1939b). The Hungarian geographer and ethnographer Béla Horvath, who traveled in central Anatolia (Ankara, Konya, Niğde, Aksaray, Nevşehir and Kırşehir) in 1913, noted that Turkish villages were marked by an irregular distribution of houses (in contrast to Tatar *muhacir* villages, which were characterized by plastered houses grouped around a village square and Circassian *mühacir* villages, which were characterized by a ribbon construction alongside a road) (Horvath 1997: 8).

The settlement scatter was regarded as a collection of self-contained spaces, far away from the ideal of the nation as an economically, culturally and politically integrated space. Since the modernization project in Turkey was an elitist and centralist project, control over the rural periphery was considered to be vital. In order for the modernization project to be carried forward, it needed to go to the level of villages and villagers. This made the down-scaling of administration of crucial importance.

The Administration Issue

Descriptions of the administrative system in Turkey are characterized by such key phrases as 'strong state', 'centralized bureaucracy', 'hierarchical structures', and 'military tutelage' (Heper 1992). Without doubt, Turkey's administrative system is centralist and military-guided, but whether Turkey can accurately be described as a strong state is far from indubitable, particularly at the level of the small rural grid.

The Multi-Layered Administrative System

The Turkish administration is a multi-layered system with at the top, the head of government and the head of state, respectively the prime minister and the president. The maximum period of time a prime minister, as head of the government, can remain in office until elections are called is five years. Historically, however, the reality of changing coalitions and fresh elections has led to a steady succession of cabinets at short intervals—59 in the 80-year period 1923–2003 (see Table 4.4). The head of state is elected by parliament for a period of seven years, and has a more stable history of continuous office (see Table 4.5).

1. İnönü Government (29.10.1923–6.3.1924)	7. İnönü Government (4.5.1931–1.3.1935)	13. Saraçoğlu Government
Prime Minister: İsmet Paşa (İnönü)	Prime Minister: İsmet Paşa (İnönü)	(9.7.1942–9.3.1943) Prime Minister: Şükrü Saraçoğlu
2. İnönü Government (6.3.1924–22.11.1924) Prime Minister: İsmet Paşa (İnönü)	8. İnönü Government (1.3.1935–1.11.1937) Prime Minister: İsmet Paşa (İnönü)	14. Saraçoğlu Government (9.3.1943–7.8.1946) Prime Minister: Şükrü Saraçoğlu
3. Okyar Government (22.11.1924–3.3.1925) Prime Minister and Müdafaii Milliye Vekili: Ali Fethi Bey (Okyar)	9. Bayar Government (1.11.1937–11.11.1938) Prime Minister: Mahmut Celal Bayar	15. Peker Government (7.8.1946–10.9.1947) Prime Minister: Recep Peker
4. İnönü Government (3.3.1925–1.11.1927) Prime Minister: İsmet Paşa (İnönü)	10. Bayar Government (11.11.1938–25.1.1939) Prime Minister: Mahmut Celal Bayar	16. Saka Government (10.9.1947–10.6.1948) Prime Minister: Hasan Saka
5. İnönü Government (1.11.1927–27.9.1930) Prime Minister: İsmet Paşa (İnönü)	11. Saydam Government (25.1.1939–3.4.1939) Prime Minister: Refik Saydam	17. Saka Government (10.6.1948–16.1.1949) Prime Minister: Hasan Saka
6. İnönü Government (27.9.1930–4.5.1931) Prime Minister: İsmet Paşa (İnönü)	12. Saydam Government (3.4.1939–9.7.1942) Prime Minister: Refik Saydam	18. Günaltay Government (16.1.1949–22.5.1950) Prime Minister: Şemsettin Günaltay

Table 4.4List of Governments

Table 4.4 (cont.)

19. Menderes Government (22.5.1950–9.3.1951) Prime Minister: Adnan Menderes

20. Menderes Government (9.3.1951–17.5.1954)

Prime Minister: Adnan Menderes

21. Menderes Government

(17.5.1954–9.12.1955) Prime Minister: Adnan Menderes

22. Menderes Government

(9.12.1955–25.11.1957) Prime Minister: Adnan Menderes

23. Menderes Government

(25.11.1957–27.5.1960) Prime Minister: Adnan Menderes

24. Gürsel

Government (30.5.1960–5.1.1961) Devlet Başkanı, Prime Minister and Milli Mudafaa Vekili: Cemal Gürsel **25. Gürsel Government** (5.1.1961–20.11.1961) Prime Minister: Cemal Gürsel

26. İnönü Government (20.11.1961–25.6.1962) CHP-AP Koalisyonu Prime Minister: İsmet İnönü

27. İnönü Government

(25.6.1962–25.12.1963) CHP-Yeni Türkiye Partisi-Cumhuriyetçi Köylü Millet Partisi-Bağımsızlar Koalisyonu Prime Minister: İsmet İnönü

28. İnönü Government (25.12.1963–20.2.1965)

(23.12.1965–20.2.1965) CHP-Bağımsızlar Koalisyonu Prime Minister: İsmet İnönü

29. Ürgüplü Government

(20.2.1965–27.10.1965) AP-CKMP-MP-YTP Koalisyonu Prime Minister: Suat Hayri Ürgüplü

30. Demirel Government (27.10.1965–3.11.1969) Prime Minister: Süleyman Demirel

31. Demirel

Government (3.11.1969–6.3.1970) Prime Minister: Süleyman Demirel

32. Demirel

Government (6.3.1970–26.3.1971) Prime Minister: Süleyman Demirel

33. Erim Government

(26.3.1971–11.12.1971) Prime Minister: Nihat Erim

34. Erim Government

(11.12.1971–22.5.1972) Prime Minister: Nihat Erim

35. Melen

Government (22.5.1972–15.4.1973) Prime Minister: Ferit Melen

36. Talu Government

(15.4.1973–26.1.1974) Prime Minister: Naim Talu

136

Table 4.4 (cont.)

37. Ecevit Government (26.1.1974–17.11.1974) Prime Minister: Bülent Ecevit

38. Irmak

Government (17.11.1974–31.3.1975) Prime Minister: Sadi Irmak

39. Demirel

Government (31.3.1975–21.6.1977) Prime Minister: Süleyman Demirel

40. Ecevit

Government (21.6.1977–21.7.1977) Prime Minister: Bülent Ecevit

41. Demirel

Government (21.7.1977–5.1.1978) Prime Minister: Süleyman Demirel

42. Ecevit Government (5.1.1978–12.11.1979) Prime Minister:

43. Demirel Government

Bülent Ecevit

(12.11.1979–12.9.1980) Prime Minister: Süleyman Demirel

44. Ulusu Government

(20.9.1980–13.12.1983) Prime Minister: Bülent Ulusu **45. Özal Government** (13.12.1983–21.12.1987)

(13.12.1983–21.12.1987) Prime Minister: Turgut Özal)

46. Özal Government (21.12.1987–9.11.1989) Prime Minister: Turgut Özal

47. Akbulut Government (9.11.1989–23.6.1991) Prime Minister: Yıldırım Akbulut

48. Yılmaz Government (23.6.1991–20.11.1991) Prime Minister: Mesut Yılmaz

49. Demirel Government (20.11.1991–25.6.1993) Prime Minister: Süleyman Demirel

50. Çiller Government (25.6.1993–20.9.1995) Prime Minister: Tansu Çiller

51. Çiller Government (6.10.1995–16.10.1995) Prime Minister: Tansu Çiller)

52. Çiller Government (31.10.1995–25.12.1995)

Prime Minister: Tansu Çiller

53. Yılmaz

Government (7.3.1996–6.6.1996) Prime Minister: Mesut Yılmaz

54. Erbakan Government

(28.6.1996–18.6.1997) Prime Minister: Necmettin Erbakan

55. Yılmaz Government (30.6.1997–11.1.1999) Prime Minister: Mesut Yılmaz

56. Ecevit Government (11.1.1999–28.5.1999) Prime Minister: Bülent Ecevit

57. Ecevit Government (28.5.1999–18.11.2002) Prime Minister: Bülent Ecevit

58. Gül Government (18.11.2002–14.3.2003) Prime Minister: Abdullah Gül

59. Erdoğan

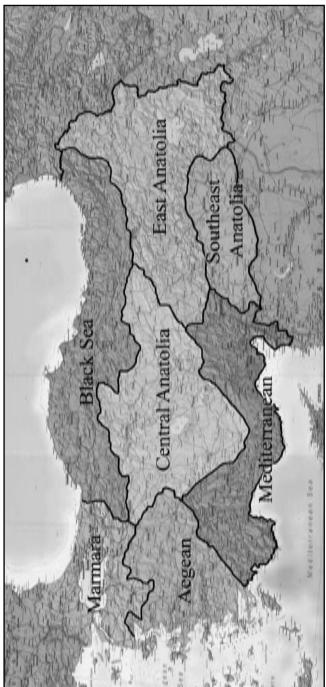
Government (14.3.2003–) Prime Minister: Recep Tayyip Erdoğan

President	Term in Office
M. Kemal (Atatürk)	29.10.1923-10.11.1938
İsmet İnönü	11.11.1938-22.05.1950
Celal Bayar	22.05.1950–27.05.1960 (ousted by military coup)
Cemal Gürsel	27.05.1960-28.03.1966
Cevdet Sunay	28.03.1966 - 28.03.1973
Fahri Korutürk	06.04.1973-06.04.1980
Kenan Evren	09.11.1982-09.11.1989
Turgut Özal	09.11.1989-17.04.1993
Süleyman Demirel	16.05.1993-16.05.2000
Ahmet Necdet Sezer	16.05.2000-

 Table 4.5
 List of Presidents

Turkey is subdivided into seven geographic regions, following the recommendations of the First Geographic Congress held in Ankara in 1941 (see Graph 4.2, Table 4.6). Four of the seven regions were designated as 'coastal' (*kenar*) regions because of their location adjacent to different seas in the north, north-west, west and south of the country. These regions are respectively the Black Sea region, the Marmara region, the Aegean region, and the Mediterranean region. Three of the seven regions were referred to as 'Anatolian', designating the unity of a large entity. These are Central Anatolia, East Anatolia, and Southeast Anatolia.

The idea of regions as territorial entities is used in planning, in particular for the preparation of regional development plans by the DPT. Regions have not been given a clear administrative status, however, for fear of fostering regionalism. Regional administrative bodies do exist, such as GAP (specifically, the Regional Development Administration of the Southeast Anatolia Project), but their remit and area of jurisdiction is limited to issues of development and infrastructure. An exception was the State of Emergency Region, OHAL, a region that came into existence as a 'state of exception' on a constitutional ruling (notwithstanding the fact that it had the character of permanency). On July 19, 1987, the State of Emergency replaced martial law in the provinces of Bingöl, Diyarbakir, Elazig, Hakkari, Mardin, Siirt, Tunceli and Van, and the provinces of Adiyaman, Bitlis and Mus were defined as 'neighboring provinces'. Later on, Adiyaman, Bitlis and the newly established provinces Batman and Şırnak were also to be placed in OHAL, under, that is, the OHAL administrative authority. From the thirteen provinces covered by OHAL at its height, the four provinces



Graph 4.2 Regions in Turkey

		Table 4	Table 4.6 Regions in Turkey	rkey		
Mediterranean Region	East Anatolian Region	Aegean Region	South-East Anatolian Region	Central Anatolian Region	Black Sea Region	Marmara Region
(120,180 km ² ; 11% of total surface area)	(163,000 km ² ; 21% of total surface area)	(79,000 km ² ; 11% of total surface area)	$(75,000 \text{ km}^2;$ 9.7% of total surface area)	(151,000 km ² ; 19% of total surface area)	(141,000 km ² ; 18% of total surface area)	(67,000 km ² ; 8.5% of total surface area)
Adana Antalya Burdur Hatay Isparta Içel Maraş Osmaniye	Ağn Bingöl Bitlis Elazığ Erzincan Erzincan Erzincan Erzincan Kars Malatya Muş Tunceli Van Yan İğdır	Afyon Aydın Denizli İzmir Kütahya Manisa Muğla Uşak	Adıyaman Diyarbakır Gaziantep Mardin Siirt Urfa Batman Şırnak Kilis	Ankara Çankırı EskiŞehir Kayseri KurŞehir Konya NevŞehir Niğde Sivas Yozgat Aksaray Kurkkale	Amasya Artvin Bolu Gorum Giresun Gümüşhane Kastamonu Rize Samsun Rize Samsun Rize Samsun Rize Samsun Rize Samsun Rize Samsun Sinop Trabzon Zonguldak Bartn Karabük	Balıkesir Bilecik Bursa Çanakkale İstanbul Kurklareli Kocaeli Sakarya Tekirdağ Yalova

140

CHAPTER FOUR

that remained when the regional authority was terminated in 2002 were Diyarbakir, Şırnak, Hakkari and Tunceli.⁷

The OHAL region was run by a 'super-governor'. Six men in all filled this office, given special powers above and beyond those of the regular provincial governors. Appointed by the president, the governor of the OHAL region was given sweeping powers, with two decrees in particular providing a legal framework by which to execute evacuation, granting, in effect a constitutional legitimacy to the whole resettlement program. Article 2 of Decree 285, issued with the establishment of the office of Regional Governor in 1987, gave the OHAL governor legal provision to evacuate and relocate whole settlements. The governor had the power to 'order the temporary or permanent evacuation of villages, winter stations (for livestock) flocks and arable fields in areas within his territorial jurisdiction to make necessary arrangements for the general security and (...) order the resettlement or unification of inhabitants of such places.' Further powers were granted with Decree No. 430, introduced on December 15, 1990, 'Regarding Additional Measures in the State of Emergency Governor's Office and during the State of Emergency Period'. Article 1 of this decree allowed the OHAL governor to exile people from the region. (IDP Project 2002). The OHAL governor was also given authority over the provincial governors in the region, including authority to coordinate action between them.

The most powerful administrative sub-units in Turkey are the province (*il*) and the district (*ilçe*), which are administered by a governor (*vali*) and district officer (*kaymakam*) respectively. In the year 2000, the total number of provinces was 81 while the number of districts was 850 (DIE 2000). The Kurdistan part of Turkey comprises 19 provinces and 141 districts⁸ (Table 4.7).

Each province (*il*) is administered by a governor (*vali*), who represents both the state (headed by the president) and the government (headed by the prime minister). The dual representation is reflected in the appointment procedure, with the governor nominated by the minister of the interior and appointed by the president. As chief executive of the province, the governor is responsible for the supervision of government

⁷ See also Chapter 2, note 36.

⁸ The area covered by the master plan discussed in the previous chapter covers 12 provinces and 84 districts. It does not cover de provinces Ağri, Erzincan, Antep, Iğdır, Kars, Malatya and Urfa because the magnitude of village evictions in these provinces is considered of a lesser size, not needing a special plan for organizing return.

Province (and Provincial Town)	Number of Districts (and District Towns)
Ağri	7
Batman	5
Bingöl	7
Bitlis	7
Diyarbakır	10
Elazig	9
Erzincan	8
Antep	9
Hakkari	3
Iğdır	3
Kars	7
Malatya	13
Mardin	9
Muş	5
Siirt	6
Şırnak	6
Tunceli	6
Urfa	10
Van	11
Total	141

 Table 4.7
 Number of districts in the provinces of the Kurdistan area in Turkey

and state functions, including the maintenance of security. The constitution stipulates that the central administration oversees elected local councils, and the governor oversees the elected councils in his jurisdiction, both the provincial council and also the municipal councils (so elected councils are overseen by both central administration and also the provincial governor). Such supervision may be far-reaching, for example with municipal councils having to submit their agendas to the governor for approval. Furthermore, governors were granted the extraordinary state-of-emergency powers under the decrees referred to above in respect of the OHAL 'super-governor'—that is, they could order the evacuation and resettlement of villages and their inhabitants.

Each district (*ilçe*) in a province has its own administration headed by a district officer (*kaymakam*). The district officer is appointed by the minister of the interior. Each district officer is responsible to the governor, serving essentially as his or her agent in supervising and inspecting the activities of government in the district. Decisions made by the district officers have to be submitted for approval to the governor. Districts are

142

divided into sub-districts (*bucak*), headed by sub-district directors (*bucak müdür*). The sub-district directors are appointed by the minister of the interior on the nomination of the governors. They are responsible for law enforcement in the villages, and assisted by officials in charge of rural security, land titles, vital statistics, schools, and postal, telephone, and telegraph services.

Other than the appointed governor, district officer, and the sub-district officers, these administrative units host several elected bodies for which every five year elections are held, supervised by the governor or the district officer or both. At the provincial level these elected bodies are the provincial general assembly (*il meclis*) and provincial council (*il encümen*). The number of these bodies corresponds to the number of provinces. The authority of the provincial general assembly (*il meclis*) and provincial council (*il encümen*) is mainly limited to budgetary matters, infrastructure and public services. Settlement units with a population of 2,000 or more inhabitants, including provincial and district capitals, have an elected municipality (*belediye*), headed by a mayor (*belediye başkam*), of which there were 3,215 in the year 2000. The authority of the municipal authority and the mayor is limited to such issues as the budget, housing plans, reconstruction programs, tax rates, and municipal services.

The village is the lowest administrative unit. Because the maximum population of a village is 2,000, thus ruling out the establishment of a municipality, village administration is organized differently. The Village Act of 1924 states that villages are to be administered by a village headman (*muhtar*), a village council (*köy derneği*), and an assembly (*ihtiyar meclisi*). The village council and the village assembly exist mainly on paper, and the office of village-headman is the most important of the administrative bodies at village level (Scott 1968: 11).⁹ The institution of a village headman was first established in İstanbul in 1827. At the level of neighborhoods, the village headman was made responsible for security, order, and tax collection (Ortayli 2000: 108). City and town neighborhoods still have a headman, but the role is of much greater importance in villages.

The Village Act, adapted in 1924 and since then amended and revised several times, gave to the (village) headman wide-ranging roles

⁹ Everyone entitled to vote is a member of the village association, its main task being the election of the headman. The main task of the village council is to supervise and control the headman, and to set priorities in village matters.

and responsibilities: for official paperwork originating in the village related to marriage, births and deaths, maintenance of the electoral register, informing the government of any illegal activities of villagers, and informing villagers about laws and regulations, including communicating conscription orders for military service, matters related to agricultural production and agricultural subsidies (*destek parasi*), as well as representing the locality (village) at the relevant office, for example in applications for infrastructural works and with such external institutions as banks or cooperatives, giving him the power to make contracts (Scott 1968: 14). The Village Act essentially empowered and required the headman to act for and in the village representing his electorate on the one hand and, on the other, in the official capacity of representative of the state, through the offices of the governor and district officer. In theory, this gives the office of the multar considerable power, but in practice such is not really the case, and for very different reasons.

First, the *muhtar* has the right to settle disputes, but no coercive sanctions at his disposal. He may call in the state, but ' is likely to be foolish' if he calls in state sanctions against 'kinsman and neighbors among whom he has to live out his days' (Stirling1965: 262). Second, the village headman is not always, and in fact in most cases definitely not, the most influential person in the village. This is because those who have authority and power in the village, the large landowners (ağa), are not eager to become headman. Such local power holders do not want to be directly subjected to the pressure of government officials, which the headman is. Since local power holders want control over the headman, however, he might nominate or support a younger brother or someone else who is under his direct control. The village headman thus does not simply represent the state, but is also typically an interface in a power struggle between the state and local prominent persons. Third, although the village headman is a liaison-officer between the village on the one hand and the district and provincial administration on the other, he is not so effective in representing villagers in the administration. Even though he is formally elected to represent villagers, the headman has no voice vis-à-vis the governor or the district officer. The relationship between the headman and the governor or district officer is rather asymmetrical, and until the 1970s it was not uncommon for the headman to receive standing orders from the governor and district officer. Fourth, villagers do not necessarily always take notice of the provisions of the Village Act, and tend often to just plain ignore it-a tradition with a veritable history: 'When village custom already provides an accepted alternative method of dealing with a problem where, as almost invariably, the village has no interest in altering the "status quo", no notice is taken of the village law. Certainly, no one I met in the villages knows much more about it than that it exists' (Stirling 1965: 272).

Settlements with a population of less than 150 are not villages in law, they do not have an administrative status, nor host representative bodies. According to Tütengil (1970), the law makes four different suggestions for the administration of these small rural settlements, viz. no application of the Village Act, administration of these small settlements by the headman of a nearby village (or mayor of a municipality), or, the abolition of small settlements and the resettlement of their population in new, larger settlements. In practice, many of these small rural settlements are administered according to local customs without interference of the state. The PKK was able to benefit from this administrative vacuum, and establish some kind of administration in these settlements.

The Dual Administrative System

Turkey's armed forces are not only an important political actor, continuously intervening in politics, not only by military coups, overt (in 1960, 1971, and 1980) or covert (1997), or secret operations (ranging from death-squad killings to producing fake polls for the manipulation of election outcomes), but also through established institutions with administrative agency. This makes Turkey's system of administration dual, referring to the existence of both civilian and military administrative bodies.

At the top of the military administrative system (until 2004 when it was reformed as part of the measures enacted in Turkey's move toward accession to the EU) was the State Security Council MGK (*Milli Güvenlik Konseyi*). The MGK was established by the military after the coup of 1960. The members of the National Security Council MGK were the president, the commanders of the army, gendarmerie, air force, the prime minister, and interior, foreign and defense ministers. The MGK was chaired by the president, but the powerful function of secretary performed by a military figure. Formally the MGK was meant to advise the government on matters pertinent to national security, but the institution arrogated to itself decision-making powers. Through the MGK the military supervised the government and assigned itself the task of being the guardian of the state against internal threats (Türkeş 1975); (Zürcher 1998: 303).¹⁰

The governor has similar powers to those of the military in areas under martial law, and it is not clear whether we should interpret this as the formal supremacy of a civil institution over the application of military means, or the militarization of a civil institute. This flexibility between military and civil functions of the institution of the governor in conditions of state of emergency or martial law recalls the Ottoman practice in which the governor was also the commander-in-chief over troops mobilized in his province, and, at least in the early period of the empire, personally headed these troops on military campaigns. During the life of the OHAL region, the strong linkage between governorship and security forces was reflected in the curricula of the governors. Five out of the six OHAL governors had a background in the security forces, either as head of the national police forces, or as head of provincial police forces. Only the last 'super-governor' had a career in civil administration rather than in the security forces.¹¹

The governor did not only assume military functions (under the enforcement of a state of emergency), but administrative tasks also were appropriated by the military. During the 1990s, there were several examples of high ranking officers (general or brigade commander) deciding on the evacuation of villages for reasons of security, determining freedom of movement within a province, deciding on whether and where new settlements would be constructed, even though these were all tasks within the formal authority of the governor, not the military

146

¹⁰ The 2004 reform changed the duties, functioning and composition of the MGK. It is now a consultative body, with a civilian majority and civilian Secretary General, without executive powers or unlimited access to civil institutions.

¹¹ Havri Kozakçıoğlu (OHAL governor between 1987 and 1991) had been head of police in Istanbul and reportedly received a training at Scotland Yard in 1987, the year he took office (Çelik 1994); Necati Çetinkaya (1991–1992) was head of police in the provinces of Hatay and Giresun); Unal Erkan (1992–1995), was head of police of Ankara and Istanbul); Necati Bilican (1995–1997) was director-general of the police; and Aydın Arslan (1997–1999) was head of police in the province of Diyarbakir. Gökhan Aydıner (1999–2002) was a career bureaucrat having held governorships in various provinces since 1980). The first three governors (Kozakçıoğlu, Çetinkaya and Erkan) became active in the political party, DYP, after resigning as governor. Kozakçıoğlu became Deputy Chairman of DYP in 2001, and Çetinkaya a DYP M.P. in 1995 (he also went on to become one of the founders of the AKP). Erkan was minister of state in the cabinet of Mesut Yılmaz in 1996.

(Pamukoglu 2003). While high ranking officers would usurp the authority of the governor, captains and majors sometimes usurped the authority of the district officer. Interviewees from district towns in Divarbakir told me that the district officer, officially the highest representative of the administration in a district, was in reality subordinate to the military. This power relationship between the highest civil authority in the district and the military was underlined by the fact that the military officer, when he attended meetings of the District Administrative Committee (*İlçe Idare Kurulu*), took the chair ahead of the district officer. The District Administrative Committee is responsible for coordination in the district between state institutions. Revealingly however, it was not the highest commanding officer in the district (a major, binbaşi), who directed the meeting, but a captain (yüzbaşı). The major did not consider the district officer his equal and therefore sent an officer of lower rank to the meetings of the District Administrative Committee. At meetings, the district officer addressed the captain as 'my commander' (komutanim), implying subservience.

The administrative role of the military was more pronounced in the period, especially in the provinces, of the evacuations and resettlement program than it is now. That is not to say that the dual system is no longer operative, however. The state within the state, or 'deep state' (*derin devlet*) continues to function, as noted in the EU reports on Turkey, which refer to the armed forces as continuing to 'exercise influence through a series of informal channels' (CEC 2004: 15), and regret 'persistent shortcomings' or 'insufficient progress' in several areas including 'civil-military relations' (Eurlings 2006: 6).

Constructing Administration

The construction of state administration—by which we mean the expansion of authority and the spatial refinement of administrative units and bodies—has been a constant matter of concern in Turkey. This is not an issue confined to the modern, Republican period. On the contrary, today's efforts at expanding authority and refining administrative units build upon developments made throughout the Ottoman era. At least two developments are of importance: firstly, that of direct rule (and related to that, the making of new administrative divisions), and secondly, the recognition of the village as an administrative unit. A brief discussion, drawing mainly on the work of Colin Imber, Mehdi İlhan, and Martin van Bruinessen, will help illuminate the issue (Imber 2002; İlhan 1981; Bruinessen 1988b).

Provinces as political entities (fixed territorial units with governors appointed by the sultan) did not exist in the Ottoman Empire before the last decades of the 14th century. In the early years, the Ottoman rulers divided their territory into appanages for their sons, other family members and their most important followers. Although the division of territory was not yet a system of provincial government, two of the main elements of the later system seemed to have been already in place. One was the delegation of military command, the other the grant of appanages which carried with them the obligation to perform military service.

By the late 14th century the first two administrative provinces (*vilayet*) of the Ottoman Empire had come into being: to the west of the Dardanelles lay Rumelia (*Rumeli*), comprising the land acquired in Europe (Thrace), and to the east lay Anatolia (*Anadolu*), comprising the land acquired in Asia Minor (western Anatolia). As a result of eastward expansion, a third province (the province of Rum) came into existence, with Amasya as its chief town. By the middle of the 15th century, with the annexation of Karaman, the number of provinces increased to four. A list dated 1527 shows eight provinces, with Egypt, Syria, Diyarbakir, and Kurdistan added to the first four. A list prepared in 1609 by Ayn Ali, mentions 21 provinces.¹²

Some of the new provinces were gains from expansion of the growing empire, while others were the product of administrative divisions. A pattern was thus developed: provinces initially came into being through external development, territorial acquisition, and then subsequently through the internal reorganization of this newly acquired territory. Moreover, the expansion of the empire did not always result from

148

¹² Ayn Ali was scribe and former intendant of the Ottoman imperial registry. The list of provinces was part of his work entitled *Laws of the Ottoman Dynasty, Comprising a Summary of the Contents of the Council Register*, presented to the grand vizier, Kuyucu Murad Pasha. This work comprised a 'detailed description and analysis of the administration of the Ottoman feudal timar system'. It was composed from research carried out by Ayn Ali into the law books (*kanunname*) of decrees issued by the Sultans, and three sets of registers housed in the imperial registry, most importantly, the *mufassal*, which contained tax and census data compiled in the cadastral surveys. The work of Ayn Ali marks the developing administrative sophistication of the empire, and more than that: 'Through Ayn Ali's pen, the Ottoman law books and registers (...) became archetypes of the created order' (Howard 2001).

military conquest. Rather, there was a tendency to draw neighboring territories into the empire through a system of vassalage: ruling dynasties were kept in place but obliged to pay an annual tribute and the provision of troops to the Sultan's army.

For administrative, tax and other purposes, the provinces were generally sub-divided (although there were exceptional cases in which a province was not subdivided, such as Yemen). The Ottoman-Turkish word *sancak* (or its Arabic equivalent *liva*) was the name used to refer to the sub-units or districts within a province. Command of the provinces was given to a provincial governor (*beylerbeyi*), and of the *sancaks* to a district governor (*sancak beyi*), both appointed by the state and regularly rotated (Imber 2002: 177–215; Barkey, 1994 #3: 36, 79). The provincial subdivision into *sancaks* was usually based around the town from with the *sancak* took its name. Initially, the most important factor in determining the pattern of *sancaks* was the existence of former lordships or principalities, and of areas where marcher lords had acquired territories for themselves or their followers.

In the immediate aftermath of a conquest, an Ottoman *sancak* would often retain the boundaries of the pre-Ottoman lordship. Within a generation, the inhabitants and their descendants would often have lost their non-Ottoman identity, and with their assimilation an area that had been formerly an independent principality became a standard Ottoman sancak. However, not all provinces and sancaks completely lost their separate identity-the Ottoman rulers had considerable difficulties in suppressing the dynasty of Karaman, for example. On the eastern border of the Empire, the first Ottoman survey of the sancak Amid (Divarbakir), made in 1518, designated a group of fief holders as Akkoyunlu, apparently clansman or appointees of the Akkoyunlu dynasty that had ruled the area until 1503. The Ottoman rulers sought to counterbalance the influence of these representatives of the old order. however, by also awarding fiefs in the newly acquired land to men from distant areas of the empire. The 1518 survey of Amid shows that the Akkoyunlu held fiefdoms of modest value while the highest valued fiefdom went to a man registered as hailing from Rumelia.

Independent dynasties survived in some areas of the Anatolian and Arab provinces. These were where the incumbent lords were locally too powerful for the Sultan to remove, such as the Kurdish lords. The register of 1527 makes a distinction between ten directly governed *sancaks* and seventeen indirectly governed emirates. Over time, the Ottoman Empire expanded its direct administrative control, but this was neither a smooth linear development nor an irreversible process. Several Kurdish emirates were turned into directly governed *sancaks*, only to later regain their autonomy—which itself was not assured. By way of example of this type of administrative history, the settlement and lands of Qulp (Kulp), northeast of the city of Diyarbakır, was an indirectly ruled *sancak* in 1540, according to the registers, an autonomous emirate in 1568 and again an indirectly ruled *sancak* in 1623; while Çermik, northwest of Diyarbakir city, was a directly ruled *sancak* in 1518, an autonomous emirate in 1527, again a directly ruled *sancak* from 1540 onwards, and a then again a *sancak* under indirect rule in 1632 (Bruinessen 1988a: 16–17).

Ayn Ali made a note on the formal status of these entities. In listing the *sancaks* in the province of Diyarbakir, he notes that (at the time, in 1609) Diyarbakir had ten Ottoman districts and eight districts of Kurdish lords. In these latter cases, when a lord died, the governorship did not go to an outsider, but to the deceased lord's son. In other respects, however, they resembled normal Ottoman *sancaks*, in that the revenues were registered and allocated to fief holders, who went to war under their own lords. In addition, Ayn Ali noted that there were five sovereign *sancaks* in Diyarbakır, which were outside the system of provincial government. Ayn Ali recorded similar independent districts in the province of Çıldır in the northeast of the empire and in the province of Van, where the Khans of Bitlis ruled independently until the 19th century.

Land within a *sancak* usually fell into three categories: privately owned lands, land owned by a trust, and, the largest category, land which was at the disposal of the ruler and which the sultan allocated as fiefs. The timar fief system was simple. The sultan allocated land comprising a certain number of villages to a cavalry man, who collected taxes to ensure his livelihood, and raised a retinue for war. The fiefs were categorized according to their size (Barkey 1994: 36). In general the categories timar, zeamet or has referred to value of the fief, respectively, fiefs with a value of less than 20,000 silver coins (akee), between 20,000 and 100,000 silver coins, and more than 100,000 silver coins (Imber 2002: 193-4). The smallest fief, timar, was the most common, and lends its name to the system as a whole. The allocation of land as *timar* provided the sultan with a standing cavalry army. A cavalry man had to bring with him on campaign not only his horse, but also his arms and armor, tents, and one or more armed retainers. The level of obligation was dependent on the value of the income from his timar. In the course of time, the

timar as a system for maintaining a standing army collapsed, as the *timar* was increasingly allocated not to a cavalryman but to representatives of great men, known as 'baskets' who collected taxes instead of, and for, him, without any military obligation. The result was a loss in the number of *timar* that produced warriors (Imber 2002: 208). In addition, it should be noted that the *timar* system was maintained by war, as better and larger fiefs were allocated for prowess at war. As such the system worked well when the empire was expanding, a situation which was to change in the mid-seventeenth century (Barkey 1994: 37).

Provincial and *sancak* governors were also military commanders, and the formal quasi-military powers granted to the OHAL and other governors under the state of emergency martial law can be seen as part of a heritage from Ottoman times. The abstract, political term *sancak* derives from its concrete meaning of a flag or standard: in times of war the cavalrymen holding fiefs in the *sancak would* gather, physically, under this banner. The troops of each *sancak* would than assemble as an army and fight under the banner of the governor (*beylerbeyi*) of the province. In this way, the structure of command in the battlefield mirrored the hierarchy of the provincial government. The governor was the commander-in-chief, the district governor (*sancak beyi*) commanded all cavalryman who held *timar* or *zeamet* in his sancak, the zeamet acted as officers, and the *timar* holders headed their retinues of armed men.

In the Ottoman Empire the administrative system was not so much concerned with villages but with villagers (Ortayli 2000; Yılmazçelik 1995). The village as an administrative unit, was mentioned for the first time in the Governor and District Officer Law (*Vülat-ı İzam ve Mutasarrıfını Kiram*) and District Officer and Director Duties Statute (*Kaymakamlıkların ve Müdürlüklerin Vezaifıni Şamil Talimatı*), two laws adopted in 1848 (Özefe 2001a: 6). However, a definition of a village was not given nor was it explained how a village could be established. It was the 1857 Land Code (*Arazi Kanunnamesi*) which first legally defined a village—as a settlement including a summer pasture, forest reserved for firewood, and other immovable goods. According to the 1864 Province Statute (*Vilayet Nizamnamesi*), administrative units were subdivided into province (*vilayet*), district (*sancak*), town (*kaza*), and village (*karye*), he same basic structure as today's province (*il*), district (*ilçe*), town (*bucak*), and village (*köy*).¹³ Village representation was organized to coincide with

¹³ Prior to the republic, the main language of the empire was Ottoman Turkish

CHAPTER FOUR

the community (*cemaat*) living in the village. In mixed villages—Muslim and Christian—each community had its own representation, unless a community included less than 20 houses. In 1913 villages lost their legal status again with the adoption of the 'İdare-i Umumiye-i Vilayet Kanun-u Mavakattı' (Ortayli 2000: 98–116) and were given it back again with the acceptance of the Village Law of 1924, but by that time the Ottoman Empire had ceased to exist and the Republic of Turkey had been established.

Adopted in 1871, the Province General Administration Statute (İdare-i Umumiye-i Vilayet Nizamnamesi) established an administrative link between town and village, the nahiye. The nahiye was granted administrative authority, and may be considered the Ottoman precursor to the center-village. It was a unit comprising a cluster of settlements, which, together with dependent villages and farms, was supposed to have a minimum male population of 500. Tribes could also be granted the status of *nahiye*, for example the Kîkî (Kîkan) tribe in Divarbakir, in which the tribal leader was given authority over fifty villages inhabited by the Kîkî/Kîkan tribes people (Yılmazcelik 1995: 169). The nahiye had the status of a sub-district and clustered a number of settlements. For example, Bevüssebab and surrounding settlements was granted the status of a nahiye in 1871, and the Ottoman authorities also gave the status of *nahiye* to the *Hertus*, a tribe in the region of Beytüssebab. This meant there were two administrations in the area, one headed by the Beytüssebab nahiye official, Ali Ağa, the other one headed by the leader of the Hertus tribe, Saban Ağa (Ortavli 2000: 105).14

New Villages

Refinement of the administration was not only a major concern of the Ottoman rulers, but has also been also a growing concern of politi-

⁽Osmanluca), which was Latinized during the mid-nineteenth century. Ottoman Turkish had a large Persian (Farsi) base and Arabic influence, and was composed of strands known as 'Eloquent' (Fasih), Middle (Orta), and Common (Kaba). To the mass of ordinary people using the vernacular, Eloquent Turkish, the language of the elite, the state and its legislation, was unintelligible. As part of the democratization project of the republic, Modern Turkish was established mainly on the common form (although heavily influenced by the more elite forms, such that it has changed dramatically in developing into contemporary Turkish).

¹⁴ Beytüşşebab, in today's province of Sırnak, became the site of the republic's first Kurdish uprising in 1924, less than a year after its establishment.

cians and administrators in the republican era, particularly since the 1960s, when Turkey was faced with an increasing population flow from the countryside to the cities. The entry of the issue onto the political agenda is ascribed to the person of Mustafa Ok, a prominent member of the Republican People's Party (CHP). Mustafa Ok represented the Manisa district in parliament for the CHP party during the 1960s and 1970s, occupying the post of the Minister of Village Affairs and Cooperatives (Köyişleri ve Kooperatifler Bakanlığı) in Bülent Ecevit's first coalition government, between January and November 1974. Some years before, in 1962, Mustafa Ok had written an essay on the idea of concentrating the rural population into large settlements, for which he was awarded the Yunus Nadi Prize from the newspaper Cumhuriyet. In this essay, Ok proposed to abolish all hamlets and reduce the number of villages, thereby enabling the down-scaling of administration and culture (although by the time he became minister, however, his party had already embraced the idea of establishing village-towns, based on the idea of uniting settlements, rather than concentrating their populations). In the essay 'About the Establishment of Villages' (Köylerin kurulus konusu), Ok proposed the unification of Turkey's 40,000 villages (apparently he did not count hamlets). His proposal was to bring informed specialists together and let them decide on the unification of villages into 6,000 villages or 10,000 modern villages, each of these villages being a market center, an industrial center and a cultural center for the local population.-no small task, Ok acknowledged, but, as he wrote, 'great deeds remain undone without great courage' (see Box 4.1).

Box 4.1 Extract from Newspaper Article by Mustafa Ok, 1962 (on the abolition of all small hamlets and villages and the concentration of their population in large rural settlements) (Source: Archive of the newspaper Cumhuriyet)

The Issue of Village Resettlement

We have forty thousand villages: for historical, social or religious reasons, they are spread out all over Anatolia. During the time that Anatolia was in the grip of the furious Jelali [*Celali*] insurrections, the villagers moved away from the main roads, and to defend themselves withdrew into the hills and mountains. Villages became smaller and smaller, which is a terrible form of settlement, and we almost disappeared from the land in Anatolia as a result. It could be termed a form of nomadism: 42 percent of our 71 provinces could be termed 'nomadic'.

When we talk about a solution for the education problems, we have to talk about 40,000 schools and teachers for these schools, and for healthcare, 40,000 health visitors and doctors, and the same number of health clinics. And when it comes to electricity and irrigation, the number is 40,000 again.

Road construction is the most important of all [our needs], but even if we dedicate the whole budget to this it will not be enough. Whichever need we focus on as the most important to tackle first, we simply do not have the means to provide all these basic services for 40,000 villages (...) There is no room to be optimistic as long as the number 40,000 remains. There must be a way to tackle this problem, however. Let us bring academics and experts together in order to unify villages, let them decide if and where it is possible to join villages together. They can decide if three, six or ten villages could be unified. Future industrial centers ought to be considered, big cities born in mind. How the land might be used effectively should be checked through maps, how electricity will be provided, where the main water reserves are, all this should be calculated. The new and modern villages should be established by main roads, whether six thousand or ten thousand, however many there may be.

These new and modern villages should have electricity and diesel engines to become small industrial centers, production cooperatives should be set up. Agriculture should meet with engine and water. In fact, villages should enter the market. They should have internal imports and exports. They should have a cultural center. At present, our land reform is only symbolic and our social justice system no better. This should no longer be the case. Our national wealth is not increasing as quickly as our population. Apparently, there are 6,000 villages within or around forests. The villagers have axes and goats—they are enemies of the forest! This is the reality. No villager would want to harm the forest, but if it is the case of survival they will choose to live. If we build business enterprises in or around the forest, we will no longer have to fear the goats and axes.

In the winter, our villages go into hibernation just like ants, as if we only have six months in a year in this country compared to twelve everywhere else. Remember, moreover, that half of the time of those six months is night. We have both direct (open) and indirect (hidden) unemployment. We cannot even discuss democracy and traditionalism in these conditions. Villagers will remain reactionary as long as they only go to the cities on market day and politicians will remain as demagogues so long as they do not visit the villages between one election and the next.

With a resettlement plan, we are not discovering something new, we have other examples at our disposal. Frederick the Great established Germany in this way. This is how the villages of federal Germany were unified. Israel has gone down the same path, and France, Italy and Spain too.

Let us not forget, great deeds remain undone without great courage.

This approach of Ok's was not new. Decades before, in 1937, then Prime Minister Şükrü Kaya had concluded that 'the principal shortcoming of our villages is that they are dispersed and small. It is evident that civilization (...) does not go to these small places' (Özefe 2001a: 24). No serious attempts, however, were made to alter the situation. The abolition of small settlements and concentration of the population sometimes is interpreted as part of anti-Kurdish policies in Turkey. Yet at the time, the idea of abolition and concentration was part of a shared vision of societal transformation among intellectuals from both Turkish and Kurdish backgrounds. The abolition of small settlements and the concentration of their populations in settlements of considerable size was regarded as part of the 'progress' of history. In one of the most important treatises on the Kurdish issue, 'Problems of the East' (*Doğu'nun sorunlan*, first published in 1966), M. Emin Bozarslan considers the blessings of a unification of villages in quite idealistic terms:

'The villagers will be landowners, working with pleasure, living in clean and healthy houses, literate, confident, not worrying about anything, looking at the future with confidence, and buying plentiful and nutritious foodstuffs. Sturdy and happy children are having a good time playing. They wear clean clothes and do not walk around barefoot anymore.

'The village youth is busy learning to read and write in village classrooms. They are equipped with necessary information about village development and have lessons in which they apply their knowledge. They spend their free time in the library, reading books, newspapers and magazines, increasing their knowledge and culture. From now on, they have a pen instead of a knife in their hands, a book instead of a pistol, and modern tools for production instead of a mauser. Those raised at regional schools practice agriculture, animal husbandry, viticulture, and apiculture with modern production methods and earn millions, both for themselves and for society. Doctors and engineers graduated from university will provide services to the people, illness will be left behind, free medical healthcare will protect people's life, and every person will be given the same attention and affection. Villages will be spick-and-span, with electricity, park, school, road, classroom, library, shopping center and market. Every village will call to mind the city. Electricity plants make a roaring sound and, established at rivers and brooks will provide the surroundings with light and energy, irrigation canals turn dry valleys green like emerald, tobacco, rice, cotton, cereals will all be national treasures. Village roads will make relatives come and go, modern bridges will be built over the rivers and streams, no more the people in the east will cross streams and rivers swimming. Everywhere factories and laborers working there with pleasure. Barren mountains will be covered with forests. Minerals and petrol will be extracted, all national capital will be

used for the benefit of the people. Nobody exploits anybody, the *ağalık*, a remnant from the middle ages, will be something of the past, no trace remains of *şeyhlık*, people are free, and talk and discuss without reluctance or shame about anything.

'Everywhere joy, everywhere life, no longer people will kill each other. Everyone is an associate of the other, for the benefit of society and in solidarity they have become brothers. This brotherhood is not the fraternity of religious orders and tribal fraternity, but national brotherhood. Everyday hundred, thousands, millions of newspapers will be distributed and even reach the remotest villages and everyone will read them. In each house in the East, there is radio broadcasting in its language [Kurdish], with modern toilet, water, bath, electricity and well being. In each village a doctor, midwife, and clinic will watch for free over the health of the people.'

(Bozarslan 2002: 226-7)

The kind of approach espoused by Bozarslan and like-minded intellectuals was characterized by a paradigm of modernization informed by the idea of a necessary abolition of small rural settlements and concentration of their populations in urban settlement units. In the 'official' ideology of the nation-state, however, a natural relation was assumed between modernization and the enhancement of a Turkish identity, a relation which did not entail the demise of small villages and hamlets. Small, traditional rural communities were in important ways the keepers of the Turkish identity, an issue discussed in series of publications of the sociologist İsmail Beşikçi (1991a, 1991b, 1991c). Meanwhile, Kurdish nationalists (implicitly) referred to the development of a Kurdish modernity.

Village Unification

The abolition of hamlets and small villages and the resettlement of their inhabitants in larger settlements, was the object of serious research. Several times the costs of such an enormous operation were calculated. In 1963, the year after Mustafa Ok wrote his prize-winning essay, the cost for the resettlement of the inhabitants of all villages and hamlets into 10,000 larger settlement units of 10,000 houses each costing 20,000TL per household was calculated at two trillion Turkish liras, equivalent to 120 billion US dollars (Geray 1999). Three years after the military coup of 1980—but still under the prime-ministership of retired admiral Bülent Ulusu, who had been appointed by junta-leader Kenan Evren—the Ministry of Village Affairs and Cooperatives drafted a Model Village Project (*Örnek Köy Projesi*) in which the costs were cal-

culated for the abolition of all hamlets and the establishment of their populations in larger settlements. The resettlement of the inhabitants of five hamlets ('sub-village') into a new village of 100 houses was costed at 415 million TL (1.5 million USD) per village. The total cost of this project was estimated at 4.3 trillion TL (15.6 billion USD). The inhabitants of the hamlets were supposed to pay 2 million TL or 7,000 USD per household for the privilege of their compulsory relocation into a modern settlement, which would have amounted to 200 million TL per village. The authorities would make up the remaining 215 million TL. Almost comically, it was also acknowledged that low-income villagers could not be expected to be able to find and pay 7,000 US dollars (Korkut 1987: 2–3).

Another calculation was made in 1987. The abolition of 52,000 hamlets and the concentration of the population into 10,400 villages (at an average of five hamlets per new village) was costed at about 4 billion TL (2 million US dollars) per village, totaling some 41.6 trillion TL (20 billion USD). This did not include the resources needed to create a new framework of economic activities for the resettled population (Korkut 1987: 3). Somewhat similarly, in 1993 it was claimed that the concentration of the population-into small cities of up to 100,000 people and medium sized cities of between 100,000 and 1,000,000 people—was vital in order to fight what was called the 'social fire of anarchy and disorder' that weakened the 'power and authority of the state in the Southeast' (Akın 1993: 39). Using a medical metaphor, it was argued that the problem in the region should not be regarded as a cancer to be cut away, but instead as a sick organ to be nursed back to health for the benefit of the 'national functional structure'. The small rural settlements were the cancer cells spread through the national body, and the remedy proposed the development of small and medium sized cities, to be called 'attraction centers' (cazibe merkezleri) (Akın 1993: 39-49)

Center-Villages

The idea of establishing center-villages appeared on the political scene sometime in the 1960s. Basically, the idea behind the establishment of center-villages was to identify rural settlements that could be equipped with the necessary means to perform central functions for rural settlements in the immediate vicinity. The maximum population of a center-village—including both the core settlement and surrounding dependent

settlements—was determined at 10,000. In the classification system of settlements (village, town, city, metropolis), the center-village falls within the category of *rural towns* to be administered by a sub-district director and municipality. The center-village would be given a formal administrative status and full authority over the rural settlements within its borders (like the *nahiye* in Ottoman times). The center-village did not entail a concentration of the population, but a concentration of services.

Such a concentration of services would relieve the state of the burden of having to establish services in every single settlement, as described by Mustafa Ok, and avoided the need for an expensive and complicated resettlement operation (Günaydin 2001; Güven 1974; Güven 1977; Tütengil 1975). The most important envisaged services were cultural (education) and administrative (local administration, cadastre). It was assumed that, over time, center-villages would attract migration and develop into towns (administered by a sub-district or district officer), and that as a consequence the ability of the authorities to supervise and control the countryside would improve. It was thought that the integration of rural settlements into the national grid would produce a shared socio-cultural framework (including shared language and cultural values), and was supposed to be accompanied by the assimilation of 'subcultures' into the 'national culture' (Korkut 1987; Tütengil 1975); (Doğanay 1993).

The idea to establish center-villages in Turkey on a nationwide basis was proposed in the third Five Year Development Plan, for 1973–1977, prepared by the State Planning Organization (DPT 1973). The provinces and government departments subsequently drafted their own lists of center-villages. The Ministry of Education proposed the establishment of 6,059 center-villages, the provinces 5,007, the Ministry of Village Works 4,351, and the Ministry of Agriculture 4,063 (Özefe 2001a: 71). The government determined on the (low) number of 3,546, but did make its selection of center-villages on the basis of criteria and figures reported by the provinces and various departments-including population density, quality of road connections, and available public services such as agricultural cooperatives, health clinics, schools and telephone exchanges, along with social and economic compatibility between settlements, and availability of (potential) natural resources (Geray 1977: 56). The size of the center-villages envisaged ranged widely, from 815 to 21,847 people, and the number of settlements in a sub-region dependent on a center-village from 1 to 64. About 71% of center-villages were standing villages with a *muhtar*; with just a few

(not even 0.5 %) having the status of a hamlet (Geray 1977: 56-7).

In December 1983, the Council of Ministers again decided to set about the implementation of a center-village policy, and published a list of 4,319 proposed center-villages (Korkut, 1987).¹⁵ According to this list, the smallest center-village would have a population of a mere 35 inhabitants (as compared to 815 in 1973), and the biggest, 29,374 (21,847 in 1973). The average size of the proposed center-villages and their dependent settlements was 1,402 inhabitants, with about 75% (against 71% in 1973) of center-villages having a population of less than 2,000, the minimum population needed for the establishment of a municipality. Table 4.8 extends Table 4.3 with the addition of the center-village numbers, by province, according to this 1983 proposal.

	Number	Number of Central Villages		
	No. of Villages	No. of Hamlets	Total	9
Adana	720	905	1,625	80
Adiyaman	347	647	994	41
Afyon	428	150	578	57
Ağri	559	371	930	66
Amasya	346	217	563	31
Ankara	1,075	241	1,316	140
Antalya	585	1,425	2,010	59
Artvin	475	1,798	2,073	40
Aydin	485	334	819	74
Balikesir	911	243	1,154	127
Bilecik	246	39	285	27
Bingöl	329	774	1,103	45
Bitlis	298	357	655	54
Bolu	797	988	1,785	91
Burdur	189	108	297	32
Bursa	697	97	794	76
Çanakkale	572	96	688	70
Çankiri	471	359	830	65
Çorum	744	402	1,146	81
Denizli	406	313	719	50
Diyarbakır	741	1,254	1,995	64
Edirne	255	0	255	45
Elazlğ	558	646	1,204	60
Erzincan	561	245	806	51

 Table 4.8
 Number of villages, hamlets and center-villages per province

 (Source: Doğanay 1993, pp. 6–7)

¹⁵ A further count of villages and hamlets was made in 1990, and the list of centervillages and dependent hamlets was modified in 1997.

	Number	of Rural Settl	Number of Central Villages	
	No. of Villages	No. of Hamlets	Total	g
Erzurum	1,033	488	1,521	91
Eskişehir	394	73	467	54
Gaziantep	600	276	876	77
Giresün	511	2,166	2,677	62
Gümüşhane	331	525	856	41
Hakkari	104	503	607	37
Hatay	371	394	765	51
Isparta	179	133	312	35
Içel	524	662	1,186	80
İstanbul	230	64	294	41
Izmir	646	325	971	108
Kars	778	178	956	104
Kastamonu	1,068	2,552	3,620	104
Kayseri	448	109	557	60
Kirklareli	176	22	198	22
Kirşehir	242	42	284	29
Kocaeli	235	388	623	16
Konya	842	328	1,170	166
Kütahya	599	105	704	56
Malatya	511	1207	1,718	93
Manisa	770	527	1,297	81
Maraş	479	968	1,447	84
Mardin	513	331	844	59
Mugla	401	519	920	54
Muş	369	216	585	35
Nevşehir	143	10	153	22
Niğde	290	48	338	27
Ordu	496	2,673	3,169	96
Rize	315	1,325	1,640	47
Sakarya	479	277	756	54
Samsun	868	2,127	2,995	81
Siirt	750	320	1,570	59
Sinop	425	1,465	1,890	47
Sivas	1,267	717	1,984	147
Tekirdag	268	3	271	27
Tokat	651	393	1,044	80
Trabzon	552	4,075	4,627	68
Tunceli	416	804	1,220	38
Urfa	755	1,776	2,531	68
Uşak	252	264	516	44
Van	570	466	1,036	72
Yozgat	1,267	717	1,986	92
Zonguldak	762	1,927	2,689	92 84
Total		44,319	79342	4,319
10181	35,023	44,313	79344	4,313

Table 4.8 (cont.)

160

If we group the center-villages per region and province, some 26 percent of the center-villages were planned in East and Southeast Anatolia (the Kurdistan region in Turkey)), as shown in Table 4.9 which collates the information of Tables 4.3, 4.6 and 4.8.

In table 4.10 are listed the ten provinces with the highest absolute number of center-village. The three provinces with the highest absolute number of center-village—Konya, Sivas, and Ankara—are located in central Turkey. Of the ten provinces with the highest absolute number of center-villages, five are located in central Turkey; two provinces are located in the Aegean coastal area, two in the East, and two in the Black Sea coastal areas.

The ten provinces with the highest absolute number of centervillages vary considerably. If we take the average number of settlements per center-village, Izmir has the lowest score with 9.0 settlements per center-village, while Kastamonu has the highest score with 34.81, almost four times as many. If we take the average number of hamlets per village, Ankara has the lowest score with 0.22 hamlets per village, while Ordu has the highest score with 5.39, higher by a factor of 24. Of these ten provinces, three—Ankara, Balıkesir and Izmir—are among the most developed areas in Turkey, while one, Kars, is among the least developed (Keleş 2002, 377).

A brief consideration of Table 4.10 indicates that little is to be derived from looking at the (1983) proposed implementation of the centervillage concept by reviewing just the absolute numbers of (projected) center-villages (grouped by province). Few conclusions can be drawn from this information other than that there seems to be no particular pattern in the spread of center-villages across the country when viewed as a whole. Nor is there is any obvious relationship of center-village totals to the number of inhabitants. The three biggest provinces in this respect—İstanbul, Ankara and İzmir—obviously reflect urban (metropolitan) populations, a matter that has no direct bearing on the issue of center-villages. Equally, and more interestingly perhaps, none of the three provinces with the lowest populations-Bayburt, Tunceli and Yalova-is among the ten provinces with the fewest center-villages. There is a correlation between the provinces with the highest number of proposed center-villages and those with the largest geographical area. In fact, the three largest provinces in Turkey-Konya, Sivas and Ankara-are also the provinces with the most center-villages, and in

Marmara	Aegean	Mediterranean	Central Anatolia	West Black Sea (I)	Middle and East Black Sea (II)	East Anatolia	Southeast Anatolia
İstanbul	İzmir	Adana	Ankara	Bolu	Samsun	Erzurum	Diyarbakır
(41 - 230 - 64)	(108 - 646 - 325)	(80 - 720 - 905)	(140 - 1, 075 - 241)	(91 - 797 - 988)	(81 - 868 - 2, 127)	(91 - 1, 033 - 488)	(64 - 741 - 1, 254)
Èdirne	Manisa	Hatay	Çankiri	Kastamonu	Çorum	Kars	Gaziantep
(45 - 255 - 0)	(81 - 770 - 527)	(51 - 371 - 394)	(65 - 471 - 359)	(104 - 1, 068 - 2, 552)	(81 - 744 - 402)	(104 - 778 - 178)	(77 - 600 - 276)
Tekirdağ	Aydin	Içel	Eskişehir	Zonguldak	Tokat	Ağri	Mardin
(27-268-3)	(74 - 485 - 334)	(80 - 524 - 662)	(54 - 394 - 73)	(84 - 762 - 1, 927)	(80-651-393)	(66-559-371)	(59 - 513 - 311)
Kırklareli	Muğla	Maraş	Konya	Sinop	Ordu	Erzincan	Surt
(22 - 176 - 22)	(54-401-519)	(84 - 479 - 968)	(166-842-328)	(47 - 425 - 1, 465)	(96-496-2,673)	(51 - 561 - 245)	(59-750-820)
Sakarya	Denizli	Antalya	Yozgat		Giresun	Malatya	Uria
(54 - 479 - 277)	(50 - 406 - 313)	(59 - 585 - 1, 425)	(92 - 1, 267 - 717)		(62 - 511 - 2, 166)	(93 - 511 - 1, 207)	(68 - 755 - 1, 776)
Çanakkale	Afyon	Isparta	Sivas		Trabzon	Elazig	Adiyaman
(70 - 572 - 96)	(57 - 428 - 150)	(35 - 179 - 133)	(147 - 1, 267 - 717)		(68 - 552 - 4,075)	(60 - 558 - 646)	(41 - 347 - 647)
Bursa	Uşak	Burdur	Kayseri		Amasya	Tunceli	Hakkari
(76 - 697 - 97)	(44-252-264)	(32 - 189 - 108)	(60-448-109)		(31 - 346 - 217)	(38-416-804)	(37 - 104 - 503)
Kocaeli	Kütahya		Kurşehir		Rize	Bingöl	
(16 - 235 - 388)	(56 - 599 - 105)		(29 - 242 - 42)		(47 - 315 - 1, 325)	(45 - 329 - 774)	
	Balıkesir		Nevşehir		Gümüşhane	Bitlis	
	(127 - 911 - 243)		(22 - 143 - 10)		(41 - 331 - 525)	(54 - 298 - 357)	
	Bilecik		Niğde		Artvin	Muş	
	(27 - 246 - 39)		(27-290-48)		(40 - 475 - 1, 798)	(35 - 369 - 216)	
						Van	
						(72 - 570 - 466)	
351	678	421	802	326	627	709	419
2,930	5,144	3,047	6,439	3,052	5,289	5,982	3,810
947	2,819	4,595	2,644	6,932	15,701	5,752	5,587

162

Table 4.9 Number of center-villages by region and province according to the decision of the Council of Ministers in 1983, and

CHAPTER FOUR

Province	Number of Center- Villages	Number of Villages	Number of Hamlets	Total Number of Settlements	Average Number of Hamlets per Village	Average Number of Settlements per Center- Village	Region
Konya	166	842	328	1170	0.39	7.05	Middle
Sivas	147	1276	717	1984	0.57	13.50	Middle
Ankara	140	1075	241	1316	0.22	9.40	Middle
Balıkesir	127	911	243	1154	0.27	9.09	Aegean
Izmir	108	646	325	971	0.50	9.00	Aegean
Kars	104	778	178	956	0.23	9.19	East
Kastamonu	104	1068	2552	3620	2.39	34.81	Black Sea I
Ordu	96	496	2673	3169	5.39	33.29	Black Sea II
Yozgat	92	1267	717	1986	1.78	21.59	Middle
Erzurum	91	1033	488	1521	0.47	16.71	East

Table 4.10 Provinces with the highest absolute number of center-villages according toa 1990 count (Source: Doğanay 1993)

the same order. This indicates that the provinces with the largest rural space tend to have a high number of center-villages.¹⁶

In order to use provincial statistical data in order to review the planning behind the center-village project, we need to look in more detail at the settlement structures of rural environments. If we take the center-village concept as a starting point, then we should first consider the statistical relationship between villages and center-villages. An approximate calculation of the average number of settlements per center-village is made by simply dividing the total number of settlements (79,342) by the total number of center-villages (4,319)—which yields the result of eighteen settlements for each center-village as an average. Table 4.9 lists the (twenty) provinces with an average of more than twenty settlements per center-village.

The Black Sea coastal region predominates in this list, followed by the East and Southeast Anatolian regions. In general, these are the most mountainous provinces of Turkey, a geographical factor in settlement patterns noted above (mountainous areas tend to have the a

¹⁶ The figures for these provinces for population were—İstanbul: 7,195,773, Ankara: 3,236,378, and İzmir 2,694,770; Bayburt: 107,330 Tunceli: 133,584 Yalova: 135,121 (1990 DİE census figures); regarding geographical size, Konya covers an area of 38,157km², Sivas: 28,488km² and Ankara: 25,706km².

Province	Number of Settlements per Center-Village	Region
Trabzon	68.0	Black Sea
Artvin	51.8	East
Giresun	43,2	Black Sea
Sinop	40.2	Black Sea
Kocaeli	38.9	Marmara
Urfa	37.2	Southeast
Samsun	37.0	Black Sea
Rize	34.9	Black Sea
Kastamonu	34.8	Black Sea
Antalya	34.1	Mediterranean
Ordu	33.0	Black Sea
Tunceli	32.1	East
Zonguldak	32.0	Black Sea
Diyarbakır	31.2	Southeast
Siirt	26.6	Southeast
Bingöl	24.5	East
Adiyaman	24.2	Southeast
Yozgat	21.6	Middle
Adana	20.2	Mediterranean
Elazig	20.1	East

Table 4.11 Provinces with above average settlements per center-village

higher number of hamlets). It would seem that the same topographical features that made the countryside such an effective theater of war for the PKK, the inaccessible mountain terrain, also led to a focus on the war zone in the center-village plan. State security analysts would draw obvious conclusions from this, as evidencing the argued necessity of a project of national integration at the administrative level in order to inculcate the values of the nation-state—the old problem, that is, of the perceived need to Turkify the territory. The extent to which such a conclusion would be warranted is questionable, however. A counter argument would assert that the coincidence between dispersed settlement patterns and a hospitable environment for non- or anti-national sentiment is not particularly indicative of a causal relationship between the two—rather, they both have themselves a common 'cause', which is the land, i.e. its mountains.

It is instructive to compare the list of provinces with above average settlement-to-center-village ratios to that of the provinces with the highest absolute number of hamlets. Table 10 shows that seven of the provinces with the most hamlets are located in the Black Sea regions, with two in the Kurdish Southeast and one in the Mediterranean region.

Province	No. of hamlets	Region
Trabzon	4075	Black Sea
Ordu	2673	Black Sea
Kastamonu	2552	Black Sea
Giresun	2166	Black Sea
Samsun	2127	Black Sea
Diyarbakır	1995	Southeast
Zonguldak	1927	Black Sea
Bolu	1785	Black Sea
Urfa	1776	Southeast
Adana	1625	Mediterranean

Table 4.12 Provinces with the highest absolute number of hamlets

When we compare the ten provinces with the highest absolute number of hamlets (Table 4.12) with the ten provinces with the highest absolute number of center-villages (Table 4.10), only two provinces match: Kastamonu and Ordu. This suggests a high absolute number of hamlets does not correspond per se to a high number of center-villages. However, when we compare the provinces with the highest absolute number of hamlets (Table 4.12), to those with the highest *relative* number of settlements (as compared to the number of center-villages) (Table 4.11) we find a high correlation: nine of the ten provinces with the most hamlets are also among the twenty provinces with a high ratio of settlements to center-villages (the exception being Bolu).¹⁷

This suggests that a high number of hamlets corresponds with a high relative number of settlements per center-village, a result that is fully compatible with the center-village idea of abolishing hamlets and concentrated settlement. From that perspective, a high number of

¹⁷ Five of the provinces with the most hamlets are among the top ten of provinces with a high ratio of settlements to center-villages (Trabzon, Kastamonu, Giresun, Samsun and Urfa), with a further three occupying positions in the top fifteen (Ordu, Zonguldak and Diyarbakır). Of these eight provinces, six are in the Black Sea regions, and two, Urfa and Diyarbakır in the (Kurdish) Southeast.

CHAPTER FOUR

hamlets does not correspond per se to a high number of center-villages, as that would merely reproduce a large number of settlements in areas with a large number of sub-villages. Instead, a high number of hamlets corresponds to a high number of settlements per center-village, which implies clustering. This is exactly the idea underlying the center-village concept.

Although planning was in the spirit of the idea underlying the centervillage concept, however, its implementation was not. According to a study made of the implementation of the 1983 center-village policy (Doğanay1993), the project failed, because government investments were not in accordance with its center-village policy. If the centervillage policy had been properly implemented, public services would have increased in those center-village settlements. This was not the case, as is borne out by the overall figures. Whereas the establishment of schools in rural areas as a whole increased by 5.75%, for example, the establishment of schools in center-villages increased by a paltry 0.83%; and spending on healthcare services and infrastructure in rural areas increased by 29.65%, while the increase for center-villages was rather lower at 22.35%. Instead of concentrating services in center-villages, the net result of government action was in fact to reproduce the existing scatter by distributing services over the many small rural settlements.

Village-Towns

In the previous chapter, the village-town concept was linked to the person of Bülent Ecevit, the leader of the People's Republican Party, the CHP, in the 1970s and of the Party of the Democratic Left, the DSP, in the 1980s and 1990s. The village-town idea was not his dream alone, but also part of a collective vision for a new Turkey enjoyed by the older generations of the nationalist Left. From early Republican Village Institutes to post-PKK village-towns, the revolutionary yet romantic concept of a statewide vision for the countryside, effective throughout the medium of a single, all-embracing rural plan of action—which would, its adherents believed, turn (backward) villagers into Turks—remained an efficacious ideal, one whose spirit infused the history of the republic and Turkish nationalism (a subject discussed in the following chapter).¹⁸

166

¹⁸ The Village Institutes were an attempt made in Turkey between 1937 and the mid-1940s to transform the Turkish countryside by means of a revolution in the edu-

The implementation of the idea of village-towns was totally dependent on Ecevit assuming power in government. Prior to his term at the turn of this millennium with the DSP, Ecevit had led the CHP to power three times during the 1970s, and managed to extend his political influence over the State Planning Organization, the DPT. By the time of the DPT's fourth Five Year Plan, the concept of center-villages had been erased, and replaced with that of village-towns. The idea of establishing village-towns was first mentioned (briefly) by the CHP as a part of its political program in its 1969 election campaign document (CHP 1969), and later in more detail in the election campaign documents of 1973 and 1976 (CHP 1969; 1973; 1976). These documents envisaged villagers, as bearers of national values, creating their own 'rural cities' as it were, a merger of village and city. A total of 5,000 village-towns were deemed necessary (Bulguç 1976), each of them to consist of a number of villages and hamlets and with a minimum population of 2,000 (the lower limit for the establishment of municipality).¹⁹

Regarding initial construction, the army was expected to contribute to the establishment of the village-towns, requiring, as they would, large investments in infrastructure, in particular for roads and highways (as we have seen, for example in the budgeting for the pilot project in Çavdar-Mesudiye, Ordu). It was thought that allotting parts of the construction work to the army would save costs by using a conscripted work force

cational system. Village institutes were established to train teachers for village schools, and to educate the rural population in the Turkish language and teach them the ideals of the Kemalist revolution. There were many different expectations from these institutions as agents for change in rural Turkey including bringing about a modernization of social relations, and an end to poverty and ignorance among the peasants, along with the creation of peasant intellectuals, an increase in agricultural productivity, and the spread of the Kemalist revolution in the countryside. The historical experience of the Village Institutes was rather controversial. The Village Institute system became a major focus of political and ideological debate in Turkey, especially in the 1950s and the early 1960s. Asim Karaömerlioğlu gives a good introduction in the controversies and debates attached to the Village Institutes experiences and the social and intellectual climate in Turkey from about the mid-1930s to the mid-1940s. He writes:

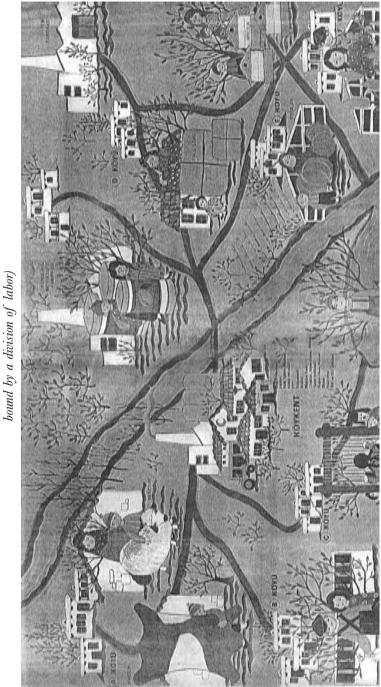
Most leftist-oriented Kemalists saw in the Village Institutes the embodiment of Kemalist populism at its highest point, whereas many right-wing politicians and intellectuals condemned the Village Institutes and made them the scapegoats for their political ambitions and anti-communist hysteria. On the other hand, some socialists such as Kemal Tahir, a famous Turkish novelist, criticized the Village Institutes as being fascistic institutions by which the Single Party regime aimed to spread its ideology. (Karaomerlioglu, 1998: 48).

¹⁹ The army was expected to contribute to the establishment of village-towns, whose construction required large investments in infrastructure, in particular for of roads and highways. It was thought that allotting parts of the construction work to the army would save costs by using its conscripted work force.

(the young men doing their required national service). This, of course, did not transpire. Regarding longer term economics, the merger of the village and the city constituted by the village-town concept was expected to rest on the modernization of agriculture (embedded in land reform and a cooperative movement), and in particular on a more effective division of labor and the development of small agro-industries (leading to increased production and an increased production range, and thus to extended job opportunities) (see Graph 4.3). The employment created by small agro-industries would, it was supposed, slow down or even stop migration to the cities, a migration which drained the villages and troubled the cities. Modernization of the village would also modernize life-styles, facilitating cultural integration of villagers into the national community (Oğuz 1976; CHP 1973; Geray 1977; Günaydin 2001; Güven 1974; Güven 1977; Topuz 1978).

In retrospect, Bülent Ecevit related the idea of the making of villagetowns to the ideas and practices of the Ottoman reformer Mithat Paşa, who, in 1865, had established what he had called a 'city-village' (*sehirköy*). Located in the Balkans, this city-village was a new settlement type based on the horizontal integration of four rural settlements. Not only were the names *village-town* and *city-town* very similar, Ecevit argued, but also their design: both Mithat Paşa's city-town and Ecevit's village-town were intended to overcome the radical division between village and city, and to lead towards the industrialization of agriculture (Ecevit 1993: 9–11).

The village-town concept was subject to fierce criticism, however, in three main areas. First, it was argued that no real administrative upscaling would be effected, since the administrative status of the villagetowns had not been clarified. No legal measures were taken to arrange the authority of village-town councils. These councils, therefore, had a legal status as associations in accordance with public law, but not a legal status in accordance with administrative law. For this reason, villagetown councils would not be able to act as administrative bodies, and village-towns could thus not be considered legally established administrative units (Özefe 2001b). Second, the village-town approach aimed at a rural-industrialization, but it was disputed whether industrialization and urbanization could be considered independent from each other. Opponents argued that the establishment of village-towns would slow down social change, envisaged as the transformation towards a modern society characterized by the coincidence of urbanization and industrialization (Geray 1977). This reflected a basic premise of modernization





theory, that urbanization and industrialization were the two processes guiding societal transformation: the village-town concept was criticized for decoupling industrialization from urbanization. (Proponents of the village-town argued the reverse, that such a decoupling was essential for the development of alternatives: the urbanization of industry had drained villages and flooded cities, and the industrialization of the countryside had the potential to turn the tide.) Third, it was argued that the concept had been proclaimed in an extremely idealistic manner and that there were problems of effective implementation in a country such as Turkey. It was argued that the idea of village-towns would only work in areas where there was a dense scatter of settlements (such as in Israel, where the agricultural-economist Halperin had envisaged a similar model), but not in Turkey where settlements were geographically distant from each other (Güven 1977).

The first village-towns were planned in 1978 in the provinces of Van and Urfa. In Van, the establishment of village-towns was linked to the development of animal husbandry, while in Urfa, the establishment of village-towns was associated with the development of irrigated agriculture (later administered by GAP). Van and Urfa are both part of the area called Kurdistan and mainly inhabited by non-Turkish populations. Van has a predominantly Kurdish population, while the population in Urfa is composed of two main groups, Kurds and Arabs. Both provinces also have international borders. Van with Iran and Urfa with Syria, and the populations on both sides of the borders maintain tribal and familial relations. These borderlands were frontier areas for the Turkish state, and the village-towns were supposed to integrate the target populations more firmly into the settlement space of Turkey, establishing closer socio-economic, cultural, and administrative links (channels) between village-town settlements and higher order centers-to which purposes the establishment of good road connections was given high priority.²⁰

²⁰ The construction of road connections in the area was developed as a separate project, the 'Reach the Villagers Project', KUP (*Köylüye Ulaşım Projesi*). The development of employment was organized in a 'Work for Villagers Project', KIP (*Köylüye İş Projesi*), which primarily consisted of the employment of (female and young) villagers for the clearing of hundreds of hectares of land covered with stones and therefore unsuitable for agriculture (using cheap labor for heavy, unskilled work without a future) (Topuz 1978: 156).

Agricultural Towns

The idea of agricultural towns, put forward by Alparslan Türkeş and his Nationalist Action Party, the MHP, resembled that of villagetowns in many respects. Nationalists on the Right thought that the development of small-scale agro-industries and the mechanization of agriculture would reanimate village life, which was believed to be the basic component of national life. Again, it was thought that the establishment of agricultural towns would slow down rural-to-urban migration and obviate the need for people to make the giant leap from village to metropolis. The nationalist Right proposed the establishment of agricultural towns encompassing eight to twelve villages, with an attraction center (cazibe merkezi) which would be the growth point of the agricultural town, the central settlement within a cluster of settlements (Türkes 1975; Yahyaoğlu 1971). Türkes suggested the establishment of 4,000 such agricultural towns (like Mustafa Ok, Türkes estimated the number of villages in Turkey at 40,000) (Türkeş 1975; Tütengil 1975). Both village-towns and agricultural towns were based on the idea of stimulating a simultaneous process of vertical integration, through the transformation of rural settlements into centers of a higher order, and the industrialization of rural entities-as advocated by Halperin and Friedmann.

Conclusions

This chapter discusses ideas and proposals that evolved during the latter part of the twentieth century for the reorganization of rural space in Turkey, in particular the concepts of village-unification, village-towns and center-villages. It is argued that these concepts, developed in the 1960s and 1970s, were aimed at taking modernization to the countryside by means of a reorganization of space, an approach that employed a focus on territory as the locus of modernization, rather than people, modernizing villages by (re)construction rather than villagers by having them migrate to cities, the conventional view on modernization. As such, this represented a proactive as opposed to laissez faire approach, and not only to modernization but also to the perceived problem of a disconnection between the urban centers and dispersed rural villages and hamlets. The existing loosely connected settlement grid was regarded as non-compatible with the idea of nation (along the horizontal axes) and the state (along the vertical axes), which were ideally characterized by high level of integration and uniformity.

The chapter presents what is essentially a historical overview of the recent evolution of the rural reorganization approach-vet these ideas remain today, at the turn of the 21st century, key-concepts in official resettlement and return programs. It is in the light of this history in general, and in terms of the center-village and village-town projects in particular, that the resettlement of Kurds evicted from their homes and villages by the military has been considered by the civil authorities during and since the 1990s. Through the concepts of village-town and center-village, Turkey could reconstitute the Kurdish issue as a developmental issue-specifically, a lack of social, economic, cultural and administrative development in the region. Resettlement of the displaced became absorbed by a rural development paradigm. However, the paradigm of rural development, effected through the establishment of village-towns and/or center-villages, became itself a contested paradigm in the southeast of Turkey, mainly because of the rise of a security paradigm. Lack of funding, in particular the World Bank non-support for village-towns in the war zone, and the identification of this model with the politician Bulent Ecevit, further undermined the model's viability.

Whether the territorial approach to modernization outlined in this chapter will reemerge remains an open question. What *is* clear is that the return-to-village issue and, more generally, the 'problem of the Southeast', as it is sometimes termed, do not go away, and nor does the imperative of nation-building in a country that is, after all, still less than a century old, and with which the issue of Kurdish nationalism in Turkey is so intimately interwoven. Indeed, the war initiated by the PKK was in many ways defined by the history of Turkish nation-building, a subject to which we now turn.

CHAPTER FIVE

SETTLEMENT ISSUE AND SETTLEMENT ACTIVITIES The Colonization of Peoples and Territories

Where is the nation? It is not there yet. Yakup Kadri Karaosmanoğlu

Today the Turkish villager is about to lose his existential self. (...) There are brothers who have forgotten their language and talk another language. There are brothers who consider it an insult if you called them Turk. It is our responsibility to construct their villages and to make our brothers talk, dress, and live like us.

Abdullah Ziya¹

Introduction

In the previous chapter a genealogy of key concepts brought us to approaches for the reorganization of rural space (new settlement types and structures). This had a history pre-dating the military coup of 1980, the subsequent growth of the PKK, its war with the Turkish state and the military response of wholesale evacuations and village destruction in large parts of the Southeast-which itself eventuated in the employment of the new settlement types and structures in civil authority plans for a rehabilitation of the region. A driving force behind the initial ideas for a reorganization of rural space was the desire for vertical integration (the development of an intermediate settlement connecting the rural grid to regional centers). In this chapter, the desire to develop a new settlement type and structure is related to ideas about nation-state building that actually emerged much earlier, in the 1930s. More specifically, this chapter will explain how the quest for nation-state building tools in the 1930s produced the idea of a new settlement type going beyond the modern rural-urban divide. This new settlement type, referred to as *rurban*, was not supposed to contribute to vertical integration (i.e. via urban centers, as was the case with the new settlement types developed in the 1960s and 1970s) but to completely erase the rural-urban divide.

¹ Karaosmanoğlu 1934: 153 and Ziya 1933.

CHAPTER FIVE

The somewhat ad hoc use of the approach of rural reorganization in attempting to set about dealing with the problem of the displaced persons and denuded territory of the Southeast in the 1990s thus in fact had its origins in a far more radical approach to the organization of socio-economic space, geo-political territory and contemporary life.

This chapter will commence with a discussion of the 1934 Settlement Act, Law Number 2510. In academic literature (particularly in Kurdish studies), Settlement Act No. 2510 has been generally regarded as a means for the colonization of Turkish Kurdistan and the assimilation of Kurds through forced and collective resettlement. This view is not necessarily wrong, but it is narrow and incomplete. The argument developed here is that Settlement Act, Law Number 2510, emerged against two different backgrounds: on the one hand, there were the policies and practices of deportation of rebellious Kurds, indeed, but on the other there was the settlement in Anatolia of Muslim populations from former Ottoman territories. The new law had the overall objective of creating a general framework for national settlement in Turkey. Although the view is not pushed here, it could be argued, somewhat against the conventional currents of thought operative in Kurdish studies, that the employment of the 1934 Settlement Act cannot be understood as an instrument to quell insurrection in the Kurdistan region, but must be analyzed as part of a larger, positive objective of creating a homeland of the Turks.

In the second part of this chapter, it is argued that the idea was rising in the 1930s that nation-building, a major preoccupation of intellectuals and politicians in the nascent country, should include the design of a new village types, intended to somehow imbue their inhabitants with 'Turkishness'. Nations come about through processes of active creation, as considered in the first chapter, and Anatolian villagers, it was believed, needed to be guided and organized so as to identify themselves as Turks, to incorporate the nation and embody its ideals, and thence become part of the body politic. This idea resulted in series of architectonical blueprints for 'the Turkish village'-to which a sociological dimension was added by the prolific thinker Nusret Kemal Köymen. Köymen saw villages (i.e. small rural settlements) as the basic cells of society, yet undermined by two processes: the coincidence of urbanization and industrialization in western modernization (alluded to in the last chapter, in connection with the development, and criticism, of the villagetown concept), and the separation of culture from civilization (to be traced back to the division in Christian thought between the sacred and the profane, the schism of the spiritual and the material—and in which, of course, the sacred spiritual was vanquished by material determinism and the industrial imperative of modernity). Köymen's imagination of the 'new village' is the subject of investigation of the last part of this chapter.

Settlement Act

The Settlement Act No. 2510 may quite possibly be the most important piece of legislation for the organization of a spatial framework for national settlement. The Bill was passed by the Turkish Parliament on June 14, 1934, and reported in the Official Newspaper (Resmi Gazette) exactly one week later, upon which the law became effective. The Act was hailed by some at the time as providing the means for nation building in Anatolia (Köymen 1934), but denounced by others later as a tool for nation destroying (Besikci 1991). It categorized Turkey's inhabitants into three groups (Articles 12, 13, and 14) and divided Turkey into three zones (Articles 2, 12, 13, and 14). The three groups were: those who spoke Turkish and were considered to be of Turkish ethnicity (Turkish speaking inhabitants of Anatolia and Turkish speaking immigrants); those who did not speak Turkish but were considered to be of Turkish ethnicity (non-Turkish speaking 'Turkish' immigrants, and—presumably—Kurds, who were deemed Turks by the new regime); and those who did not speak Turkish and were considered not to be of Turkish ethnicity (Arabs and non-Muslim minorities, the two 'others' in the East and the West). The three zones were: those areas in which it was deemed desirable to increase the density of the culturally Turkish population (Zone 1); those areas in which it was deemed desirable to establish populations that had to be assimilated in the Turkish culture (Zone 2); and all those areas which it had been decided should be evacuated for economic, political, military, or public health reasons, and where settlement was forbidden (Zone 3).

The law determined different settlement policies for different groups in different zones, and granted powers to the Minister of Internal Affairs to implement these policies. Immigrants of Turkish origin and culture were to be settled in Zone 1, predominantly areas along the international borders as well as particular parts of the Kurdish southeast. A detailed specification of a Zone 1 settlement area was made in decree number 2/12374 issued on 24–11–1939 (Box 5.1), as an area composed mainly **Box 5.1** Specification of Areas in the Southeast where it was Deemed Desirable to Increase the Density of the Culturally Turkish Population (Zone 1)

(Birinci iskan mıntıklarında toprak tevziatına dair olan talimatnamının kabulü hakkında kararname) (Source: Kökdemir 1952: 167–169)

- 1. A 20km strip alongside the railway starting in Sallar and passing or will pass Ergani, Diyarbakir, Bismil, Beşiri, Kurtalan, Baykan, Bitlis, Tatvan, Gevas, Van, and Özalp, and the train track that starts in Kurtalan and runs to the border with Iraq.
- 2. A 20km strip alongside the Fırat Bridge and the Yolçatı-Elazığ—Diyarbakir railway.
- 3. A 20km strip alongside the Divriği, Kemaliye, Erzincan, Tercan, Aşkale railway, the railway from Çobandede to Sarıkamış, and the railway from Sarıkamış to Benliahmed.
- 4. A 20km strip alongside the Malatya, Fevzipaşa, Divriği railway.
- 5. A 25km strip alongside the railway in Urfa and Mardin provinces. This railway indicates Turkey's southern (international) border (with Syria).
- 6. A 25km strip alongside the international borders with Syria, Iraq, Iran and the Soviet Union.
- The Diyarbakir—Mardin macadamized road, and the roads Diyarbakir-Siverek-Urfa-Akçale, Urfa-Birecik, Diyarbakir-Silvan-Ziyaret, Diyarbakir-Hani-Garahin-Çapakçur, Bitlis-Muş-Bulanık-Malazgırt, Muş-Hınıs, Muş-Solhan, Van-Muradiye-Hoşab and Başkale-Yüksekova.
- 8. The road from Pasinler to the Cobandede bridge and Velibaba, Eleşkirt, Karaköse, Diyadin, Doğubeyazit; the roads Karaköse-Hamurderesi-Patnos, Doğubeyazit-Muradiye, Erzurum-Taşkesen-Hınıs, Çobandede-Sarıkamış-Benliahmet-Kars, Kars-Kötek-Karabulak-Doğubeyazit-Kağızman and Tuzluca-Iğdır-Şengelgediği-Karaköse-Kağızman.
- 9. A strip of 15km alongside the macadamized roads: Elazığ-Petrek-Mameki-Seyyithan-Darboğaz-Pülümer-Mutti Bridge-Sanboğazı, Pertek Hozat-Karaoğlan-Maraşal, Çakmak-Zeyni, Gediği-Erzincan, Refahiye-Erzincan-Tercan, Erzincan-Gümüşhane, Elazığ-Palu-Bingöl-Solhan, Palu-Karakoçan-Kığı-Tercan, Elaziğ-Yolçatı-Kömürhan Bridge, Elazıg-Gezin-Maden-Ergani and Elazığ-Keban-Arapkir.
- 10. The roads Malatya-Hekimhan-Kangal-Ulaş and Pazarcık-Elbistan-Darende-Gürün-Ulaş; Elbistan-Göksün is a number one zone alongside the Divriği-Zara-Koyulhisar road.

A strip of 15km alongside Zone 1 at the Maraş-Göksun-Pınarbaşı road.

- 11. A circle of 20km around the iron mine in Divrik, the copper mine in Ergani, and the chrome mine in Guleman, and the processing plants in Malatya center and Lake Van.
- 12. A strip of 25km north and northwest of Lake Van, from Erciş to Tatvan.
- 13. A strip of 25km alongside Murat River between Palu and Muş.

of land on either side of roads and railways in the Southeast, and a 25 kilometer wide strip along the borders with Syria, Iraq, Iran and the Soviet Union. Alongside these roads, railways, and borders (strategic locations, either linking the state center with a rebellious periphery or demarcating international borders) Turkish speakers and villagers of Turkish ancestry had to be 'tied to land' (article 2 of decree 2/12374). Non-Turkish speaking inhabitants of these areas (Kurds and Arabs mainly) were to be concentrated in settlements and were not allowed to occupy more than 20% of the land.

Under the provisions of the law Kurds could be deported to Zone 2, predominantly areas in the western parts of Turkey (the fate of many Kurds from the Dersim area after a rebellion in that area was crushed in 1938). Zone 3 areas were mainly small rural areas in mountainous areas. These small rural settlements were not only considered to pose a significant security problem (supervision of the population was deemed impossible in the scatter of small settlements composed of just a few households located in areas difficult to access), but also regarded as incompatible with modernity.

Following the Turkish sociologist İsmail Beşikçi (Beşikçi 1991a), the 1934 Settlement Act has been mainly interpreted and criticized as a law intended for the assimilation of Kurds by means of forced and collective resettlement (the law was used for the forced settlement of Kurds from Sason, Zevlan, Ağri and Dersim to western Turkey). Beşikçi would later advance the argument by positing the thesis of a colonization of Kurdistan (Besikci 1991b). Although, however, the assimilation of Kurds by means of resettlement was a major concern, the law was equally concerned with the settlement and assimilation of Muslim migrants from former Ottoman territories. This is illustrated by the patchwork of decrees and laws the Settlement Act synthesized, legislation that had been adopted over the previous two decades (the 1910s and 1920s) and regulated the settlement of Muslim migrants from lost territories as well as Kurdish deportees (Kökdemir 1952). These laws and decrees included, among others, two settlement acts. The two settlement acts—one passed on the May 31, 1926 (İskan Kanunu No. 885) and the other two months later, on August 1, 1926 (İskana Ait Muhtira)—were mainly concerned with spelling out the conditions for the settlement of immigrants from Greece, the Balkans, and the Soviet Union. According to these laws, those who were not considered cultural Turks ('Türk harsına dahil olmayanlar'), i.e. anarchists, spies, gypsies, or people suffering from venereal diseases) were not entitled to settlement in Turkey (Kökdemir 1952: 25–7, 192–3), a provision which was included in the 1934 Settlement Act, No. 2510. Settlement Act No. 885 also mentions the abolishment of small dispersed villages and the concentration of their populations into appropriate centers (article 3), a provision which was elaborated on in decree No. 10822, arranging the resettlement of people living in mountainous areas, passed on March 18, 1933.² So, not only should the 1934 Settlement Act be appreciated in its full context, applying to Muslim migrants from former Ottoman territories and not aimed solely at dissenting and rebellious Kurds, but also it should be recognized as sketching out the first plans for the rural reorganization program, half a century before the implementation of the first center-village projects.

Resettlement Origins of the Settlement Act

Some of the arrangements made in the settlement laws are a continuation of practices from the 1910s, the final years of the Ottoman period when nationalism had already occupied the political imagination. Ottoman authorities had tried to organize the settlement of immigrants from lost territories by establishing immigrant settlement commissions *İskan-I Muhacirin Muhacirin ve Aşair Müdiriyeti Umumiyes* (the *İskan-I Muhacirin*, later renamed *Muhacirin ve Aşair Müdiriyeti Umumiyesi*) which determined areas appropriate for settlement, and, if deemed desirable, made various grants to the Muslim immigrants, including land, livestock, seeds, and dispensation from taxes and military conscription (Doğanay 1996; Dündar 2001: 177–200).³ A dispersal of populations characterized the

² Some laws and decrees *were*, of course, aimed at Kurds—two 1927 laws, for example, Laws No. 1097 and No. 1178, which were explicitly designed to deport Kurds, from Beyazit and Diyarbakir. Law 1097, the Law on the Deportation of Some Individuals from Eastern Zones to Provinces in the West (*Bazi Eşhasin Şark Mıntakasından Garp Vilayetlerine Nakline Dair Kanun*), arranged for the deportation of 14,000 families from Beyazit to provinces in the West (Kökdemir 1952: 28–9); under the provisions of Law 1178, about 500 people from Diyarbakir who had knowledge of or were actively involved in (*bil-fül*) the Şeyh Said uprising were deported to Izmir, Aydın, Manisa, Antalya, and Bursa (Beysanoglu 2001b: 1026; Kökdemir 1952: 30–1). Law 1178 gives the Council of Ministers authority to the to implement the provisions of Law 1097 (*1097 Numarah Kanun Hükmünün fe'ine Icra Vekilleri Heyetinin Mezun Olduğuna dair Kanun*).

³ The Turkish word *muhacir* is translated here as *immigrant*, to denote people coming from lost provinces into the shrinking (rump) Ottoman Empire, or from the 'outlying' lands of the old empire into the new nation-state of Turkey (essentially, that is, people

late Ottoman settlement politics. Albanian and Bosnian immigrants for example, were settled in a dispersed pattern across Middle and Eastern Anatolia, where they were not allowed to form more than 10% of the local population in any one area. Kurds who had fled from the East (a front with the Russian army) or who had been deported by Ottoman military authorities for security reasons were transported to Middle and Western Anatolia. The Kurdish migrant populations were broken up in groups not exceeding 300 persons and dispersed in such a way that they would not make up more than 5% of the population in the areas where they were resettled. Also, leaders were settled separated from their followers (Bruinessen 1997; Dündar 2001: 247). In short, resettlement practices became organized as a practice of assimilation, as part of the process of nation building.⁴

Population Movements and the Drawing of New Maps

The Ottoman Empire, we would say with today's framework of reference, was composed of many peoples—among them Turks, Kurds, Greeks, Arabs, Armenians, Bulgarians, Serbs and Albanians. Prior to the nineteenth century, however, peoples were little categorized by

coming into Anatolia), with *migrants* used to refer to those moving across it (mainly Kurds, under duress). The word *muhacir* was borrowed by Ottoman Turkish from the Arabic transliterated as *hajara*, and originating in the root *hgr* with a core meaning of 'depart'; the word *muhaci* was replaced in the 1930s by the modern Turkish *gögmen*. The use of the single English terms *immigrant* and *migrant* here covers a wide range of reasons for the movements of the peoples concerned, which might be categorized as ranging between chosen and forced. Other words which could be used would include *settlers* and the *resettled*, people who were *evacuated* or *expelled*, *evicted* or *transported*, *refugeess* and people who *escaped* or *fled*, *émigrés* and *expatriates*, people who were *repatriated* or *exchanged*, etc.—each of these nuanced terms specifying subtle distinctions in the particular socio-political situations and human motivations, but which are generally not employed here, for reasons of simplicity and brevity.

⁴ This organization of assimilation is highly unusual and very revealing of the Ottoman/ Turkish mindset. The usual practice in such cases, and, indeed, in general for all cases of immigration, does not involve a planned dispersal. Governments tend not to make special provisions for people entering the country to live, or they keep refugees in centers which have sufficient infrastructure and other resources to cope with the influx, or else near the border across which the refugees came, envisaging return (e.g. in recent years, Afghani refugees to Iran), or else, if incomers *are* dispersed, it is for other reasons (e.g. the current policy in Britain for asylum seekers, in which the aim of dispersal is to prevent any concentration of associated problems). A centrally planned assimilation policy of the kind enacted by the late Ottomans and early republicans is quite possibly unique in human history.

ethnic origin (let alone their national identity), but by religion. Religious communities, although subjected to the Sultan, were largely left alone to govern their own affairs, for which they had their own (religious) institutions. In the Ottoman countryside, Muslim and Christian communities (of different persuasions, especially Sunni, Shi'ite and Alevi, and Orthodox and Catholic) coexisted in neighboring settlements or even lived together, sharing villages—and they certainly shared towns and cities, along with other religious groups, notably Jews. Nevertheless, the composite character of the Empire found itself under siege from the emerging nationalism, especially after the European shockwave of 1848, which aimed at the political organization of society based on a coincidence of territory with national identity, and in which the territorial separation of people was a means to an end.⁵

Towards the end of the nineteenth century, nationalist movements became increasingly successful in carving out new, independent nationstates states in the Balkan provinces of the Empire (Greece, Serbia, Montenegro, Romania, Bulgaria, Macedonia, and Albania). With the Empire contracting also in the east, first squeezed by Imperial Russian, French and British expansionist ambitions, and then collapsing in the Ottoman disaster of WW1, the post-war Empire was suddenly left with only Anatolia, the remaining territory, which was proclaimed a nationstate in 1923. During this period, Anatolia had changed profoundly. The Muslim proportion of the Ottoman Empire had stood at around 60% in 1820, a proportion which had increased to 76% by 1890, and 98% by 1923 (Dündar 2001; Zürcher 1998).

In a long series of wars between 1783 and 1922 the Ottoman Empire lost the Crimea, Caucasus, and the Balkans, resulting in series of population movements which brought five to six million Muslims to Anatolia.⁶ Some 1,800,000 Muslims from the Crimea (mainly Tatar) headed to

⁵ Of the major European states, only the United Kingdom and the Russian and Ottoman Empires managed to escape relatively undisturbed in 1848, when pressure from reformers and radical politicians seeking government changes finally exploded in a series of revolutions which swept across the continent.

⁶ This was in contrast to the lost Arab provinces, which brought no significant migration to Anatolia, a fact again indicative of the crucial importance of religion (whereas Muslims fled, emigrated or were expelled from Christian Russia and the now Christian Balkan states, the Arab lands were, and remained, Muslim, so there was no compelling reason for the people to move, or be forced to move, when the land slipped out of Ottoman control).

Anatolia in the period 1783–1922. Most of them settled in western Anatolia (modern-day İstanbul, İzmir, İzmit, Bandırma, İnegöl and Eskişehir), and mid-Anatolian villages in the Eskişehir-Ankara-Konya triangle. In the period 1859–1879, about 1.5 million Muslim immigrants from the Caucasus were resettled by the authorities in the Black Sea coastal area (Sinop, Trabzon, Samsun, Adapazari, Bolu, and Bilecik). In 1877–78, about 1.5 million Muslim immigrants from the Balkans came to Anatolia and were resettled by the authorities in western Anatolia (Trakya, Bursa, Balıkesir, and Bandırma) and also in eastern Anatolia. In 1912–13 some 640,000 Muslim immigrants from the Balkans were resettled in central and western Anatolia (Tekeli 1990), mainly in the surroundings of Amasya, Tokat, Sivas, Çankırı, Adana, Aydın, İçel, Bursa, Adapazarı and İzmit (Doğanay 1996). In 1923, about 20–25% of the population in Anatolia was of immigrant origin.

Various population movements hide behind the aggregated numbers. Alexandros Pallis distinguishes seventeen separate, large population movements between 1912 and 1924 alone, which involved the total transfer of between 2,300,000 and 2,500,000 Greeks, Bulgarians and Turks, in both directions, to and from the two new Balkan states (Box 5.2). Pallis had worked as a Relief Officer in Macedonia in 1913, as Secretary General of the Refugees' Settlement Commission in Hellenic Macedonia in 1914-15, as Deputy Governor General of Salonika in 1917-18, as Hellenic Commissioner for the resettlement of Eastern Thrace and the Marmara littoral in 1919–20, and as Hellenic Delegate on the Commission for the Exchange of Populations between Greece and Turkey in 19123-24, and had been personally involved with the exchange and settlement of population in this period (Pallis 1925b: 316). His count of migrating peoples thus did not include the loss of hundreds of thousands, maybe as many as two million Armenians, who were removed, one way or another, from Anatolian soil in the East in 1914-1915 under the (Ottoman government) rule of the Committee of Union and Progress.

Box 5.2 Populations Movements to and from Anatolia between 1912 and 1924 (Source: Pallis 1925b: 317–320)

- 1. 1912. The advance of the armies of the Balkan Allies—the Greek, Serbs, and Bulgarians—resulted in a partial flight of the Muslim population of the invaded area towards Salonika/Thessalonica Of the Muslim population of Greek Macedonia, some 10,000 went over to (still) Ottoman territory as the result of this panic.
- 2. 1913. On the outbreak of the second Balkan War between Bulgaria and her former allies, a very considerable portion of the Bulgarian population in the districts to the north of Salonika/Thessalonica followed the retreating Bulgarian Army into (what became) Bulgaria. The total number of Bulgarians who migrated at this time was about 15,000.
- 3. 1913. Towards the end of that year, the whole Greek population of the Macedonian districts ceded to Bulgaria by the Treaty of Bucharest emigrated to Hellenic Macedonia. They numbered about 5,000.
- 4. 1913. A similar movement took place from the Macedonian districts ceded to Serbia. The Greeks from these districts, to the number of about 5,000 settled for the most part at Salonika/Thessalonica, Florina, and Kilkis.
- 5. 1913. At the same time the Greek population of the Caucasus, excited by the news of the Greek victories in Macedonia and by reports of free distribution of land, started to emigrate. Although the Greek government, which already had its hands full with other refugees, discouraged the movement, some 5,000 Caucasian Greeks succeeded in being admitted into Macedonia.
- 6. 1913–1914. As the result of the action of the Bulgarian government in Western Thrace, which territory had been ceded to Bulgaria by the Treaty of Bucharest, and the settlement there of Bulgarian emigrants from Macedonia, practically the whole of the Greek population were forced to emigrate. Of these, some 40,000 settled in Macedonia, with others going to Old Greece.
- 7. 1914. After the conclusion of peace between the Ottoman Empire and the Balkan states, a considerable portion of the Muslims of central and eastern Macedonia, estimated at 100,000–115,000, left for Ottoman territory, to be settled by the authorities in Eastern Thrace and on the western coast of Anatolia.
- 8. 1914. About 80,000 Greeks from Thrace and 20,000 from Anatolia were evicted and took refuge in Macedonia, where they were settled by the Greek government.
- 9. During the First World War (referred to by Pallis in 1925 as the *European War*) the Bulgarian Army occupied eastern Macedonia, and all the Greek inhabitants—to the number of 36,000—were deported to Bulgaria.

- 10. 1918. Immediately after the Armistice the survivors of the above deportation—to the number of 17,000 only—returned and were reinstated in their homes.
- 11. 1918–1919. The successive occupations of Western Thrace, Eastern Thrace, and Smyrna/İzmir by the Greek army were followed by the return of the Greeks who had been expelled from these countries in 1913–1914. The total number repatriated from Macedonia was about 140,000.
- 12. 1919–1920. In the course of 1919 the Greek government decided to remove to Greece the Greeks of south Russia and the Caucasus. Of these, 55,000 were settled in Macedonia.
- 13. 1919. After the defeat of General Wrangel by the Bolsheviks at Odessa and in the Crimea, a portion of the Russian White Army was transported to Greece. Of these, about 1,000 were settled at Salonika/Thessalonica.
- 14. 1919–1924. In 1919, a convention was signed between Greece and Bulgaria to facilitate the reciprocal emigration of the Greek and Bulgarian minorities in the two countries. Under this arrangement 27,000 Bulgarians quit Greek Macedonia for Bulgaria up to the end of 1924.
- 15. 1922–1924. Practically the whole of the Greek population of western Asia Minor and the Black Sea littoral (Pontus) took refuge in Greece. Also, immediately after the signature of the Mudania Convention by which the Allied powers agreed to surrender Eastern Thrace and Constantinople/İstanbul to the Kemalists, the greater part of the Greek and Armenian population of Eastern Thrace and a portion of the Greek inhabitants of Constantinople/İstanbul, fearing reprisals by the Turks, removed to Greece. Of these refugees, up to November 1, 1924, about 200,000 were installed in Macedonia and 120,000 in Western Thrace.
- 16. 1923–1924. The Greco-Turkish Convention for the exchange of populations was signed in January 1923. Emigration of the Greek and Muslim minorities in the two countries was compulsory, with the exemptions of the Greeks of Constantinople/İstanbul and the Turks of Western Thrace. The convention came into operation in October 1923. By November 1924, the whole of the Muslim population of Macedonia had been transferred to Turkey with the exception of a few individuals of Albanian origin for whom the Greek government had agreed to make a further exemption, amounting to 348,000 people.
- 17. 1924. In May of this year, the remnants of the Greek population of Eastern Thrace and Asia Minor began to be transferred to Greece, under the provisions of the same convention. By December 1924, when the exchange was practically completed, 150,000 Greeks (94,000 from Anatolia, 18,000 from Eastern Thrace, and 38,000 from Constantinople/İstanbul) had been transferred to Greece. Together with the population that had fled from Anatolia in the years before, their total number was estimated at 1.5 million.

In (Turkish) social science literature the proposition is maintained that the population movements gave Anatolia its Turkish imprint. (Ari 1995; Karpat 1985; Keyder 1979–1980; Lados 1932; Pallis 1925a; Pallis 1925b). This is, one might say, the received wisdom—and yet it only holds when one equates Turk with Muslim, for if one takes the perspective of language, Anatolia had probably become less 'Turkish' by 1923 than it had been in 1913, or 1820 for that matter. Historically, most of the non-Muslims in Anatolia had spoken Turkish—which continued to be the case for the small, non-Muslim minorities (mainly Armenian/ Greek-Christian and Jewish) that remained after the population movements of the first quarter of the twentieth century; many of the Muslims entering Anatolia from the Balkan (mainly Greek) exchanges, however, did not speak proper (Anatolian) Turkish. And if we do not bear in mind the collapse in the meaning difference between religious and a national identity, it is difficult to explain why Turkish speaking Greeks of Anatolia, as well as Christians who were known to have been of Turkish descent, were exchanged with Greek Muslims who hardly knew any Turkish (Akarli 1998: 57). In these cases, considerations of both language and ethnicity seem to have been eschewed for those of religion.⁷

The 'Turkish-Greek' Population Exchange

The 1922 Nobel Prize for Peace was awarded to the polar scientist and statesman Fridtjof Nansen (1861–1930), who had interrupted his scientific career in 1905 to urge the independence of Norway from Sweden. After receiving the prize, Nansen was asked by the League of Nations to resolve a complicated dispute between Greece and Turkey, which had displaced most of the Greek-Christian population living in the southern and western coastal areas in Anatolia. Nansen decided that the best solution was a permanent 'ethnic separation' and submitted a scheme for the exchange of populations between Greece and Turkey. The resettlement involved the exchange of about 1,250,000 'Greeks' (ethnically Greek-Christians or Christians, mostly ethnically Greek),

⁷ It seems as if Turkish nationalists such as Ziya Gökalp, Ahmet Ağaoğlu, Yusuf Akçura, and to some extent Ahmet Riza and Abdullah Cevdet, were concerned with turning Muslims into Turks. They considered Muslim religious identity to be a constitutive part of and functional for the development of a Turkish national identity, a notion taken from the positivist Ernest Renan, who himself was a secularist and anti-clerical, but saw religion as a fundamental human need and social bond (Zürcher 2001).

who were living on what was now Turkish soil) for about 400,000 'Turks' (Muslims, mostly ethnically Turk), living now in the new state of Greece).⁸

The immediate background to this decision of Nansen's, and the early example of intervention and conflict resolution on the part of the forerunner of the UN, was the 1919-1922 Greco-Turkish war, essentially a nationalist battle for control of western Anatolia. Initially, a Greek army had landed in İzmir (then Smyrna) and expanded over a large area of territory in western Anatolia, before retreating again following the pivotal Battle of Sakarya in 1921. The Turks won a decisive victory in August of the following year, 1922, at Dumlupinar, near Afyon, and the Greek army, chased 400km back to Smyrna/İzmir, fled from Anatolia, the local population of Greek (and Armenian) Christians fleeing with it (the Greek and Armenian quarters of Smyrna/İzmir were destroyed in a fire that burned for four days as the Turks took the city). Peace was sealed with the Armistice of Mudyana in October (a few weeks after which the sultanate was abolished and the future course of the Republic of Turkey set). The Greeks had thus already left their Anatolian homeland by the time of Nansen's proposal for a population exchange, which in essence just accepted their displacement as a *fait accompli* and sought to regularize the situation by an agreement enabling the proper liquidation of abandoned property. (Ari 1995; Lados 1932; Millas 2001; Pallis 1925a; Pallis 1925b).

It might be argued that Nansen's approach merely recognized the reality on the ground, but the exchange could equally well be roundly criticized for legitimating and extending a separation of populations and even, in contemporary terminology, for supporting an 'ethnic cleansing'. The dubious credit for this approach to the problem could not, however, be claimed by Nansen outright. In fact, the idea of a population exchange had first been formulated as early as a decade previously, in a protocol annexed to a 1913 treaty of peace between Bulgaria and the Ottoman Empire. Among other things, this treaty provided for the exchange between the two political units of 'their'

⁸ The term 'exchange' assumes the political perspective of the states involved, between which populations move in a two-way direction. For the people concerned, however, the 'exchange' obviously tends to be experienced as a one-way movement—a (probably) undesired resettlement over which they typically have little control and in which what they have lost might in no way be compensated by what it is 'exchanged' for—and one also that is not necessarily even into the territory, dwellings, etc vacated by their 'exchangees' (who they never meet).

respective populations—Bulgarian (Christian) and Turk (Muslim) which were resident within fifteen kilometers of the common border, along its entire length (Lados 1932: 18–19). Although the population exchange was nominally voluntary, it was executed on both sides as compulsory. As a result of the exchange, 9,472 Bulgarian families were exchanged with 9,714 Muslim families (Pallis 1925a: 378).

A population exchange involving ethnic Greeks/Christians and Turks/Muslims was first considered in 1914, when the Greek Prime-Minister, Eleftherios Venizelos, and the Ottoman Minister of Foreign Affairs, Ghalib Kemal Bey, discussed population exchanges in Thrace, Smyrna/İzmir and the islands in the Aegean See. An exchange was even formally agreed upon by Venizelos and the Grand Vizier, Said Haim Pasa, during a summit in Brussels later that year-but the negotiations were abruptly terminated by the chain of events that led to the outbreak of the First World War in July/August 1914, and the agreement was never settled. It was not until some years later that the idea of a population exchange was finally discussed again and agreed upon, in 1923, after the fighting in Europe and then Anatolia had finished, during the negotiations which culminated in the Lausanne Treaty. The Greco-Turkish convention for the exchange of populations was signed in January 1923 and annexed to the Lausanne Treaty. This agreement was not voluntary, not even nominally so. People were compelled to leave the country upon receiving notice from the Mixed Commission (Karma Komisyonu), a body set up by the Greek and Turkish government specifically to determine persons required to move.

From the Greek point of view, it was argued, the solution was on the whole 'advantageous'. Most of the Greeks had already fled Asia Minor, as explained, and by accepting the compulsory emigration of the remaining population Greece had obtained the right to expel her Muslim population, in whose place the Greek authorities could settle the Greek Orthodox refugees from Turkey. Why, then, did Turkey accept the agreement, which implied that it would be obliged to accept the resettlement of Muslim Greeks, many of them not speaking Turkish, and having no affinity with Anatolia? The answer was demographic: Turkey had lost much of its population in the years of war, and whole districts in Eastern Thrace and Anatolia had become depopulated. Turkey had an interest to repopulate these waste regions as quickly as possible (Pallis 1925a: 380), and instead of a return of the Greek Orthodox, whose political loyalty was regarded as dubious at best, it could settle Muslims in their place. About 80 percent of the 'Turkish' population expelled from Greece was resettled in areas abandoned by the 'Greek' population, i.e. in Eastern Thrace and the Aegean coastal area (Lados 1932: 713).

The criterion used to determine whether a person was 'exchangeable' or not was religion rather than ethnicity, which is why the categories 'Turk' and 'Greek' should be placed in inverted commas. The exchange was not between Greeks and Turks as such, but between Orthodox Christians (mostly Greek but also Armenian?) and Muslims (mostly but not exclusively Turkish). The test of religion avoided the thorny questions of whether the Pomaks (Slav speaking Muslims of Macedonia) or the Cretan Muslims, whose mother tongue was Greek, really were Turks. The Mixed Commission had difficulties in determining the persons of Albanian origin, who were exempted from the exchange, an exemption that applied particularly to the Muslim population of Chamouria, a district in Epirus, across from Corfu. By descent these people were Greek Epirotes, but by religion Muslim (having converted to Islam in the 17th century); linguistically they were Albanian, but politically they had been loyal to the Ottoman Empire (having sided with İstanbul against the numerous Albanian insurrections) (Pallis 1925a: 380-81).

National Appropriation of Anatolia

The population movements resulted in a territorial separation of peoples based partly on ethnic origin, but primarily on religion. In the same period a Turkish nationalist discourse developed, one in which the Ottoman (Anatolian) Muslims were reinvented as 'Turks'. This term now lost the negative connotations it had had in Ottoman times and took on a positive one.⁹ As nationalist sentiment developed and finally won the day in Anatolia, the Ottoman/Turkish language also recognized this powerful force. In Ottoman Turkish, the (originally Arabic) word

⁹ In the high days of the Ottoman Empire, the word *Turk* was little used, and then in a rather derogatory way. It referred to the Turcoman nomads or, later, the unsophisticated (perceived as ignorant and uncouth) Turkish-speaking peasants of the Anatolian villages. An Ottoman gentleman from Constantinople would have regarded it an insult to be identified as a Turk (in this context, see Chapter 4, Footnote 14). The Ottomans considered themselves (identified themselves as) Muslims. The name *Turkey* was the name that Europeans had given to Anatolia, a name that only gained currency in the land to which it referred after 1923, when it was adopted as the official name of the new state.

vatan referred just to the place one was born or one was living until the 18th century, but thereafter came to acquire the meaning of 'native country', 'homeland' and 'motherland', with the connotation of the historical land of ones ancestors. At the end of the 19th century, the (also originally Arabic) word millet, which had been used in Ottoman Turkish to characterize the empire's religious communities, came to acquire the meaning of 'nation' and 'people' (from whence *milliyetçi* and *millivetcilik*, 'nationalist' and 'nationalism').¹⁰ And *ulus*—which had originally been an old Turkish word (ulus) for territory, 'country', and then used by the Mongols (as *ulus*) to mean 'empire' and also 'nation' in the sense of a people (which meaning it still carries) and then again 'reclaimed' in the Ottoman Empire between the 14th and 17th centuries (with its new, Mongol meaning and corrupted pronunciation)-was resurrected by Atatürk's Language Society in the 1930s as a 'Turkish' alternative to the 'foreign' millet, specifically to mean nation, in the modern sense of 'nation-state' (and thence, uluslararası, 'international', and with the French adjectival -al appended, ulusal, 'national') (Mardin 1997; Nalcaoğlu 2002; Lewis 2002).

We see in this cursory glance at etymological development of the modern concept of 'nation' in the Turkish language, a culmination in the deliberate assignment of a word (ulus) for 'nation(-state)', from beginnings two centuries earlier with an expansion of identity (of *vatan*), from the locality of one's domicile or birthplace to the wider sense of a shared, historical territory and its common inheritance passed down through time, through the centuries and millennia even. But to what territory did vatan make reference exactly? What was this land of the ancestors? Even though the idea of Turkishness had gained strength during the latter half of the 19th century, at the threshold of the 20th there was still much disagreement and discord about the land the 'Turkish nation' had to claim. Most intellectuals referred to as Turkish nationalists today, from Ziya Gökalp to Yusuf Akcura, Ahmet Ağaoğlu, and Sevket Sürevva Avdemir, were pan-Turkists. For them, vatan referred to Turan, which stretched from southwest China to southeast Europe (the migratory trajectory followed by Turcoman tribes). Anatolia as

¹⁰ Even in post-WW1 Kemalist discourse, however, *millet* and *millî* ('national') seem to have referred to a 'Muslim nationalism' (a nation of Ottoman Muslims defined by contradistinction to Ottoman Christians), with little or no direct reference to ethnicity, and separately from politics (the state, *devlet*), and territory (the fatherland, *vatan*) (Zürcher 1999).

the imagined geographic core of Turkishness was an idea with little pedigree and negligible support. Only few Turkish nationalists took an Anatolian attitude prior to 1923, one of them being Halide Edib. In her article 'Let us Look After our House' (*'Evimize Bakalim'*), published in the newspaper *Vakit* of June 30, 1918, she declared Anatolia the first priority, distancing herself from the irredentist dreams of her contemporaries (although she did not openly renounce pan-Turkism, which probably would have been an act of political suicide at the time).¹¹

Realpolitik turned out to be on Halide Edib's side, however. The 'national borders' that were laid down in the 'national pact' (*misak-i millî*), adopted by the last Ottoman parliament in February 1920, were specified by the armistice lines of October 1918, and more or less delineated Anatolia. The territory of the Republic of Turkey was essentially the land that was still defended by the Ottoman army in 1918. After the establishment of the Republic, Mustafa Kemal and his comrades-in-arms practically forced the intellectual elite to become Turkish (Anatolian) nationalists. Turkish nationalists adopted Anatolia as their fatherland, but their relationship to Anatolia was hardly passionately patriotic, as reflected in the words of a contemporary journalist:

In olden times when we spoke of the nation (*millet*) we would understand the Turkish [sic] population of Rumelia. The boundaries of the *millet* would perhaps go as far as the city of Bursa or Eskişehir. Anatolia (i.e. Asia Minor) did not give us a feeling of 'wholeness'. The regional dialects were so different from one another as to make it difficult for people to understand each other. The people of Trabzon, Konya and Bitlis would not be in tune as was the case for the population of Turks from Salonika, Skopje or Maonastir. Anatolia would be remembered only when people had to be exiled from İstanbul or when another ten thousand men would be sent to their death in Albania or Yemen. (...) (F)or Turks Anatolia was the last fatherland (cited in Mardin 1997; 115).¹²

The loss of Western Thrace and the Balkan provinces, and with it any pretensions to a 'national' concept of Rumelia, was a heavy blow to the Ottoman elite. A part of the empire since the 14th and 15th centuries,

¹¹ Author of several articles and novels, Halide Edib was an active member of the Turkish Hearth (*Türk Ocak*) and Peasantist Association (*Köycülük Cemiyeti*), both established in 1918. Halide Edib herself established the Peasantist Association, which resembled the *narodniki* movement in the Russian Empire with its populist approach, focus attention on rural issues and avowed aim of releasing country-folk from the chains of backwardness and ignorance.

¹² For the Kemalist pressure on intellectuals, see Zürcher (n.d.).

the area lay in close proximity to the imperial capital, and also between the empire and the modern West. For two centuries, since the retreat of Ottoman forces into the southern part of the Balkan Peninsular, it had also constituted the border between Islam and Christendom. Indeed, the loss of the empire's remaining stake in Europe concluded a long decline in its fortunes in the continent and symbolized the passing of former glories, when Hungary had been taken and the walls of Vienna reached in the 16th century during Ottoman zenith under Suleiman the Magnificent (Kanuni Sultan Süleyman). The Janissaries, the crack Ottoman fighting force, had come primarily from Rumelia, as had many, and the most powerful, of the women in the harem. In the nineteenth and into the twentieth centuries, many of the military leaders and top bureaucrats were of Rumeli stock, and even two of the first three presidents of Turkey had their origins there-the first, Mustafa Kemal Atatürk, born and raised in Selaniki/Thessalonica, in today's Greece, and the third, Mahmut Celal Bayar, whose parents came from Bulgaria. In fact, Rumelia predominated as the place of origin of Turkish nationalist leaders.

The typical Turkish nationalist, insofar as there was one, was an Ottoman Muslim man (as a woman, Halide Edib was a rare exception) although of unspecified ethnic background, possibly ethnic Circassian, Kurdish, Arab or Albanian, for example, quite probably from the Balkans, or perhaps Caucasus—but in all likelihood *not* an Anatolian Turk (Zürcher 2002: 5–6). None of the first presidents were Anatolian Turks-in addition to Mustafa Kemal and Celal Bayar, the second president, İsmet İnönü, was born to a mixed Kurdish-Turkish family from Malatya. Furthermore, when we look at those who, as writers and teachers, contributed to the development of Turkish nationalism, we are struck by the remarkable fact that none of them hailed from an area in Anatolia with an ethnic Turkish majority (Zürcher 2002). As well as Ziya Gökalp, from Diyarbakir in Kurdistan, Yusuf Akçura (1876-1933) was a Tartar from Kazan in the Russian Empire who had participated in the Russian Revolution of 1905, Ahmet Ağaoğlu (1869–1939) was born in the Caucasus, and Sevket Süreyva Aydemir was the son of migrants from the Balkans.¹³

¹³ Nazim Hikmet Ran, incidentally, regarded by many as the greatest of the republic's poets and one of the finest exponents of the (modern) Turkish language, was actually the son of a Polish immigrant, Konstantin Borzecki. Borzecki, who had fled Poland after the suppression of the revolution of 1848 in which he had participated, changed

It is clearly ironic, a paradoxical even, that the movement for an Anatolian nation-state of Turkey was fuelled by individuals who were either non-Anatolian or non-Turk, or both, neither Anatolian nor Turk. This might be accounted for in terms of the observed phenomenon whereby peripheries (of empires) influence the center and thereby determine and define the whole—similarly, for example, to the way in which Prussia on the eastern extent of Germanic Europe came to be at the ideological heart of (and the center of power in) the new Germany (Zürcher 2002b: 1). Geographically peripheral to the old empire, and actually outside the new republic, Rumelia was yet central to the development of Turkey. The phenomenon of Turkish nationalists who were non-Anatolian and/or non-Turk was most obviously embodied in a Rumelian, the towering figure of Mustafa Kemal.

After the surname law (Soyadi Kanunu, No. 2525) was passed in June 1934, the man from Salonika/Thessalonica, instigator of the republic and credited with fashioning the nation, was honored (on November 24) by being given the surname 'Atatürk', meaning father-Turk—as befitting the founding father, perhaps, but also seeming to imply that there were no Turks before him, which in a sense, of course, was the case (Akarli 1998: 58) Although Atatürk may have been the father of the nation, however, Anatolia was not his fatherland: it was, rather, his 'stepfatherland'. It is not clear when Atatürk moved from to a genuinely Turkish nationalist stance (as opposed to 'Muslim nationalist'), but he can certainly be held responsible for moving the capital to central Anatolia (Ankara), having based the resistance movement he led there in 1919. And yet emotionally, however, Mustafa Kemal remained very much attached to Rumelia. There was nothing that pleased and moved him so much as playing and singing old folk songs remembered from the land of his birth, childhood and youth (Zürcher 2002b: 11).

The encounters of Turkish nationalism and nationalists with Anatolia were not an unqualified success. Nothing reveals this more than Yakup Kadri Karaosmanoğlu's novel 'The Stranger' ('*Yaban*'), a book hailed as example of 'national literature' and later to become required reading for Turkish teenagers as part of the standard school curriculum. The main character in *Yaban* is a doctor who had joined the forces

his name in the Ottoman Empire to Mustafa Celaledin and eventually became one of the advisors of the Sultan, rising to the rank of general (*paşa*). His grandson, Nazim Hikmet later fled himself, escaping Turkey as a communist, after which he lost his Turkish citizenship and became a Polish citizen.

CHAPTER FIVE

of Mustafa Kemal in the war of 1918–1923, and who travels with a comrade-in-arms to his village in Anatolia. The visit is big disappointment. Anatolia appears to him as the end of the world:

Isn't there a better place to stay for someone who turned his back on the world than this remote corner in Anatolia? It is as if I am buried alive here (Kadri 1934: 17).¹⁴

The doctor's diagnosis of the village's inhabitants is infused with repugnancy.

[D]isability seems for almost everyone a kind of destiny. The mother of Mehmet Ali is a cripple. One of the sons of Salih Ağa has a hunchback. Zehra, the daughter of Bekir Cavuş is blind. I didn't see it myself, but according to Mehmet Ali, the wife of the *muhtar* has a disease whose name is not known, that slowly twisted her body into such a terrible contortion that it is not possible to separate her legs from her arms, or her arms from her legs. (...) Besides them, there are two crazy people [meczubu] and a dwarf in the village. (p. 19)

He describes the village as an 'ill and disabled nest'. The characters in the village are without exception repulsive, ready to betray 'the nation'. The eyes of villagers shine with pleasure after they read the leaflets thrown from airplanes, saying that they will be liberated from the gangs of Mustafa Kemal, and that the Caliphate and Sultan have taken sides with the armies fighting him, while others are ready to give themselves to whoever for a couple of coins:

Anatolia...The *mufti* advises the enemy, the village $a\check{g}a$ shows the way to the enemy, women hide deserters.... How many fighters for the fatherland have been attacked from behind? (p. 110)

The doctor is regarded as a stranger. It makes him full of fury and sadness, as this attitude denies the bonds of nationality:

However, later I understood that people from Anatolia, villagers from Anatolia, considered every stranger a 'Barbarian', just like the antique Greek named everyone but themselves 'Barbarians'. 'One day... one day, would I be able to prove them I am not a 'Barbarian'? The blood in my veins is the blood running in their veins. We speak the same language. All together, we came through the same historical and geographical roads. (...) If only I could prove we are the children of the same God! We have the same political fate, the same social bonds; we are related

192

¹⁴ Translations by the author.

to each other beyond kinship relations of brotherhood, childhood, and parenthood. (pp. 35-6)

The main character in the book is not able to communicate with the villagers. Their words come from a totally different world, as if the muttering of creatures of a different kind. This is not because they don't speak Turkish, but because they do not talk like Turks:

- If one is a Turk, how is it possible not to support Kemal Paşa?
- We are not Turks, sir
- What are you then?
- We are Muslims, elhamdülillah. (pp. 152-153)

When the reader filled with disgust and aversion, Kadri turns in anger to the public he had in mind, the Turkish intellectual. The villagers, we now understand, are in fact just victims of their situation, and it is Turkish intellectuals who are held accountable as Kadri asks rhetorically what they have done for their country and their people and upbraids them thus:

The Anatolian people had a spirit, which you could not penetrate. It had a mind, which you could not illuminate. It had a body, which you could not nourish. It had a land where it lived! You could not exploit it. You left them in the hands of ignorance, poverty, and famine. (p. 111)

Although Kadri paints a picture of the state of rural Anatolia as a slough of illness, poverty and desperation, he considers it the nation's only source of power. Anatolia, the author emphasizes, is the true and only fatherland, and the Turkish nation must rise from this arid land, or die. It is the task of the Turkish intellectuals to *create* this nation: to forge the villages into a national home and to turn peasants into Turks. A monumental task, Kadri acknowledges, since the distance between the urban elite and the rural population was enormous:

[T]he difference between a child who has studied in İstanbul and one who has studied in an Anatolian village is greater than that between an Englishman from London and someone from the Punjab in India. As I write these words, my hand is shaking. (p. 36)¹⁵

¹⁵ Being neither from the Balkans nor the Crimean/Caucasus, Yakup Kadri (1889– 1974) did not himself conform to the norm (or his caricature) of the Turkish nationalist. In fact, he came from an old, aristocratic Ottoman family with vast lands in the area of Manisa, near İzmir—making him a (western) Anatolian Turk by descent—although he was born in Cairo and educated at the French School in Alexandria. Kadri studied law in İstanbul for a brief period in 1908–09, and then became prominent in the New

Kadri's Yaban takes its place in a modern tradition of Turkish literature that can be traced back to a short story written during the time of the birth of nationalism (Karabibik/Karabibik by Nabizade Nazim, 1891), which took rural social problems as its primary subject matter, including those of village poverty and ignorance; followed by The Little Pasha (Kücük Pasa by Ebubekir Hazim Tepevran, 1910), which focused, among other things, on the lack of development in Anatolia and the poor state of village schools and roads (Karaömerlioğlu 2002). The link between the literary theme of rural conditions in the Anatolian hinterland and the development of Turkish nationalism continued and grew during the early republican period, a linkage that gained considerable currency not only in art, culture and the exploration of social philosophy, but also in politics. With the one party (CHP) system operative until 1950, there were few avenues for the expression of alternative views (and even after that, a repressive climate continued to dissuade intellectuals from commenting too directly). Literature has thus had a significant role in shaping Turkey's political identity, and Yaban had a particularly important effect in the 1930s, the period when rural issues came to the fore with the 'peasantist' (köycülük) discourse. As Karaömerlioğlu writes, Yaban 'sparked great interest among the Turkish ruling elite', and, furthermore, 'many historians believe that the interest in village issues that began in the early 1930s is partly due to the impact of this novel' (Karaömerlioğlu 2002, referring (note 13) to the historical assessments in Carole Rathbun, 1972: 34; and Küçük 1985: 506).16

Literature (*Edebiyat-i Cedide*) and Dawn of the New Age (*Fecr-i Ati*) literary movements, which bridged the divide between Ottoman (Divan) and Turkish (National) literature. After going to Ankara to participate in the nationalist independence war, Kadri entered parliament as the representative of Mardin, and later Manisa. Politically a committed Kemalist who personally had a close relationship with Mustafa Kemal, Kadri was the co-founder and publisher of the Cadre (*Kadro*) journal in 1932, which aimed at the development of a scientific theory of Kemalism (see below), the year also of the publication of *Yaban*. After *Kadro* was forced to close its office, in 1934, Kadri embarked on a diplomatic career, as ambassador to several major cities, before eventually returning to parliament to represent Manissa again (1961–1965).

¹⁶ Rural realism as a school of literature became even more prominent during the peak of the 'peasantist' genre in the 1950s—notably, for example, the 1950 Our Village (*Bizim Köy*) by Mahmut Makal, a graduate of the Village Institutes, which 'exerted a shattering impact on political and intellectual circles by dramatically exposing conditions ['the abject poverty'] in villages', (Halman 2006: 16). A brutally realistic, sometimes plain grim note has also been struck in the rural life narrative of Yaşar Kemal (e.g. the trilogy, The Wind from the Plain/*Ortadirek*, 1960/63/68), whose Memed, My Hawk (*Ince Memed*, 1955) is described by Halman as the 'apogee' of the 'brave new genre' of the 'Village Novel' (ibid.: 17). Yaşar Kemal the renowned writer has also been a political activist—he was imprisoned in 1995 for an article condemning government

Building a Nation

The Faltering Revolution

Yakup Kadri had complained about the faltering of the Kemalist political project, arguing that fashion exhibitions interested the ruling elite more than the crucial problems of the country (Karaömerlioğlu, 1998). Turning 'peasants' into 'the people' was one such concern. Nusret Kemal Köymen, the founder of rural sociology in Turkey (see Box 5.3), was convinced that the settlement issue was crucial to the fashioning of a Turkish people, for the articulation of a nation. Köymen hailed Settlement Act No. 2510 as a means to societal development (he refers to the law in terms of '*soy düzeni*', a term we would translate today as 'racial' or 'ethnic order', but Köymen used the concept of *soy* in the sense of *cemiyet* meaning 'society').¹⁷

In Köymen's view, Settlement Act No. 2510 would allow for nationbuilding activities based on the principles that 1) cultural and social division and the differential grouping of populations was undesirable, and 2) a new relationship between land and people had to be created (Köymen

oppression of the Kurds and supporting the PKK—continuing a cultural tradition of literary engagement in radical politics.

¹⁷ Howard Eisenstat (2005) argues that the racial discourse in Turkey in the 1930s was fundamentally designed to act as an inclusionary rather than exclusionary. The concept of race was blended with that of nation and its main thrust directed towards inclusion. The argument is not necessarily wrong, but incomplete. As Eisenstat clearly shows, citing from a inspectorate report from 1940, the existence of a small community of some 500 Armenians, who had done nothing particularly wrong, was nevertheless considered 'not positive'. The so-called 'inclusionary' racial discourse of Turkish nationalism excluded Christians, and was mainly a project of turning Muslims into Turks. Furthermore, one may argue (e.g. following Bourdieu 1992) that all boundaries which act to define, institute and incorporate the whole necessarily accomplish this primarily by exclusion, through an (implicit) definition of what, or who, cannot join and become a member. In stating the accepted we imply the rejected, but more than that, in material terms it is only *through* rejection of the negative that the positive takes its meaning (that is, even if the intention is inclusionary, the means and thus inevitable effect is exclusionary). Related to the construction of Turkey, the argument would follow that the new nation was actually defined not so much as 'Muslim' as 'non-Christian'. Thus it was that the presence of Jews in the republic, for example, was a matter of relatively little consequence-not because their (religious/cultural/ethnic) identity as Jews was particularly accepted, but rather because it was non-threatening, not Other (so Jews might even be included as 'nominal Muslims', insofar as, and precisely because, they were not Christians). (Furthermore, following a Bourdlieun analysis, artificial boundaries are institutionalized through being naturalized: in the case of a nation-state, the population is created as a people, importantly by using the 'natural' definer of ethnicity, or, by naturalizing the definition-and thus it was that 'Turk' came to replace Moslem (non-Christian) (Bourdlieu 1992).

Box 5.3 Nusret Kemal Köymen

Nusret Kemal Köymen (1903–1964) was a learned thinker and prolific writer. His most passionate and productive years were the 1930s, in particular the period between 1932 and 1936 in which he published the journal *Ülkü* (Ideal). In his contributions to the journal Köymen critically commented upon reforms and policies that were supposed to contribute to an establishment of the Turkish nation, often expressing unorthodox views. In the June 1936 issue of his journal, Ülkü, published shortly before he left the journal, Köymen wrote:

Let us be frank. Beyond doubt our work has been beneficial if compared to doing nothing. However, our most productive work remains uncompleted and carries the risk of not yielding anything. Most of our work is like carrying water to the sea. (Köymen 1936: 299)

Born in İstanbul, Nusret Kemal adopted his surname following the 1934 Surname Act. Köymen, meaning 'village-man', is a reference to the preeminence that he attached to the village $(k \ddot{e} y)$. Others, such as İsmail Hakki Tonguç, the spiritual father of the Village Institutes, preferred to be addressed as 'Köylü İsmail'. The use of such surnames and forms of address make a political statement, as in common language, the word $k \ddot{e} y$ could (and can) have either a positive connotation of nostalgia for home and a simple life, or a derogative one, associated with crudeness and ignorance (indeed, all the negative things picked out by Kadri in *Yaban*). By identifying oneself with the village, people like Nusret Kemal and İsmail Hakki Tonguç were openly rejecting the negative aspect of $k \ddot{e} y$.

Little is known about Nusret Kemal's early life. He graduated from the prestigious Robert College High School (as, incidentally, did Bülent Ecevit a generation later), which was in Kadıköy, İstanbul, at that time a neighborhood with a relative high number of officers, aristocrats and businessmen, and a population that was religiously and ethnically mixed, including many Christians and Jews. After departing from Ülkü in 1936, Köymen went to the USA to study, graduating from the Department of Rural Sociology at the University of Wisconsin under. Professor John H. Kolb, who had founded the department. It was Kolb who supervised Köymen's thesis, 'The Village, the Unit of Societal Organization', in which Kövmen presented what he considered to be the Weltanschauung of the Turkish Revolution. Köymen summarized what he called the 'tentative synthesis' of a 'world outlook, social philosophy, and political program' in terms of the village as the primary community and basic unit of societal organization. It is important to note here is that Köymen did not consider villages as the seat of agricultural production, but of society as a whole. Cities, with their transient populations, should be the binding centers of intercourse, administration, service and culture for the villages, suggested Köymen, but not the centers of production and population. Therefore, he did not consider

Western urbanization to be an inevitable outcome of social evolution, but rather, a developmental mistake (Köymen 1937: 1–2).

Köymen was familiar with the work on rural-urban sociology of Pitirim A. Sorokin (1889–1968), the founder of the sociology department at Harvard, and the work on cities of the Chicago school sociologists Robert Park (1864-1944) and Ernest Burgess (1886-1966). He cannot, however, be said to have had very much affinity with their work, which reproduced (instead of bridging) the dichotomy between city and village. Köymen does show a clear affinity with the work of the anarchist Peter Kropotkin (1842–1921). The similarities between Kropotkin's classic, 'Fields, Factories, and Workshops', and Köymen's later, post-Ülkü work is striking. Both the anarchist Kropotkin and the nationalist Köymen reject the urbanization of industry and were convinced that nations are compelled to find the best method of combining agriculture with industry (Kropotkin 1912; Köymen 1940a). Among others with whom Kövmen felt affinity were Henry Maine (1822–1888) and Norman Frederick Grundtvig (1783–1872). The former was an English legal theorist who developed a theory of rural ethnic purity. maintaining that race was found in its purest form in villages. The latter was a Danish church leader who argued that national culture was the greatest power in a nation, and that this was to be found not in cities, but in villages. To Kövmen, rural sociology had to study such societal issues as the 'national being or existence' and its relationship to the countryside, and not, as rural sociology had developed in the United States, to be concerned just with agricultural production and resources. Most of the work of Nusret Kemal Köymen from the 1930s on, including his thesis at Wisconsin, was centered on a single question, that of how the development of the nation was constituted in the spatial (rural-urban) and economic (agriculturalindustrial) organization of society.

In retrospect, Köymen's later writings are grouped under the general classifications of 'rural sociology' (Tütengil 1999) and the 'sociology of education and learning' (Üstel 1990), although these disciplines were not very clearly carved out or institutionalized at the time that he was writing. In his work, Köymen turns with ease from issues of education and learning to those of rural development and the integration of agriculture and industry, all for the 'elevation' (*yükseltme*) and 'revitalization' (canlandırma) of the nation. In the 1950s, Köymen's studies took him into the field of technology and agrarian development (Köymen 1955), and in 1953 he published what can be considered the first Turkish handbook in Educational Sociology (*Eğitim Sosyolojsi*). He gave lectures at (among others) the National Defense Academy (*Milli Savunma Akademisi*), the Gazi Education Institute (*Gazi Eğitim Enstitüsü*), and various teacher training colleges, and was delegated by the government to participate in research and other activities related to international forums, such as Unesco (Üstel 1990).

1934). As such, Köymen was expressing the ideology of peasantism, which was particularly concerned to find a popular nationalist base for the country in the context of what was, essentially, a state with a rural territory, a conservative culture and an agrarian economy. Recognizing the brutishness of rural poverty and very pressing needs of the people in the era of the Depression, Köymen and the peasantist movement felt that the best direction of development lay in pushing forward and extending the democratization process of the revolution of independent republican nationalism, by further promoting 'Turkishness'in the form of equality and homogeneity in the population, through a more profound appreciation and recognition of village life and the 'real' Turk in the countryside, and by land reform and new settlement patterns. Köymen thought that Settlement Act No. 2510 provided the means for the development of new settlement type, in particular because it would, he believed, help prevent social differentiation, which he saw as a bigger threat than cultural differentiation, specifically through the development of a new type of agro-industrialized village, where every family would have access to land.

New Villages

The settlements and organization of the countryside developed into a main concern for Turkish nationalists, and concerted efforts to 'nationalize' rural Turkey came to be referred to as 'internal colonization' (Barkan 1948; Anonymous 1966). Notions of (cultural) missionaries were invoked, suggesting that the rural population in Anatolia had to be 'converted' or 'civilized' (Köymen 1939a). And the nationalizing, modernizing conversion of local villagers into national subjects was considered to be contingent on the (re)organization of rural space. The architect Abdullah Ziva emphasized the nationalist mission of architecture in one of his articles in a series on village architecture published in 1933 in Ülkü, arguing explicitly in one that it was the responsibility of architects to design villages that would guide and direct their inhabitants to become Turks (Ziva 1933). For Abdullah Ziva, and many of his contemporaries-Kazim Dirik, Burhan Arif, Şükrü Çankaya-the term 'nation-building' was more than a figure of speech: they truly believed that the new environments they constructed really could turn villagers into Turks.18

¹⁸ The designers of the new model villages tended not, in fact, to be architects

The different village plans that emerged from this 'design for nation' have in common the application of geometry, which conceptualizes modern space as isotropic (uniform, everywhere the same), corresponding perfectly to the ideal of the nation, which conceptualizes its 'members' as if isomorphic units, again, as essentially the same. The homologies in architecture were supposed to contribute to the production of homologies in identity. Burhan Arif's model village (1935) consisted of identical village houses laid out on a rectangular, uniform grid that was constructed around a linear shopping street terminating at each end in a square. One square was given administrative functions and contained the buildings of the village director (nahiye müdürü) and gendarmerie; the other was given cultural functions and included such buildings as the school and village museum. Another example of the geometric approach is the 'ideal republican village' (1933) of Kazim Dirik, a former general who was inspector general (*umûmî mufettislik*) for Thrace. His ideal village was laid in perfect concentric zones for residence, health, education, sports, commerce and industry, all radiating from the center of the circular plan (Bozdoğan 2001: 101–103). Abdulah Ziya (1933) designed an ideal village laid out on a square plan. The site was a perfect square with the village square at the center. Abdulah Ziya did, however, try to combine the universal principles of science (geometry) with vernacular building materials (mud bricks, flat earth roofs), a consideration lacking in the designs of Arif and Dirik.

Citing Abdullah Ziya, Sibel Bozdoğan emphasizes that the absence of the mosque, the primary landmark in most Sunni-Muslim villages, was a strong architectural statement, affirming the secularizing agenda of the ruling elite:

Edifying and electrifying the villages never occurred to the rulers of the Ottoman Empire, with the exception of some mosques they built in Anatolian villages. These mosques had no other effect than [that of] strengthening the religious loyalty of the peasants to the sultan and thus turning the oppression of the individual to a collective oppression. The worst thing about a village mosque, which had been the only cultural and social center for the village, is that in its four walls it offers a bastion for the reactionaries who are the organizers of oppression and ignorance. (Bozdoğan 2001: 101)

by profession: Abdullah Ziya had studied at the academy of arts, Kazim Dirik was a general, and Şükrü Çankaya was a political sciences graduate and member of the peasantist department of the Ankara People's House.

The secular agenda of Turkish nationalists in the 1920s and 1930s has been discussed at length elsewhere (Bozdoğan 2001; Bozdoğan and Kasaba 1997; Zürcher 1998). Our concern here is the relationship between the making of human ecologies, of which the settlement issue is a constitutive element, and the making of the nation. This relationship has two components. The first is the general idea of the nation as a human ecology, i.e. the nation as a habitat, the metaphorical house of Halide Edib's 'Let us Look After our House' (Evimize Bakalim) or Yakup Kadri's 'House for Rent' (Kiralık Konak). The second is the existence and organization of human ecologies within the nation, i.e. the spatial organization of people and settlements within that territorial habitat. These two ideas of the nation and its association with human ecologies are closely related to two different ideas in sociology. The first-the general idea of the nation as a human ecology-involves the idea of the nation as the highest form of human ecologies, and is related to the sociological distinction between 'culture and civilization'. The second—the spatial organization of people within a territorial habitat-is related to the sociological analysis of industrialization and urbanization.

Urbanization and Industrialization

History, Köymen insists, shows that the village is the oldest societal organization and probably the oldest form of group life. He also wants us to keep in mind that, historically, both agriculture and industry existed in villages (together or separately), with little of either being situated in cities until recent times (Köymen 1937: 23, 36). Köymen argues that the first cities, the city-states, were by no means self-contained and self-sufficient communities, but rather geographically small, administrative, cultural and economic centers with many consumers and little production. They were the seat of the state rather than the whole of it. The ancient city-states (Köymen only refers to Rome by way of example) declined after they were separated from the component parts, the villages and the bulk of their productive population (ibid. 28-9). Although rural sociology had taken the word *village* as synonymous with the idea of agricultural community, this was not the inevitable outcome of history, but a peculiar characteristic of development in Western Europe, in which urbanization coincided with industrialization. The village economy may be agriculture-based, but it may perform other economic activities too (forestry, fishery, smuggling and contraband, Köymen enumerates, or gaining income as penitentiary villages, industrial villages, or tourist resorts). The village is not a unit of organization of agricultural production, but of societal organization.

For Köymen the decline of the village is strongest in the West (Western Europe and the USA), for which he gives both cultural and material explanations. Culturally, Köymen focuses on religion, viewing the history of the decline of villages as synchronous with the rise of Christianity. Like Marcel Mauss, Köymen regarded society, and in particular national society, as materially and culturally integrated: Köymen proposed that Christianity, with its separation of the spiritual (cultural) from the material, had disrupted this unity. Köymen also mentions the rise of merchant cities and the establishment of manufacturing under the control of guilds as causes for the disintegration of the village as a material and culturally integrated societal cell. It was not that village industry could not compete with the city, quite the reverse, and village cottage-industries, such as weaving in England, Flanders, and India were so resilient that the looms of village-weavers had to be demolished before urban producers could find sufficient markets for their products, and the urban appropriation of production needed to be sanctioned with armed expeditions into (against) villages. Furthermore, as Köymen describes, the effects of the enclosure movement stripped villages of their common land and caused peasants to flock to the cities, and then the Industrial Revolution of the 18th and 19th centuries, sustained by the steam-machine and protected by the state, brought about a further de-industrialization of villages. Heavy and cumbrous machines, placed near urban centers, were unsuited to decentralized production-in contrast, we may note, to the wind and water mills that had driven the earlier, Medieval industrial revolution in Europe, and also, importantly, as Köymen observes, in contrast to the modern generators of electric power (Köymen 1937: 44-48).

According to Köymen, the de-industrialization of villages in Anatolia was primarily an effect of the industrial revolution that had occurred in 19th century Europe (Köymen 1939b). Prior to this change, agriculture and industry in Anatolia had been integrated, villages the sites of a variety of industries, and many 'towns' nothing but industrial villages. When the Industrial Revolution took off in England, however, handicraft production and exports had collapsed. Water-turbines and steam engines broke the link which formerly had connected farms to industry. Agriculture gradually became the single pillar of the village economy. Subsequent governments, moreover, faced with a reduction of exports and export revenues, increased taxes in rural areas. As a result of these two developments, the rural population became all but entirely dependent on agriculture villagers were turned into peasants, forced into working and settling on wasteland and forest land. Households separated from the village and established themselves on the newly acquired land in the proximity, and beyond. Isolated houses and small rural settlements emerged, in areas difficult to access and without decent roads to connect them to each other. The Anatolian settlement structure marked by a small settlement scatter was born out of this process, Köymen thought, which he considered the main cause for social disintegration in the countryside (Köymen 1935).¹⁹

Box 5.4 Urban and Rural Modernization in the 1930s: The case of Kadro and Ülkü

The ideas of the rural sociologist and ardent nationalist Nusret Kemal (Köymen) were developed in the midst of political and social upheaval and a search for something new. Warfare and ethnic cleansing in Anatolia had characterized the latter part of the 19th and early 20th centuries; desperate poverty and hunger were widespread. Turkish intellectuals, however, were more concerned with the reality of a nationalist revolution, and frustrated by the lack of an overarching theory to explain its historical specificity and

¹⁹ Köymen thus offers a completely different account of the process of hamletization and dispersed settlement structure in Anatolia than that suggested by Ok in his article. However, both accounts do assume the same basic premise of a disintegration from an earlier, more cohesive settlement structure, and, furthermore, given that the cause for fragmentation given by Ok, the Jelali insurrections, predates Köymen's by centuries, then Köymen's and Ok's positions are by no means incompatible. It is not the intention here to consider the historical origins of the settlement structure in Turkey (the brief discussion in Section 4.3.2. suffices for present purposes). Nevertheless, it has to be said that neither Ok's nor Köymen's explanation is entirely convincing. Ok's account may be accurate as a portrayal of an initial dispersive cause, but is surely highly unlikely to be sufficient to account for the situation of Anatolia in 1950, three or four hundred years later—and seems to be conflict with Hütteroth's (1974) portrayal of inactivity in new settlement construction since *before* the Jelali insurrections (until a growth towards the end of the 19th century). Köymen's account may have merits in its depiction of the shift to a rural dependence on agriculture alone, but any increased taxes in rural areas was probably caused less by western Europe's industrial revolution than by a (re-)centralization of power in the Ottoman empire, and anyway, the Ottoman empire was growing by the latter part of the nineteenth century, led by the agricultural export sector, which does not suggest a picture of rural degeneration and disintegration (Pamuk 2004: 244, 246).

prescribe the way forward (Aydemir 1965). In coincidence with a school of thought running from Saint-Simon and Auguste Comte through Durkheim to social-evolutionism and functionalism, these Turkish nationalists were looking for a general theory that could explain the laws underlying the development of the nation and to find a way out of political instability.²⁰

In relation to this quest, two schools of thought were of particular importance, intellectual movements grouped around two different journals: *Kadro*, published by a group dominated by converted Leninists, and *Ülkü*, published by Necip Ali and Köymen. The journals represented and reflected opposing radical currents in Turkish nationalist thought that were developed in Turkey of the 1930s. *Kadro* stuck to the traditional idea of modernization as a process of urbanization in the spatial domain and industrialization in the economic domain, occurring together, in tandem. *Ülkü*, on the other hand, expressed ideas about a revalidation of modernity, going beyond the urban-rural and agricultural-industrial divide.

Kadro's Urban Industrialism

The first issue of *Kadro* appeared in January 1932 and the final issue, No. 35/36, was published just three years later, in January 1935, the editors closing down the journal after pressure from powerful persons in the CHP (in particular from the prime minister, Recep Peker). During the period of the journal's publication, its participants had tried to explore a 'scientific nationalism', one that would be able to guide the political cadre in their difficult task: the elevation of the nation. Most of *Kadro*'s subscribers were indeed cadres in the administration, employed in government institutions, especially the Ministry of Education.

Şevket Süreyya (Aydemir) was the architect and theorist of the journal. He had studied social sciences for a brief period in Moscow, a city to which he journeyed in 1921 in the company of Nazim Hikmet. Aydemir returned to Turkey soon after, and in the mid-twenties became a prominent member of the Communist Party of Turkey, publishing theoretical articles on Lenin and Leninism in the journal Light (*Aydınlık*). Another co-founder of *Kadro* was Ismail Husrev (Tökin), who had studied economics in Moscow in 1921–1922. Two other key figures in *Kadro*—Vedat Nedim (Tör) and Burhan Asaf (Belge)—had studied economics and architecture in Germany, influenced there by the *Spartakus* movement led by Rosa Luxemburg and Karl Liebknecht. In 1926, Tör took over the leadership of the Communist Party of Turkey, but when he ignored directives from Moscow and attempted

²⁰ Comte's inclination towards the discovery of such universal laws was prompted by political upheaval, the failure of the 1789 revolution to create a new France and the restoration of the monarchy. In Turkey, nationalists too feared a derailing of the revolution, a fear which was fostered by the short lived events associated with the Free Republican Party (August–November 1930).

to develop a 'nationalist line' he was ousted from his position of secretarygeneral and thrown out of the party, together with Aydemir.²¹

In the course of the 1920s, these founders of *Kadro* had evolved from Leninists into Turanists. Aydemir frequently lectured at meetings of the Turkish Hearths, a pan-Turkist network which was obliged to close in 1931. Yakup Kadri, who was the intermediary between the *Kadro* journal and the political center, in particular Mustafa Kemal (Atatürk), was one of the few participants in *Kadro* who did not have a Leninist background. Yakup Kadri had close contact with Atatürk form the outset, and discussed with him the idea of initiating a journal that would develop and disseminate a theory of national revolution in Turkey (Ertan 1994).

The key people in the *Kadro* movement held that Turkey had experienced a revolution, one that was the product of the first movement of nationalist liberation in the world. This revolution thus held a unique place in world history and could be a guide for other nations on their road to national liberation. Nevertheless, there was no general theory to explain and, more importantly, to determine priorities for policies that would make this revolution more profound (Türkeş 1999).²²

The major proposition of the participants in the Kadro movement was that the struggle between nations was the motor of history and that the industrial revolution had brought this struggle between nations to a new phase, dividing nations as either strong and industrialized, or weak and non-industrialized (Ertan 1994). The idea is a variation of Leninist historical materialism, according to which social development is based primarily on the development of productive forces. The participants in *Kadro* believed that Turkey had to industrialize in order to be able to catch up with the strong nations. But in order to prevent the emergence of a bourgeoisie and a proletariat, and its product (class struggle, the wedge that splits the nation), the *Kadro* participants were convinced that industrialization of Turkey had to be accomplished under the total control of the state. Kadro participants did not regard the state as a means to achieve social ends so much as an objective in itself, which, through the process of planning, realizes the nation (Ertan 1994).

Kadro was closed due to increasing ideological pressure from the CHP and the government., particularly Recep Peker (Necip Ali, editor of *Ülkü*, was also influential in his opposition to *Kadro*.) At that time, Recep Peker was not only the prime minister but also the general secretary of the CHP and, together with Atatürk and Ismet Inönü, a member of the General Presidential Council. He was considered to be most important ideologist of

²¹ Aydemir and Tör were alleged to have advocated that the party be liquidated and join forces with the Republican Peoples Party CHP.

²² Sevket Süreyya (Aydemir), Vedat Nedim (Tör), Yakup Kadri (Karaosmanoğlu), Ismail Husrev (Tökin) and Burhan Asaf (Belge) can be considered as the founding fathers of a nationalist or Kemalist left in Turkish politics and political theory, a Turkish predecessor of a tendency in social theory that became known as 'Third Worldism'.

the Party (Ertan 1994; Yıldız 2001: 58–63). Peker was upset by the ideological and theoretical function *Kadro* had appropriated for itself. Believing that only the party could accomplish the task of formulating the ideology of Kemalism, Peker was displeased by *Kadro*'s attempts to perform this task outside the party. Necip Ali, meanwhile, blamed the participants in *Kadro* for distorting the principles of Kemalism by misrepresenting them, in particular by placing the state above the national will rather than considering it the outcome of the national will. Prominent moderates inside the party also, such as Celal Bayar, disliked the radicalism of *Kadro*. Bayar disassociated himself especially from *Kadro*'s statism, regarding statism himself as a pragmatic means to and end, the initiation of a developmental process, which includes private enterprise, and not a means in itself (Aydin 2003).²³

Ülkü's peasantism

The first issue of *Ülkü Halkevleri Mecmuası* or simply *Ülkü* appeared in 1933. The word ülkü, literally 'ideal', is generally used to refer to the ideal of the nation—allegedly, Atatürk gave the journal its name, which was also the name of one of his foster children (Aydin 2003: 355; Bakırezer 2004). *Ülkü* was published by the Ankara People's House (*Ankara Halkevi*)—the regime established the People's Houses in 1932, the year after the closure of the *Türk Ocaklan* youth organization, with the objective of teaching the people the meaning, necessity, and ideals of the Kemalist revolution). The propagation of the principles of the new regime had to create a mass society, which in turn would serve to revive the nation (Karaömerlioglu 1998b).

The journal *Ülkü* had to play a key-role in the diffusion of the values and norms of the Kemalist regime. The inaugural issue of *Ülkü* stated its mission pathetically: '*Ülkü* is being issued to nurture the spirit of the young generation that has left the dark ages behind and is marching towards a bright future. It is issued to mobilize the revolutionary elements in society... and to establish the union of minds, hearts, and action among those committed to this great mission... In the writings, analyses, and commentaries of *Ülkü*, the ideas of republic, nation, and revolution will be primary' (cited in:

²³ Yakup Kadri, looking back, described the demise thus: 'By the end, even Atatürk himself could not stand the criticisms and rumors about *Kadro*. What was he able to do as the chief of the state? His party and government did not tolerate us because they did not understand what we advocated. The CHP thought that only it could manage this task. For instance, Recep Peker gave seminars on the Revolution in order to silence our voice' (Aydin p116). The appointment of Yakup Kadri as ambassador to Albania was the sign that Atatürk wanted *Kadro* to cease its activities. Vedat Nedim explains: 'They [Peker and others] tried to cut our connection with Çankaya [Atatürk] by having our director Yakup Kadri appointed to Albania' (quoted in: Aydin 2003: 116). On developmental issues, the participants in the movement remained influential. In 1946, long after the closure of the journal, ex-participants in the *Kadro* movement contributed to the writing of a Five Year Plan, which sketched a broad outline of a national route for development and set economic priorities.

Bozdoğan 2001: 93). In contrast to *Kadro*, which was distributed among the cadre of party and state, the bureaucratic and intellectual elite who resided for the greater part in Ankara, *Ülkü* was designed as a popular journal, and could be found in the People's Houses all over the country.²⁴

The journal was an initiative of Recep Peker and Necip Ali, but published by Nusret Kemal Köymen, who must have been appointed to the job for his capacities for theorizing. In 1936, the dominance of this troika over the journal came to a sudden end, when Recep Peker was forced to retire from his post as party secretary-general, and Necip Ali was replaced by Fuat Köprülü as the general director of *Ülkü*. Nusret Kemal Köymen also had to step aside. The journal was continued, but with a new group of writers (Aydin 2003), and eventually closed down along with the People's Houses in 1950, when the Republican Peoples Party lost power (Bozdoğan 2001).

Politically, the Journal Ülkü was part of the köycülük or 'peasantism' current in Turkish politics, and Nusret Kemal Köymen was one of its most ardent adherents. Nusret Kemal Köymen defined peasantism as both a philosophy and a craft (Tütengil 1999), some kind of a philosophy of nationalist praxis. The peasantism current was not specific to Turkey only. The eclectic ideological current had as different representatives as Walter Darre in Germany and Alexander Chayanov in Russia (Karaömerlioglu 1998a). A key element in the ideology of peasantism was the idea that rural life and the peasantry constitute the stronghold of national values and traditions. The most ardent supporters of the peasantist movement even thought that the nation was equivalent to the peasants and made rural society the focus of their interests.²⁵

Kadro vs. Ülkü

The participants in *Kadro* and *Ülkü* had a common concern: the hampering of the nationalist revolution and the question how to arouse new zeal

²⁴ When they were at their height, at the end of the 1940s, Turkey boasted nearly 500 People's Houses and about 4,500 People's Rooms, a smaller village version of the People's Houses, throughout the length and breadth of the country, although their heart was in the west of the country.

²⁵ Historically, the emergence of peasantist currents went hand in hand with the emergence of Turkish nationalism. In the first publication episode of the influential journal *Türk Yurdu* (Turkish Land), 1991–1918, the importance of peasant support for the Turkish nationalist ideology and political movement was emphasized time and again. In 1918 (formalized in 1919) the Peasantist Society (*Köycülük Cemiyeti*) was established, among the founders were many doctors. In *narodnik* style, its members decided to 'go to the people' and settled in villages in Western Anatolia. They not only worked in villages as doctors, but also tried to educate the peasants on Turkish nationalism, and struggled against the means of economic domination by landlords, such as the notorious 'black books' listing the debts of peasants also helped to organize the nationalist resistance movement against foreign invasion. Among them was Dr. Reşit Galip, later the Minister of Education in the 1930s.

among the intelligentsia, bureaucrats and party officials, and thus mobilize for a program to elevate the nation. Yakup Kadri had complained about the faltering of the Kemalist political project, arguing that fashion exhibitions interested the ruling elite more than the crucial problems of the country (Karaömerlioğlu, 1998). Köymen worried about opinions circulating within the Kemalist elite that it was better not to bother about the fate of the rural population, as that might raise expectations which could not be fulfilled and consequently create hostility against the government (Köymen 1939b). Both wanted to spur on to a new political wave. But the differences between the groups around *Kadro* and *Ülkü* were considerable. The persons gathered around *Kadro* (1932–1935) and *Ülkü*, in particular in the period the journal was directed by Peker-Ali-Köymen (1933–1936), emphasized and elaborated on different Kemalist ideas, Statism and Populism.

A main concern for the participants in Kadro was the question of the relationship between State and Nation, and the need to put a meaning to Kemalist principle of *Devletçilik* or Statism.²⁶ The journal was discredited by their opponents for the fact that they were allegedly under the influence of communism. However, the Kadro participants were more positivists than Leninists, resembling ideas of Saint-Simon, August Comte, and Ernest Renan. Augusto Comte (1798-1857), the founder of positivism, argued that societies are marked by their own linear progress. The aim of sociology, the science that would hold all other sciences together, was to discover universal laws that govern the organization (social statics) and evolution (social change) of society, a knowledge that could be used to guide social reforms (Seidman 1994). Like Saint-Simon (1798-1857), for whom he had worked as a personal secretary until their split in 1824, Comte envisaged the reorganization of society with an elite of scientists and engineers, leading an orderly process of industrialization that would create a society characterized by harmony. Ernest Renan (1823-1892), who spread the ideas of Comte, canonized the relation between science and progress and believed that the future of mankind was in the hands of an elite of superior minds who were able to understand the ideal and direction of social evolution (Lukes 1973). Intellectually, the participants in *Kadro* sought to reconcile the theory of Comte with the idea of nationalism, converting Comte's theory of social change into an evolutionary theory of the development of the nation. In the tradition of Saint-Simon, Comte, and Renan in particular,

²⁶ Statism Devletçilik or was the principle of pre-eminence of the State in the economic field. On the Third and Fourth Congress of the Republican People's Party in 1931 and 1935, the six ideological pillars of Kemalism were announced: Cumhuriyetçilik or Republicanism, Milliyetçilik or Nationalism, Devletçilik or Statism, Halkçılık or Populism, İnkilapçılık or Reformism, and Laiklik, in general translated as Secularism. Although the significance of each of these concepts in Kemalist thinking is beyond any doubt, the exact meaning and scope is at stake in debates and political struggles between different Kemalist currents (For a discussion of these principles, see Zürcher, 1998).

the *Kadro* participants believed that the development of the nation had to be entrusted to an elite with a profound understanding of the laws for national development, not as a transitory stage, but as a condition for development. This might explain why the statism of *Kadro* appeared as an aim in itself.

Like Saint-Simon and the school of that runs from Durkheim to socialevolutionism and functionalism. Comte had relied upon biology for his guiding social imagery. Although the body is an ancient metaphor for political institutions, in the work of the positivists it was used more as a general metaphor for the structure and function of society as a whole. Society was visualized as an organism, and like an organism society was thought to grow from potentiality to self-realization. Body language and the metaphor of the organism were frequently used in Köymen's publications. In his work, and that of other participants in the Ülkü journal, the idea of people as a body was linked up with that of the nation. This idea of an aggregation of people in a national body had replaced the Ottoman principle that people were organized in separate or autonomous religious communities (*millets*), only related to each other because they were part of the same territory of the Empire. Now it was thought that, to the farthest corners, people were related to each other not only because they live on the territory of the same country, but because they are part of that same national body. The idea of people as a national body appeared as a crucial conceptual entity. Many of the ideas proposed and discussed in Ülkü were concerned with the aggregation of populations to realize the ideal of the nation. More than anything else, the leading contributors to Ülkü were concerned with defining the principle of Halkçılık or Populism, squeezing the existing multitude into the oneness of the nation.²⁷

The People

According to Köymen, the most important feature of social disintegration was the dissolution of 'the people' as a social category. Out of a total national population of seventeen million, Köymen reckoned on just ten million as fitting the social category of 'the people', calculating that that different forms of differentiation produced seven million people with factional lifestyles, which excluded them from consideration. The seven million figure was made up from two million people regarded as not Turks, five million who were different for socio-economic reasons

²⁷ Halkçılık or Populism was the principle of national solidarity, also occasionally referred to, however, as *popular mobilization* (not *participation*), for example in the projects of Peoples Houses and Village Institutes in the 1930s (Zürcher 1998).

(one million belonging to the upper-layer of society and two million to the lower-layer), and a further two million people who lived in cities (Köymen 1934d). Socio-economic differentiation was born from a civilizing process in which industrialization and urbanization coincided, Köymen argued. He was particularly concerned that the number of people socio-economically determined as outside 'the people' would increase.

Köymen's account underlined the idea that the production of the social category called 'the people' is one of the most fundamental problems of nation-states (Balibar 2002: 93). He realized that a state is only able to take the form of a nation to the extent that, through a network of apparatuses and daily practices, the individual is constituted as homo-nationalis. In his 1934 publication, Populism and Peasantism (Halkçılık ve Köycülük), Köymen defined the people as: 'the majority of people who live within the borders of a country, are bound to each by culture, and have more or less the same level of income and way of life'-thereby combining elements of number, stratification, and culture. Concerning the numerical component, Köymen's did not expand on the idea that 'the people' are those who make up the majority. With regard to the element of stratification, Kövmen distinguished three layers or status-groups in society, the upper, middle, and lower layer (specified by both social and material indicators, namely 'manners' and 'income'). As indicated, Köymen considered the 'upper' and 'lower' layers as extremes differentiated from the 'the people', which was itself defined as a 'middle' layer only as the result of upward and downward differentiation. Under ideal conditions, 'the people' is a non-stratified egalitarian social body ('in the beginning there was only the people').²⁸ Köymen argued that in Turkey the two extremes—the lower and upper laver-were not vet much developed in the 1930s. He saw the development of urban-industrialism, as in Western Europe, as inclined to differentiate the populace, with in a small upper layer (bourgeoisie) and a large lower layer (proletariat), as a consequence of which the nation fragments and dissolves.

Regarding culture, Köymen distinguished between culture as lifestyle and culture as an expression of ethnicity. Within the aspect of lifestyle,

 $^{^{28}}$ The Turkish word for *middle* is *orta* and for *common* or *shared*, *ortak*. Köymen's analysis seems to collapse the distinction between the *middle* (orta) layer and a shared (*ortak*) culture.

he differentiated between urban and rural, considering rural lifestyles to be compatible with the development of the nation, but urban lifestyles not. Köymen's conception of the city was bleak. Economically, he compared it with an octopus that strangles villages and exploits their wealth, while socially, he thought that the chaotic life of the cities had given birth to all kind of clubs and associations that had invented their own traditions and provided cohesion for their members, traditions and loyalties that were a threat to the social unity of 'the people' as a whole (Köymen 1940c). Köymen did not agree with the general idea in the Western social sciences, that urbanization and industrialization lead not only to a breakdown of customary ways of rural life but also to the production of new modes of collective behavior and social cohesion (which is at the foundation of Durkheim's distinction between mechanical and organic solidarity, or Smelser's theory of social integration)-because he considered these new modes of collective behavior factional, not popular, not conducive to social cohesion. Culturally, he argued that the urban lifestyle of cities is degenerative, and thus responsible for its expression in, for example, crime. Köymen was fond of medical metaphors to describe the evil of the city. He compared the city with orthogenesis (Üstel, 1990), defined as the unstoppable growth of an organ, which damages other organs and the body (the nation) of which it is a part (Köymen 1939c). He considered urbanization a pathological process, and warned against what he considered the to be the biggest mistake of Europe, that it had allowed industry to become urbanized.

In reference to culture as an expression of ethnicity (*soy*)—carrying a socio-cultural rather than ethnic connotation—Köymen mentioned the existence of Kurdish, Laz, Circassian, Arab and other village-communities in Turkey (Köymen 1935). From the perspective of building the Turkish nation, he considered the persistence of these villages-communities problematic, being convinced of the need for ethnic identities to dissolve and a new Turkish national identity to be developed (Köymen 1934).²⁹ In reference to experiences in Mexico, where the authorities had established an institute to deal with the integration of the indigenous population, Köymen proposed the establishment of a General Direc-

²⁹ This is still assumed in development projects and policies, see for example the publication 'trends of social change in the GAP region' prepared by the Chamber of Agricultural Engineers for the Southeast Anatolia Project.

torate for Village Works (*Köy İşleri Umum Müdürlüğü*) (Köymen 1939b). The Directorate would contribute to the integration of the non-Turkish villagers via a project of alternative civilization, which would ultimately make Turkish citizens of them.³⁰

Culture and Civilization

At the basis of Köymen's critique of modernization is a critique of the separation between culture and civilization, a distinction crucial in the work of Ziya Gökalp (1876–1924). A sociologist and poet, Gökalp was enormously influential during the formative period of Turkish nationalism (above, 1.3.3). In Gökalp's work the concept of culture is inextricably connected with the concept of the nation. Culture, he argues, marks the boundaries of nations, the highest and most exalted form of political organization. In contrast to the national realm of culture, the concept of civilization is placed in the realm of universal development, marked by science and technology, and for which we would probably use the word *modernization* today. Both culture and civilization are regarded as open systems, the former open to and accessible through assimilation and the latter by appropriation.³¹

The distinction between culture and civilization goes back to the work of two thinkers by whom Ziya Gökalp was very much influenced, Emile Durkheim (1858–1917) and his nephew, Marcel Mauss (1872–1950). Gökalp considered Durkheim the most important sociologist of his time. The effect of Durkheim and Mauss on Gökalp can be traced back to an article written in 1913 in which Durkheim and Mauss critically engage with the concepts of nation and civilization. The article starts with the proposition that in studying social phenomena sociologists should

³⁰ However, Köymen also hints at the empowerment of villagers vis-à-vis the bureaucrats and reformers. He refers to the Mexican experience, where indigenous villagers who have not mastered the Spanish language have a book in which government officials must write down the promises they make. The book stays with the villagers, who can use it to enforce the implementation of these promises. The whole idea seems to suggest an unreliability of the reformer (government official) as a bottleneck in the development of the nation.

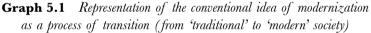
³¹ Born as a Kurd, Gökalp considered himself a Turk. He argued that a person's national identity is determined not by physical traits but cultural ones. In an illuminating analogy, Gökalp recalls that Alexander the Great said that his real father was not Philip but Aristotle, because the first was the reason for his physical existence while the second for his cultural existence (Gökalp 1922).

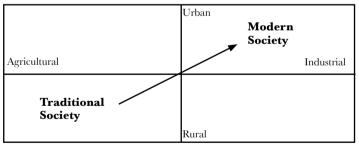
take care to relate them to a human group occupying a determinate portion of geographically representable space: 'It seems then, on first view', they write, 'that collective life can develop only within political organisms having definite contours, within strictly marked limits, that is to say, that the national life is the highest form of social phenomenon and sociology cannot know one of a higher order' (Durkheim & Mauss 1998: 152). Durkheim conceived of the nation as an integrating entity and provider of existential meaning able to inspire a sense of pride and belonging, a human association with the potential to play an integrating role in the modern world: 'Briefly, the nation was to be more than a collection of groups, sub-groups, and individuals; it also constituted a system of meaning and as such had a sacred character. (Schoffeleers 1978: 5).

Durkheim makes a proviso against national reductionism, realizing that the supra-national level (or what may be called 'international development') cannot be accounted for in terms of characteristics of separate nations. An analogy is made with collectivities formed by individuals. Interacting individuals, Durkheim posits, constitute a reality that can no longer be accounted for merely in terms of the properties of the individual actors themselves; at this order of reality, the perspective of collective life is necessary, with the nation as the highest form of such collective life. Equally, civilizations are the social facts that encompass several nations, which cannot be understood in terms the properties of the individual nations and must needs be studied at the level of the collective. Durkheim and Mauss refer to Comte, who had made the distinction between a general movement of civilization and its national particularities. Although civilization may assume a peculiar form in any one nation, it was emphasized that the essential elements could not be the product of a state or people alone, but were the product of a higher order. The distinction between nation and civilization allowed Durkheim and Mauss to reconcile the particularistic and parochial idea of the nation with the universal idea of civilization, which necessarily escapes the territorial demarcation that characterizes nations. A civilization does not have well defined limits, but passes beyond political frontiers and extends over a less easily determinable space. A civilization constitutes a territorially open milieu, with each national culture a particular form or expression of the whole (Durkheim & Mauss 1998: 153). Or, in Gökalp's literary metaphor, 'the book of civilization consists of national chapters'.

Gökalp distinguishes between two types of civilization, city (*sehir medeniyeti*) and village (*köy medeniyeti*) (Gökalp (1923) 1992: 130, 136–9). He argues that in 'the East' (what is now east and southeastern Turkey and northern Iraq), Turks were mainly settled in cities, the centers of Turkish culture, and Kurds in villages, the centers of Kurdish culture. Turks who settle in villages Kurdicize, while Kurds who settle in cities Turkify. Following Emile Durkheim and Ferdinand Tönnies, who considered the transition of rural-agricultural communities to urban-industrial society the most important process of the (our) time, Gökalp argues that modern society is an urban society (and thus, by implication, anticipated the general tendency of a Turkification of Kurds).³²

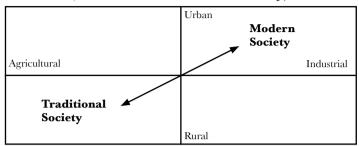
Nusret Kemal Köymen, of course, rallied against this, rejecting the idea that national society is urban. The civilization process as it had evolved—or had been allowed to evolve—in Europe, did not signify a historically determined transition from rural-agricultural communities to industrial-urban society, but instead, produced rural-agricultural communities on the one hand and urban-industrial society on the other hand as two separated social entities (and thereby creating factional interest instead of national unity). Köymen's basic approach can be summarized in a series of three graphics.





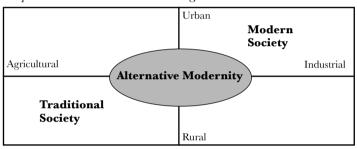
³² Durkheim encompasses the rural-agricultural/urban-industrial distinction in his mechanical/organic solidarity.

CHAPTER FIVE



Graph 5.2 Representation of modernization as a process of differentiation (between 'traditional' and 'modern' society)

Graph 5.3 Representation of an alternative modernization, as a synthesizing process in the rural/urban and agricultural/industrial matrix



Rurbans

Köymen sought a civilization that would reverse the dualism of a disintegration and scattering of rural settlements coupled with the emergence of large cities. He envisaged a new spatial settlement type, which he called 'rurbans' (Köymen 1940c). The core of the idea lay in the establishment (or rather, identification) of villages to serve as village-centers (*köy-merkezi*), centers for other villages providing public and cooperative services. These village-centers would develop nodes in a disconnected scatter of existing settlements and contribute to the development of community feeling. The village-centers were envisaged as collective facilities with communal resources. Basic tools such as hammers and chisels, planes and pliers would be available, along with tap water, Turkish baths (*hamam*) and showers, plus a small medical clinic, a meeting room, a small shop and a library situated near an administrative

office. The idea may be considered an unpolished precursor of the later center-village and village-town models, yet Köymen was convinced that they represented a synthesis of agriculture and industry which would provide the necessary economic foundation for the establishment of the new spatial settlement type, the *rurban*.

Inspired by both the anarchist Kropotkin, to whom Köymen gives credit for inventing the concept of 'agro-industry', and the car tycoon Henry Ford, Köymen postulated the idea of the development of village-industries (köycü endüstri) or agro-industries (agro-endüstri) (Köymen 1936). Köymen used the concept of village-industry to refer the establishment in villages of basic industries-simple industrial forms that were essentially upgraded cottage industries, or, forms of craftsmanship with a more 'business-like' organization (Köymen 1934d; Köymen 1936b; Köymen 1936c). Agro-industry, on the other hand, encompassed a vertical integration of agriculture and industry, meaning the agricultural production of primary products for industrial processing. Köymen considered Henry Ford a pioneer in the development of village-industries, as he had established twenty village plants near his main factory in Detroit (Köymen 1940b), and also of agro-industries, since he was a key figure in the movement seeking agricultural sources for the primary products that fed industry (Köymen 1940a).

These ideas of Nusret Kemal Köymen were not isolated thoughts, it should be added, but took their place in a tradition of social philosophy that challenged the modernization process, arguing that the coincidence of urbanization and industrialization was not only not the only format for progress, but that it was even a wrong one. In this Nusret Kemal Köymen shares his critique of modernization with many different thinkers, including, as well as Peter Kropotkin, Mao Zedong, Haim Halperin, and John Friedmann.

Conclusions

In this chapter the term *resettlement* has been used as referring originally to the so-called transfer of populations between different political entities by international agreement, although perhaps also covering informal migration due to or enforced by political changes (such as Muslim Circassians moving to Anatolia following Russian takeover of the territory they had inhabited). That is, 'resettlement' was something done to people by arrangement between states (be they empires, nations, etc.)—with the proviso that some people may be considered as having 'actively' resettled, compelled by political changes although not actually resettled by anyone/anything as such. Tens of thousands of Anatolian Greeks are described falling into this (active) category in reality, having fled Anatolia after the Turkish military victory, although their movement was later formalized by international agreement, thus moving them technically into the first ('passively' resettled) category. In referring to this resettlement, the original term *muhacir* was used in the Ottoman Empire and early Turkish Republic, while Alexandros Pallis used (English language) expressions like *exchange of population* and *racial migrations*.

During the 1920s and 1930s in Turkey, however, resettlement acquired a very different meaning based on a new objective, that of creating and molding identities. This is illustrated with an interpretation of Settlement Act No. 2510 as pivotal between the old understanding of resettlement as the international transfer of populations between states and the new understanding of resettlement as the fashioning of social life within states. The interpretation of Settlement Act No. 2510 as bridging two understandings of resettlement is discussed through the two backgrounds of the law: legal arrangements to settle Muslim migrants from former Ottoman territories and legal measures for the internal resettlement of Kurds who had rebelled against, or were somehow associated with rebellions against the state. Turkish nationalists welcomed the law as an instrument for the production of 'the people'. This reflected the new aims of resettlement: not the nationalization of territories by population-transfer and exchange, but the nationalization of people by creating and molding identity.

Basically, in the 1930s resettlement was reinvented in Turkey as an instrument for the state to manufacture identities through the reorganization of rural space, a form of nationalist design policy. One current of thought (exemplified by Nusret Kemal Köymen) believed that 'the people' was to be understood as a culturally and socially undifferentiated social body, threatened by the fractionizing forces of urbanization and industrialization which created rural and urban sub-cultures. According to this view, only undifferentiated spatial entities (at once both rural and urban, agrarian and industrial) could foster 'the people' as a uniform cultural category. This analysis implies a radical critique of the conventional conceptualization of modernization, which equates modernization with the coincidence of urbanization and industrialization (the spatial-economic form modernization took in western Europe and the United States, and which now has since come to part define the concept of the West).

CHAPTER SIX

CLAIMING THE LAND

Empirical Observation on the Ground

All that is solid melts into air. Karl Marx and Friedrich Engels, Manifesto of the Communist Party, 1848

Introduction

During the bitter war with the guerrillas of the Kurdistan Workers' Party (PKK) in the 1990s, the Turkish army and paramilitary 'village guards' systematically evacuated and burned villages in southeastern Turkey. It has been argued that clearance of the countryside and resettlement of the rural population, from which the PKK drew membership, logistical support and intelligence, was a constitutive part of Turkish counter-insurgency. The introduction of the issue of return onto the political agenda in 1995 has been discussed, and how two comprehensive plans aiming at the creation of a new settlement structure were developed in the years 1999–2001, but failed to materialize. Having delved also into the well of nationalist thought and grappled with the historical roots from and with which the civil plans and planners drew and grew their assumptions about resettlement, its objectives and rationale, it is now time to return to the present, and the situation we find ourselves in today.

The several return-to-village and rural resettlement projects for the evacuated zones of the Southeast announced by the authorities over the past decade have gone largely unimplemented. According to the analysis presented her, the reasons for this are clear enough: the political situation in Turkey is such that the military have the greater weight of voice in this matter of repopulating the region's countryside, and militarily it is not welcomed. To paraphrase General Osman Pamukoğlu (Chapter 2, heading quotation), the web that fed the PKK might be broken, but the spider that spun it still lurks. Nationalist Turkey will not be persuaded by the PKK clutching at a ceasefire from the jaws of defeat. However,

Turkey and its military do not have complete freedom of action here. They are pressured by the UN and UN charters regarding their obligations to the displaced. They are put under the microscope by a variety of non-governmental organizations, both internationally and from within. Political maneuvers, developments and concessions brokered between the EU and successive Turkish governments have combined to add weight to the growing pressure on the army to withdraw politically from the stage. And finally, villagers, families, people, just take matters into their own hands and go back home.

In the absence of official return schemes, displaced villagers have been re-migrating by their own means since 1999. Official obstacles to this 'spontaneous' return have been documented at great length and in considerable detail by several international human rights organizations. including Human Rights Watch (HRW), the London-based Kurdish Human Rights Project (KHRP), and the Turkey-based Human Rights Association, İHD (İnsan Hakları Derneği), Human Rights Foundation, TİHV (Türkiye İnsan Hakları Vakfı), and Mazlum Der (İnsan Hakları ve Mazlumlar icin Davanisma Derneği). Among the obstacles to return are a lack of transparent policies and support, denial of permission from authorities, obstruction by the army, fear of and attacks by village guards, and the danger posed by the presence of landmines. Studies by the Turkish Economic and Social Studies Foundation, TESEV (Türkive Ekonomik ve Sosval Etüdler Vakfi) not only focus on the issue of return, but also on the need for the authorities to enhance their efforts to address the current conditions of the displaced, mainly since return in any real, full sense is likely to be a lengthy process and remains a distant prospect (Kurban et. al. 2006). Also, the issue of compensation is addressed in relation to the 2004 Compensation Act (Aker et al. 2005, Kurban et al. 2006).¹

¹ The Compensation Act—Law No. 5233 on the Compensation of Losses Resulting from Terrorist Acts and the Measures Taken Against Terrorism (*Terör ve Terörle Mücade-leden Doğan Zararların Karşılanması Arşılanması Hakkında Kanun*)—was passed by parliament on July 17, 2004 and became law on July 27, followed by an implementing regulation issued by the Council of Ministers on October 4 and finally amended a year later, on 15 September 2005. The act aims to identify persons who qualify for material damages 'arising from acts of terror or from measures taken to fight against terror' (after 1987), and provides for compensation to anyone who has sustained losses due to terrorism or anti-terror activities, including (but not limited to) displaced persons, members of the armed forces, the police and the village guards. It provides for reparation for three kinds of losses: damage to moveable or immoveable property, damage to the life and body of the person, and damage sustained due to the inability to access private property.

Although an emphasis is placed on displacement, compensation and the right to return, most studies are policy oriented and sociological analyses of return have not been conducted. Of course, the displacement of Kurds has been a subject for sociological study, but research has tended to focus on the living conditions of the displaced after their arrival in the cities, as seen, for example, in the work of Bediz Yılmaz and Ayse Betul Celik. Yılmaz argues that the displaced Kurds within Turkey are subject to a multidimensional exclusion process. Focusing on a particular neighborhood in inner-city İstanbul (Tarlabaşı), she outlines five forms of exclusion: economic (limited access to formal the labor market); social (limited access to public services, such as health care and education); political (lack of formal political representation); spatial (concentration in particular—poor—neighborhoods), and discursive (in the dominant discourse, the Kurds are depicted as Other) (Yılmaz 2006). In another article, Yılmaz argues that the multilavered mechanism of exclusion hampers upward socio-economic mobility (Yılmaz 2007).

Ayşe Betül Çelik also links the forced displacement of Kurds to social exclusion, but mainly focusing on the issues of gender and cultural identity, and their representation in civil society organizations, mainly hometown associations.² Gelik examines how hometown associations

² Hometown (hemsehri) organisations are associations and foundations regrouping

In the affected provinces, damage assessment seven-person commissions composed have been established, six members of which are state-employees. The commissions evaluate requests and assess damage and compensation. But according to Human Rights Watch the Turkish government is failing to provide fair compensation. The human rights organization argues that the provincial damage assessment commissions appear increasingly to apply arbitrary and unjust criteria in calculating compensation, sometimes in defiance of the law's own implementing regulations. "These calculations appear consistently to favor the government and to be biased against the victims of government abuse" and the law "is being implemented in a manner that directly undermines the stated purpose of the law and the government's express intent. It also undermines their ability to return to their pre-war homes" (HRW 2006: 3).

The Compensation Act suffers from several limitations, not only in respect to its implementation, but also in respect to its content. Article 1, which aims to compensate losses 'arising from acts of terror or from measures taken to fight against terror' opens the way to an operative interpretation on the part of the commissions that in practice excludes those persons who were obliged to flee due pressure or effects of the conflict displaced, but not directly evacuated by security forces (or the PKK). The commissions are too linked to the executive rather than the judiciary, and thus subject, apparently and to a higher degree, to state (government and military) pressure. Also, the temporal scope of the act is problematic. Displacement began after the start of the armed struggle of the PKK in 1984, but the coverage of the act dates only from 1987, when the State of Emergency was announced (Celik, Kurban & Yükşeker 2006).

express migrant Kurdish women's problems and identities at the local level and deal with the Kurdish issue at the national level. She argues that increasing contact between Kurds who had come to İstanbul earlier, during the 1970s and 80s, and the newcomers, evacuees and those forced to migrate during the 1990s and after, has had a double effect: a rediscovery of gender identity among the earlier migrants and an increasing consciousness and involvement in the Kurdish issue on the part of hometown associations. She also concludes that forced migration helped existing hometown associations to recognize their Kurdish origin. On the gender issue, Celik argues that there are important differences. Newly established hometown associations have tried to publicize the issue of forced migration alongside other topics of concern, such as that of gender, but the expression of gender issues had (has) a low priority in already existing associations (established during the seventies and eighties), mainly due to their reproduction of practices such as sex segregation (Celik 2005).

This chapter addresses not the issue of the living conditions in urban areas following forced migration, but the issue of return to the evacuated areas. It is intended to both contribute to an understanding of the meaning of return, and also give evidence regarding the general development of new settlement structures and patterns emerging in the areas evacuated during the 1990s. Although this chapter is mainly concerned with qualitative data, return statistics are also briefly discussed. Qualitative data from four village studies carried out in the province of Diyarbakır disclose a reality behind the bare numbers, and reveal that return takes very different forms. In many cases, it transpires that people do not exchange their urban accommodation for a rural one; instead, the evidence suggests that dual or extended settlement patterns emerge. Furthermore, evidence suggests that not all segments of the population return in equal proportions and that young men and young families in particular are underrepresented among the returnees.

people from the same place, e.g. village, town or district, even province (across Turkey and cutting across educational and economic divides; not specific just to Kurds or the Southeast) (Hersant and Toumarkine 2005).

Statistics

As described earlier (2.4), the number of settlements evacuated in the war between the PKK and the Turkish state is reckoned at somewhere around 3,000, while the number of people evacuated is put at anywhere between the government figure of about 350,000 (as of 2006, it had been lower), the 2006 Hacettepe University (and semi-official) calculation of 950,000 to 1,200,000, the earlier TESEV estimate of about one and a half million, and that of other NGOs suggesting a number as high as three to four million. Both official and non-official figures indicate that some 93 per cent of the displaced people wish to return to their villages: clearly it makes a vast difference if this percentage is related to 400,000 people, or to four million.

The quantitative aspects of return are no less controversial than those pertaining to evacuation, and they are also a little more complex. First, unlike the numbers of the displaced, which are essentially static now, those related to returnees are dynamic, constantly changing as people return. Second, it has been argued by human rights groups in the past that the government figures were inflated (HRW 2005: 17-21), while, ironically, government figures may also contain underestimates (insofar as they are based on official applications to return, for example, those people returning unofficially will not be counted). There are also factors that complicate any simple return/non-return statistical analysis (complex settlement patterns), some of which tend to be particularities, unique, that is, to specific situations and essentially unquantifiable (i.e. statistically insignificant). These, more qualitative factors, are among the phenomena considered in the case studies. Staying with statistics, it is the issue of inflation of the official return figures that is of most importance here.

The motivation for any government over-reporting or over-estimation of the numbers of returnees is clear: it would raise the number of returnees as a proportion of the displaced (especially if the number of displaced, the other half of the equation, is under-reported). Turkey's continuing progress towards full membership of the E.U. is conditional, among other things, on an improved performance in this aspect of human rights.³ It is thus interesting to note that the Turkish government

³ Point 25 of the 1996 parliamentary (draft) report on Turkey's accession to the

had given a figure of 124,218 returnees between January 2003 and October 2004 alone (CEC 2004: 51), only 13,418 less than the current figure for the total of all returnees to date. Conclusions derived from this may be various, but a general suspicion as to the reliability of Turkish government statistics must surely be one. In this context, it is instructive to review briefly some of the history of government reporting of return numbers.

A close reading of government statistics around the turn of the millennium on return suggests that villagers had been heading home in great numbers. Figures reported by the Regional Development Administration of the Southeast Anatolia Project, GAP (Güneydoğu Anadolu Projesi) indicated that in 1999 alone, 34,509 people (3,593 households) had returned with the support of governors to 97 villages and 82 hamlets, a total of 179 settlements (GAP 2000: 1). However, the emergency region (OHAL) governor, Gökhan Aydıner, had stated on August 7, 2001 that 18,600 people had returned (only a little over half of the number given by GAP two years earlier!). Nevertheless, the Interior Ministry reported three months later, in November 2001, that 30,224 villagers had returned just that year, since 2000. Government sources gave the US different figures again, informing the State Department that 26,481 people had returned by the end of 1999, and 35,513 between June 2000 and December 2001, which made 61,994 returnees. Confidence in this confusion of figures was not helped by a total lack of any accompanying lists of settlements that would have permitted crosschecking—this notwithstanding the precision of the numbers! Civil society organizations claimed that government statistics were not only exaggerated, but also that returnees tended to be village guards (i.e. suggesting that the village return program was not open to everyone). Not only did official figures lack clarity, moreover, data collection by civil society organizations was actively obstructed. For example, in 2002 the Interior Ministry banned a study by the Divarbakir municipality intended to collect data on the numbers and place of origin of the displaced within the municipality (HRW 2002: 25).

224

E.U. places the issue of return among its twelve conclusions under the section 'Human rights and the protection of minorities'. This conclusion (no. 25) welcomes the law on the internally displaced, on the proviso that it be 'applied efficiently', and then urges the Turkish authorities 'to disarm the village guards and to disband the village guard system', because they are 'hampering' return (Eurlings 2006: 9).

Focusing on Diyarbakır province, the location of the four village studies (below), statistics collected by the migrant organization Göç-Der indicate that by 2004 more than 45,000 people had returned to 159 settlements (see Table 1). Notwithstanding the claims referred to above, the great majority of these returnees were apparently civilians (and not members of the village guard militias—village guards would get state assistance, but the numbers of villages receiving assistance from the authorities was negligible). It is difficult to determine the proportion of returnees to the number of displaced persons, as we can only guess the exact number of evacuees. Nevertheless, it is possible to make some reasonable judgments regarding proportions of settlements that were evacuated and have since been re-inhabited (re-inhabited, that is, at least in some significant way).

0		3		
District	Re-inhabited villages	Returning households	Returning population	Villages receiving support from authorities
Centre	;	5	5	;
Bismil	19	133	5,695	0
Çermik	2	40	175	0
Çınar	10	156	1,242	0
Dicle	14	710	8,220	2 (a)
Eğil	3	18	96	0
Ergani	10	377	2,613	1 (b)
Hani	6	127	664	0
Hazro	10	121	665	0
Lice	32	2,375	10,310	0
Kocaköy	3	137	872	1 (c)
Kulp	32	2,664	13,511	1 (d)
Silvan	18	224	1,341	0
Total	159	7,082	45,404	5

Table 6.1 Figures related to village return in the province of Diyarbakir as of January 1, 2004 (Source: Göç-Der Diyarbakır office inventory)

a) Villagers returning to Değirmen (Zixir) and Aşağı Haçek received support (details undisclosed).

b) Villagers returning to Ergani-Karşıbağlar (Zilan) received material for the construction of shelters.

c) Villagers returning to Kocaköy-Şaklat (Şeqlet) received material for the construction of shelters.

d) In Kulp-İslamköy, village guards were settled in a reconstructed hamlet and a newly constructed settlement near the old village. In Hamzalı (Şeyh Hamza), 200 of the 258 households that were evacuated returned with support as village guards; in Yaylak (Eskar), 50 of the 300 households returned with support as village guards; and in Zeyrek, 220 of the 280 households returned with support as village guards.

The human rights organization IHD published a list of settlements that had been evacuated amounting to 432 in Divarbakır in 1996. I was unable to obtain reliable statistics for the period following this, but since most evacuations occurred in the period between 1991 and 1995, the total number of evacuated settlements in Divarbakır is not likely to be more than 500 to 600, which, given a re-inhabited figure of 159 villages, would imply the proportion of villages to which people have returned to be somewhere around 25-30%. The Göc-Der statistics further indicate that proportions of the population and households returning to these villages are 35% and 33% respectively of the preevacuation figures. In other words, something approaching a third of all villages were resettled, and within these villages both population and household return was at a similar rate of about a third. Overall, it can reasonably be concluded from these statistics that return in Divarbakir province is significant, albeit far from high, and almost without any support from the authorities.

Methods of data collection

The statistics reveal the magnitude of return; however, qualitative methods of research are needed to gain insights in the way return takes place. The main methods of gualitative research that were used to collect data in this study were case studies and field trips. The case studies provided details about return in a particular, clearly demarcated area (a settlement) by use of multiple sources of data (observation, open-ended interviews, secondary sources), while traveling allowed me to collect data in a larger territory. Today, traveling is mainly associated with leisure and tourism, but in earlier times (at the turn of the 20th century) it was an important method for gathering data (among others, in the area under research in this study) and its findings appeared in scientific journals (Maunsell 1894; Yorke 1896; Sykes 1907; Molyneux-Seel 1914; Frödin 1944). Practitioners were in many cases diplomats and military officers, such as the former British military attaché in Constantinople Francis Richard Maunsell, the British honorary embassy attaché and military officer Mark Sykes, or Captain Louis Molyneux-Seel. The work of those men, linked to (British) colonial policy and imperialism, could be described as political geography (Maunsell 1894; Sykes 1907) and anthropology (Seel 1914). I revived traveling as a method suited to the conditions of this study to obtain a bird's-eye overview on village

return (although it was difficult to make estimates of the magnitude of return, it was quite apparent as I passed through on my journeys that village return had occurred throughout the Southeast).

For a more detailed study of developments, four settlements in Diyarbakır province were selected. In alphabetical order: Beruk, İslamköy, Matrani, and Mira.⁴ They are introduced here briefly.

On the highway from Batman to Diyarbakır we pass Beruk. The land suffers from a shortage of water, which clearly affects the wheat and lentils that are grown on it. The most important source of income is wheat production and animal husbandry, predominantly sheep. Beruk found itself on a PKK trail and was evacuated and destroyed in 1991. In 2002 the authorities granted permission to three families to settle in the village. These families had never lived in Beruk, but acquired part of the land and found shelter in ruined buildings abandoned in 1991. At the time of my first visit to the village, one year after the families had taken residence, it was hard to find material signs of inhabitation: the power pylons did not carry electricity cables to the village, the water tower was severely damaged, and the houses were still in ruins.

İslamköy is located in the Kulp district in the north of Diyarbakır province. Families used to earn a living with arable farming on small plots measured in tenths of a *dönüm*,⁵ animal husbandry, and silk production. At the beginning of the 1990s the PKK practically administered the village, until the Turkish army evacuated and destroyed the site in 1994. Today, there is not one İslamköy, but two. One was constructed by the authorities in 2000/2001, on the bare slopes of a mountain not far from the original location of the village. This new İslamköy is inhabited by paramilitary village guards. The other, old İslamköy, is the original village to which the displaced civilian population returns too, in spite of hardship and the opposition of both village guards and authorities.

Matrani is located near the Tigris River in Diyarbakır province. The land is divided into plots of medium size, a couple of hundred *dönüms* per household, and is cultivated with wheat. The wheat is of good quality but water resources are scarce. Animal husbandry is therefore an important additional source of income, as is *koruculuk*, participation

⁴ Beruk and Mira are not the real names of the villages.

⁵ In Turkey, nowadays one *dönüm* is officially fixed at 1,000 square meters, ten *dönüms* are one hectare. At different places, however, the area considered to be a *dönüm* may still vary according to local tradition.

in the village-guard militia, and, as later became apparent, the drugs trade. The village is inhabited by Kurds from Viranşehir and Turks from Bulgaria. But most of the Bulgarian settlers have migrated to the west of Turkey, notably the city of Bursa, south of İstanbul. This migration began in the 1970s. The war was an additional reason for the Turkish Bulgarians to join the migration caravan in the 1990s and not a single family returned.

Mira is located between the provincial capitals Diyarbakır and Batman. In the distance, mountains rise up impressively, but rolling hills characterize the geography in the immediate surroundings of Mira. Wheat waves in the wind as far as the eye can see. Small streams and brooks cut through the fields. The land—about 25,000 *dönüms*—was the sole possession of a Kurdish sheikh, but is now divided among his grandsons and great-grandsons. The landowners kept well away from the village as the war intensified and by 1995 had developed an extended settlement pattern. In 2000 and 2001 they returned, but not to the old village. Most of the landowners avoided settlement in the village and settled on their own land, as a result of which Mira developed from a small, but compact settlement into a cluster of hamlets and settlement cores.⁶ The authorities intended to concentrate the population of the small settlements in a new compact settlement (which they called a village-town) but the idea was abandoned.

Each of the cases is an example in itself, telling a story of return. The cases were not selected randomly, but in accordance to similarities and differences (they are at the same time most similar and most different cases). For example, İslamköy and Beruk have in common that they have been evacuated and destroyed in the course of the war between Turkish armed forces and guerrilla fighters of the PKK in the 1990s. The difference between the two villages is that İslamköy is the scene of an official resettlement project, while Beruk was selected as a resettlement site, but implementation failed to materialize as a result of opposition by the displaced villagers. Mira and Matrani have in common that they have not been evacuated and destroyed. Yet most of the inhabitants of Mira left the village as a consequence of

⁶ The Village Act defines hamlets as settlements with a population of less than 150 inhabitants, but more than 50 inhabitants, or as settlements that are composed of at least five houses and have a minimum population of 30 inhabitants. If an inhabited area does not conform to this standard it is not considered to be a "settlement" but a "settlement core" (*iskan cekirdeği*), see chapter 4.

violence and pressure to become village guards in the second half of the 1990s. Many of them returned after 1999. Matrani experienced little out-migration, but those who left the village did not return. Mira and Beruk are distinguished from Matrani and İslamköy in another characteristic. Mira and Beruk have no paramilitary village guards, but they are present in Matrani and İslamköy. Repetitive 'mirroring' between negatives and positives as I traveled brought me to the selection of these four villages (see also table 6.2).

		5	8	
	Mira	Beruk	Matrani	İslamköy
Evacuated and destroyed	_	+	_	+
Return (state sponsored)	_	_	_	+
Return (by own means)	+	+	—	+
Village guards	_	_	+	+
Mountainous	+	—	_	+
Plain	—	+	+	—

Table 6.2 Characteristics of selected villages

The cases were selected sequentially. İslamköy was the first on my list. I chose İslamköy because it was evacuated and destroyed in the course of the war, selected as a village return project by the governor of Diyarbakır and a rural development project by the Southeast Anatolia Project GAP (Güneydoğu Anadolu Projesi) in 2001. Beruk was chosen because it had been evacuated and destroyed, and then selected as a re-settlement site, but when this was rejected by its inhabitants, turned into a location to which people returned anyway (without receiving support). I then selected Mira and Matrani, villages that experienced migration but have not been evacuated and destroyed, to contrast with Beruk and İslamköy as evacuated villages.

Mental Universe

During the course of my research into the villages of Beruk, İslamköy, Matrani, and Mira, I learned that all four had apparently once been settlements inhabited by Christians—mainly Armenians but also Syrians evacuated either during the anti-Armenian riots of 1895, or in the deportation and killings of 1915, which eventuated in the elimination of the Armenian presence in today's southeastern Turkey. At the time of my first encounters with these settlements, I was not aware that they had been previously inhabited by Christians, but the villagers so frequently referred to *tehcir* (deportation), *katliam* (mass killing) or *jenosit* (genocide) which had resulted in the deportation and annihilation of the Christian population that I was not able to ignore it.⁷

In my interviews and conversations with local people purportedly about the recent evacuation of the villages in the 1990s by the Turkish armed forces, not only memories were revived, but memories of memories, recollections resonant with old histories of deportation and mass killings. The previous evacuation of their settlements—the evacuation of Christians from the settlements that had occurred in 1895 or 1915)—was part of the mental universe of the Kurdish villagers, who themselves became displaced in the 1990s. Thus I decided to include the issue of the anti-Armenian violence of 1895 and 1915 in Diyarbakir in my village studies, the points of departure being the oral accounts of the villagers I interviewed, which were later cross-checked and verified, or not, with data from secondary sources and archives.⁸

It is striking that most research on the violent events of the late 19th and early 20th centuries is part of the ultimately unproductive genocide/no-genocide monologues (they tend not to be genuinely com-

⁷ One would normally expect the word kirm (or soykirm) for 'genocide' to be used by Anatolian villagers speaking in Turkish-Turks or Kurds-but it was the word jenosit that I heard. The use of the (imported) term jenosit, evidences a level of politicization among the population, attesting to the success of the PKK in developing a counter power, an alternative political framework of reference to that of the state. Also indicative of this is the use by local people, in some parts at least, of the (imported) term kontra gerilla, rather than the hegemonic (and imported) terörist. Another name for the events of 1915 that I heard used in villages, and in contrast to the (presumably recently) imported jenosit, was an old Ottoman term fermana fila, ferman referring to a decree issued by the Sultan and *fila* to Christians. The word *tehcir* is the standard formal term used in Turkey (modern Turkish, derived form Arabic), literally translated as 'deportation' or 'forced migration', and in practice used almost exclusively to refer to (the evacuation aspect of) the events of 1915. (The tehcir was formerly decided as Ottoman policy and passed as law in April/May 1915, triggered by the situation in the East which was fast spiraling out of control as anti-Ottoman Armenian forces informally allied to the advancing Russian army took control of Van, and threatened to do so also in Diyarbakir, Erzurum and Bayburt). Issues around the evacuation, the Turkish recognition of mass killings, the relationship of the evacuation to the mass killings and the international definition as 'genocide' remain, of course, a matter of some controversy (see below).

⁸ The revival of the anti-Armenian violence in the Kurdish experiences of the 1990s is a wide theme: the two sets of events are discussed in several publications and articles as if they are part of a single social universe of sorrow and suffering (e.g. see Aslan 2006).

municative dialogues) and mainly concerned with producing general theories and propositions (Deringil 1998: 69).9 With a few exceptions (e.g. see Wiessner 1997), 'micro-studies' have hardly been written. Yet micro-level monographic studies are essential if we are to understand the processes that eventuated in the widespread killing and the destruction of Anatolia's Armenian population. To fully comprehend what might be termed the 'local breaking points', we need to study the (changing) social relations at the local (i.e. village) level (Derengil 1998: 69). Because the study of these village histories was made in the context of my research into village return after the evacuation and destruction of villages in the 1990s, the attempt here to write a microhistory of these villages remains limited in scope. Nevertheless, I was able to collect data that support a reasonably robust argument, strongly indicating that shifting power-relations between local elite groups are to be considered of crucial importance in any understanding of the fate that befell the Christian populations in Divarbakir province. First, some general features of the historical composition of the population in Divarbakır province are discussed, followed by an elaboration on the village histories (in the context of Christians, around the turn of the twentieth century), before going on to look at the events of 1895 and 1915 from the wider (local) perspective of Divarbakır province.

Composition of the population in Diyarbakır province: some general backgrounds

An examination of the records of Diyarbakır's population reveals strong fluctuations. Both the total number of inhabitants and the (relative)

⁹ Recently, for example, the work undertaken by Vahakn Dadrian explicating the genocide argument (e.g. Dadrian 1993; 1999), was questioned by Guenter Lewy (Lewy 2005a), coincidently in the same year as the publication also of Dadrian's opus on the subject (Dadrian 2005a). The synopsis of Lewy's argument, presented in The Middle East Quarterly (Lewy 2005b), received a stinging reply from Dadrian on the Armenian Genocide Forum website—e.g. 'One is prompted to wonder as to the origin and nature of the outside help he may have received' (Darian 2005b). The 'debate' is continued in the Quarterly's correspondence with a response from Lewy (Lewy 2006). Perhaps the most striking aspect of this verbal conflict is the number of times in which one of the participants gainsays the other by declaring him plain wrong on a matter of fact—which is not to assume that both are equally guilty parties (indeed one might be 'right' and the other 'wrong'), but rather to indicate a level of futility in the exchange.

proportions of Muslims and Christians in these records show considerable change, partly reflecting actual changes and partly differences in population record keeping. It is outside the current aims to discuss these records in detail: for present purposes, only the first Ottoman surveys of 1518 and 1540 will be discussed, along with population records for the city, district and province of Diyarbakir at the end of the 19th century.

In 1507, Shah İsmail I succeeded in taking Diyarbakır for the Persian Shi'ite Safavid Empire from the Akkoyunlu (Aq Qoyunlu, White Sheep Turkomen) dynasty, which had ruled over eastern Anatolia for a century. Distrusting the Sunni Kurds, the Shah appointed governors belonging to the Shi'ite Kızılbaş tribes. Safavid rule lasted no more than eight years, however, and on September 10, 1515, the city of Diyarbakır (Diyar Bakır, Diyar-i Bekir, or Amid, as it was then) was conquered by local Sunni forces allied to (Sunni) Ottoman rulers. The ground for the conquest of Diyarbakır was said to have been prepared by İdris-i Bitlisi, a Kurdish ruler and former secretary to a ruler of the ousted Akkoyunlu dynasty (Bruinessen 1988: 14; İlhan 1981: 415). With the fall of the citadel of Mardin at the turn of 1516–17, the Ottoman conquest of the province of Diyarbakır was complete.

Diyarbakır had long been part of a greater Armenia, too. Most of the peasants appear to have been Armenians, although the Christians did not form the majority of the province's population. The majority of the heterogeneous population of Diyarbakır was Muslim, and the largest Muslim population group was the Kurdish-speaking one (Bruinessen 1988).

In 1518 and 1540, the new Ottoman rulers held cadastral surveys in Diyarbakır—which in the North included the mountainous areas of Hini (Hani), Tercil, and Kulp; in the South reached to the mountains north of Mardin and the city of Tilek Ören (today's Yollarbaşi); in the West, Siverek and Aşun; and in the East, Beşiri. According to the Ottoman cadastral survey of 1518, there were 470 villages and 144 derelict lands in the district (*sancak*) of Diyarbakır. Apart from Diyarbakır itself, the district counted three towns Hini, Tilek Ören and Satı Kendi. According to the survey, about 20 per cent of the population of Diyarbakır in 1518, was Christian. Christians most likely comprised small majorities in the towns of Hini (769 inhabitants), Tilek Ören (608 inhabitants) and Satı Kendi (625 inhabitants). Among seventeen villages, which were home to over fifty households, five were (permanently) settled by

CLAIMING THE LAND

Christians, three by Christians and Muslims together, three others by non-tribal Muslims and six by Kurdish tribes (the Basiyan, Bereazi, Bociyan, Reşi, and Zeylan tribes had a number of villages and hamlets in their names) (İlhan 1981: 423).

	1518	1540	Increase (%)
Muslim	8,444	8,761	+4
Christian	5,985	11,612	+94
Jewish	157	160	+2
Total	14,568	20,533	+41

Table 6.3 Composition of the populations of the city of Diyarbakirin 1518 and 1540 (Source: İlhan 1994)

The recorded Christian population of the city of Divarbakir increased markedly in the roughly twenty-year period between the two Ottoman surveys (see Table 6.3). This sharp rise was not caused by migration from the countryside to the city: in the entire province also, the Christian population shot up, by between 64 and 420 percent. The Muslim population also increased, but at a much slower rate. In Hini (Hani), for example, the total population was 769 inhabitants in 1518, increasing to 3,512 by 1540, an increase of over 350 percent. Both Muslim and Christian populations increased, but the rate of increase of the Christian population was higher. The Muslim population had increased by 1,166, from 374 inhabitants to 1,540, an increase of a little less than 300 per cent, while the Christian population increased by 1,657, from 395 people to 2,052, an increase of over 400 percent. The general population increased at high rates in the smaller settlements, as well as in the larger ones, like Hini (İlhan 1994: 62). According to İlhan, the main explanation for this sudden growth of the population was migration from outside the province, the migration most likely being to the Ottoman Empire from areas in the East that had fallen under Safavid control.

Records of Diyarbakir's *city* population give the impression of strong fluctuations in the number of inhabitants. In general, one may conclude that Ottoman sources give lower population numbers than foreign ones. Comparisons of records of different origin easily cause misrepresentation, but numbers taken from identical sources (the Diyarbakir *Salname*, the state record for the area) show strong fluctuations also. For example, the Diyarbakir city population seems to trebled during

the decade of the 1880s, while in the previous decade it seen a small but significant decline (see Table 6.4). Generally, other than the type of population influx mentioned following the shifting relative fortunes of the two empires, Safavid and Ottoman, such fluctuations seemed to have resulted primarily from famine (1757) and epidemics (1762, 1799/1800, 1815/1816, 1848).

Table 6.4 Population of the city of Diyarbakır(Source: Diyarbakır Salnameleri 1999)

1870	1873	1882	1891
21,322	12,000*	10,655*	66,177

* Female inhabitants not included

At the end of the 19th century the population of the city of Diyarbakır was still heterogeneous and included Sunni Muslims, Gregorian Armenians, Catholic Armenians, Syrian Christians, Jacobites, Chaldaeans, Protestants, Orthodox Rum, and Catholic Rum, Yezidis, Jews, and Gypsies (Kıptî) (Yılmazcelik 1995: 115). According to Tuncer the total population of Diyarbakır city in 1890 was about 27,000 inhabitants. His figures show that while Sunni Muslims were the largest single group by religious denomination (10,000), Christians grouped together made up a majority (17,000), with Armenians the largest group among the Christian inhabitants (9,900) followed by Syrian-Christians (2,500), Greek-Orthodox (1,800) Chaldaeans (1,600) and protestants (1,000) (Tuncer 2002: 191). These figures, however, are contradicted by others which indicate that from a total of 44,000 people at the end of the 19th century, the Christian population of Divarbakır city was about 20,000, with 14,000 of them Armenians, indicating the Christians comprised a minority, but one of only a little less than half (45%) of the population. Yet other figures, assert that the Christian population was no larger than 10,000 people, and make up a proportion of only about 30 percent of the total city population (Bulut 2001; Yılmazçelik 1995: 115).

State records of Diyarbakır's provincial population also show a large Muslim/Christian difference. According to the *Salname* figures for 1901/02, the total Muslim population in the province of Diyarbakır at the end of the 19th century was 314,720 and the total non-Muslim (Christian mainly) population 84,065—approximately 80 per cent

234

Muslim to 20 per cent non-Muslim. The same source gives the total population in the district of Diyarbakır at that time at 161,237, comprising 121,587 Muslims and 39,640 non-Muslims—approximately 75 percent to 25 percent. The number of Armenians is determined at 46,237 in the province and 26,784 in the district, approximately 12 and 16 percent respectively (see Table 6.5).

According to statistics provided by the Armenian Patriarchate, however, the Armenian population in 1878 amounted to 150,000 in the province of Diyarbakır (about 40 percent of the total population) and 53,590 in the district (or about 33 percent). These patriarchate figures show significantly greater proportions of Armenians in the Diyarbakır populations than do those of the state *Salname*. Furthermore, they also reverse the province/district proportion differences: while the state figures show a higher of number of Armenians as a proportion of the total population in the district of Diyarbakır than in the province (16% as opposed to 12%, a third higher), the patriarchate figures give a higher proportion for the province than the district (by almost a quarter, 40% to 33%).¹⁰

The differences between the figures recorded in the state *Salname* records and the Armenian patriarchate records may be explained by their production, as neither were based on actual counting but created from an aggregation of administrative records—and the two sets of figures were based on different types of administrative records. The Ottoman figures were derived mainly from tax, occupational and property records in relation to the heads of households and male family members. The patriarchate records, however, were based on baptism and death certificates kept by ecclesiastical officials. Even disregarding any claims of politicization in regard to these population statistics, a distortion of actual numbers could be expected since Ottoman records were weak in areas where Ottoman institutions were weak (or absent), and

¹⁰ Records concerning the number of settlements and non-Muslim settlements also show great variation. The Diyarbakır province *cizye* tax records for 1691 only mention 62 villages (Erpolat 2004: 198–199), indicating that just 62 villages in the province had non-Muslim inhabitants (*cizye* being an Ottoman head tax levied on non-Muslims). According to statistics provided by the Armenian journal *Argos*, however, the Armenian population inhabited approximately 180 settlements in provincial Diyarbakır at the end of the 18th century, with more than 2,000 people spread over 24 villages in the direct proximity of the city itself. N.b. These 24 rural settlements inhabited by Armenians were found mainly to the north and southeast of Diyarbakır, i.e. the areas around Alipunar and Qitirbil (Tütenk 1956/1957/1958).

Total		66117 38335 19427 26838 10520 161237	34646 12843 27928 22840 10657 108914	44155 51159 33320 128634 398785
sics	0+	ω ω		$ \begin{array}{c} 339 \\ 41 \\ 41 \end{array} $
Gypsies	ю	വി വ		$\begin{array}{cccccccccccccccccccccccccccccccccccc$
τŗ	0+	542 $ 542$	$\begin{array}{c} 23\\204\\-\\82\\309\end{array}$	852
Yezidi	ю	$\begin{array}{c} 434 \\ 1500 \\ - \\ - \\ 1934 \end{array}$	$\begin{array}{c} 266 \\ 25 \\ 279 \\ - \\ 735 \end{array}$	2669
can	0+	425 - 60 - 485	$egin{array}{cccccccccccccccccccccccccccccccccccc$	619
Chaldean	۴о	$\begin{array}{c} 493 \\ 59 \\ - \\ - \\ 552 \end{array}$	191 	742 (
	0+	$\begin{array}{c}142\\81\\-\\223\end{array}$	$\begin{array}{c} - \\ 68 \\ - \\ - \\ 161 \\ 229 \end{array}$	
Jewish	۴О	$\begin{array}{c}175\\51\\-\\-\\226\end{array}$	$\begin{smallmatrix} -2\\58\\-\\179\\237\end{smallmatrix}$	$^{-}_{-}$ 163 163 626
tant	0+	532 136 31 136 69 904	$277 \\ 16 \\ 322 \\ 120 \\ - \\ 735$	27 117 402 546 2185
Protestant	۴٥	573 152 52 148 78 1003	$283 \\ 19 \\ 144 \\ - \\ 752$	32 111 448 582 2337 2
blic i-	0+	172 	597 597	2 692
filayel) Catholic Syrian-	o fo	204 		
nce (V n- ian	0+	1965 3 325 244 244 382 48 2964 3	ct (Sanc 1514 1 475 2163 164 1308 5624 1	ict (Sanc 8588
Diyarbakır Province (Vilayel) tatholic Syrian- Catho Rum Christian Syria Christ	۴о	$\begin{array}{cccc} 2131 & \\ 260 & \\ 294 & \\ 462 & \\ 51 & \\ 3198 & \\ \end{array}$	Mardin District (Sancak) 1892 1514 588 555 475 - 2131 22163 - 199 164 - 1280 1308 - 6052 5624 588	Maden District (Sancak) 28 9255 8588 792
arbakı olic m	0+	28 2 28 2	ardin 2 1 6	Maden 28 9
Diyarba Catholic Rum	ю	39 39	M	39 2
я	0+	99 177		$372 \\ - \\ 549$
Rum	۴о	121 - 86 - 208		$446 \\ - \\ 446 \\ 654$
olic nian	0+	549 549 54 54 14 - 725	1389 524 113 524 113 58 - 2074	$165 \\ - \\ 140 \\ 305 \\ 3104$
Catholic Armenian	۴о	$584 \\ 25 \\ 27 \\ - \\ 769 \\ 769$	$^{1455}_{599}\\^{129}_{84}\\^{-}_{2267}$	$132 \\ - \\ 165 \\ 297 \\ 3333$
ian	0+	5456 791 3173 2171 159 11750	27	1844 6360 1620 9824 21601
Armenian	ю	5407 791 3738 2419 185 185	$egin{array}{cccccccccccccccccccccccccccccccccccc$	2267 7019 1784 1170 24636 2
	0+	23093 10862 5374 10046 4483 53858 1	10415 3933 1106 10309 3589 39252	18174 17155 13426 48755 141865 22
Muslim	ю	21945 2 23307 10 6197 11074 10 5206 5	15645 1 6505 5 11275 1 3893 3 49080 3	20633 1: 20397 1: 15016 1: 56046 44
District		Diyarbakır Siverek Silvan Lice Direk Subtotal	Mardin Cizre Midyat Avine Nusaybin Subtotal	Maden Palu Çermik Subtotal Total

patriarchate records did not have much information on non-Armenian (Muslim) populations.

An attempt to produce reliable population statistics was undertaken in the 1890s by the French geographer Vital Cuinet. His records have the proportion of Christians as higher than those of the state, but lower than those of the patriarchate. According to Cuinet's figures, the absolute number of Armenians in the province of Diyarbakir at that time was about 80,000 (compared to the patriarchate's record of 150,000 and the state's 46,000). Cuinet's records indicate the proportion of Armenians in the district to have been about 25 percent, and in the province about 17 percent. The proportion of non-Muslims is determined at 30 percent in the district (from a total population of about 140,000) and almost 30 per cent in the province (from a total population of about 470,000) (Bulut 2001).

The different records show considerable variation, yet even the lowest statistics show a significant Christian and Armenian population in Diyarbakır at the end of the 19th century. It is the state's 12 percent for the Armenian proportion of the Diyarbakır province population that represents the lowest of the provincial proportionate figures listed here, with the patriarchate's 40 percent for Armenians being the highest. This would appear to be a considerable range, and yet it pales into insignificance when set against the current figures. Diyarbakır province today counts but a few Christians, not even one percent of the total population.

The village cases (1)—Microstudies, history and Armenians (Christians)

As explained, four villages were used as case studies for research into issues surrounding the population 'return' to rural southeast Turkey, from which the current focus of interest emerged. Reviewing the situation in these villages and the events related to the Christian populations there around the turn of the twentieth century, we shall look briefly now at each village in turn. We start with the villages of Beruk and Mira, about which very limited information was garnered, and then go on to İslamköy and Matrani, settlements about which I was able to learn a little more.

The people who used to live in Beruk before 1991, when the village was evacuated, refer to it as a former Armenian settlement—but this is all they know, as their ancestors had settled in the village somewhere

around 1935, two decades after the annihilation of the Armenian presence in southeast Anatolia. Since the information about this Christian settlement reached me at the end of my fieldwork period, I had no time left to research this matter.

Mira had been a small Armenian village composed of fifteen households comprising a total population of 135 people. The village is not far from Gharzan, an area that had had a relatively high proportion of Armenian settlements and populations before 1915.¹¹ According to some oral accounts, a sheikh from a neighboring village had bought the land from its Armenian owners for the price of twelve oxen. It is said that the Armenian owners had anticipated the terror that overtook the region, sold their immovable goods, and fled to Syria. According to other oral accounts, the sheikh took advantage of the Armenian slaughter that was going on and simply seized the land.

İslamköy is a composite village, composed of four quarters (mahalle) named Kuyû, Vank, Xuş, and Tur and several dependent hamlets (mezra). The current inhabitants of İslamköy are descendants of Kurds who migrated from Bingöl (in particular from the Solhan and Genç districts) and Muş. Before the evacuation of İslamköy in 1994, the village school and the muhtar's (village headman's) office were located in Kuyû, which was considered the centre of the village.

The settlements comprising İslamköy were inhabited by Armenians until the deportations and killing of 1915, according to the contemporary inhabitants of the village. At the time, Vank must have been the (symbolic) center of the settlements, or at least provided a center function, since the village religious institution was located there. According to the contemporary inhabitants of İslamköy this was a church—however, the word *vank* is Armenian for *monastery*, so it would appear that there was a monastery rather than church in Vank, and this would be how the settlement obtained its name.

Initially, I identified Vank as the settlement referred to as Kehirvank, which had been composed of 50 families amounting to a population of 472 people (Kévorkian & Paboudjian 1992: 495). However, according to an internal state publication (Turkish Ministry of Internal Affairs 1959), Kehirvank is a hamlet of the village then named Nerçik (since

¹¹ Gharzan had a population of 18,636 people, of which 8,282 were said to be Armenian, 7,599 Kurdish, and 1,600 Syrian Chaldaean (Armenians 45%, Christians >50%) (Kévorkian & Paboudjian 1992: 502).

renamed Karabulak), which is east of Kulp, while İslamköy is located north of Kulp. Records of the census carried out by the Constantinople Patriarchate in 1912/13, I was informed by the Patriarchate's employees in June/July 2004, do not mention Vank (or the other three quarters of İslamköy for that matter). Neither, furthermore, do Kevorkian and Paboudjian (1992) give any reference to this settlement. Of course the present-day villagers may simply be wrong, that their village had not, in fact, once been inhabited by Armenians-which seems hardly credible, given that the remains of a church (or monastery) and Christian cemetery most definitely are in evidence there. This leaves open various possibilities. Vank may have been inhabited by but cleansed of its Armenians before 1915—e.g. in the anti-Armenian pogroms of 1895-and therefore not mentioned in the records of 1912/13. This would appear unlikely however, as one would expect a reference to Vank to have be made in Kevorkian and Paboudijan were that the case. It is also possible that Vank was inhabited by Armenians, but the Patriarchate does not have that information today (either because it did not have full knowledge at the time about all the places where its religious community members resided, or because the records do not have this information today, for whatever reason, or the employees simply failed to locate it. Yet another possibility is that the Armenians living in these settlements or quarters were registered or counted as inhabitants of Tivakis (T'iakhs or Tias), a village neighboring İslamköv which is today known under the (new) name of Narlica, and which is cited as previously inhabited by Armenians (Kevorkian & Paboudjian 1992: 495). This avenue of investigation seemed to be inconclusive. Since it was a sidetrack of my main research subject I left the matter there, with the issue of Islamköy as an Armenian settlement a century ago somewhat unresolved.

Matrani is located in the Qıtırbil region southeast of Diyarbakır, an area that had a high proportion of Christian inhabitants and settlements prior to 1895 (see below), and the contemporary inhabitants of Matrani refer to their village as a former Armenian settlement. Indeed, the word *matran*, the villagers are convinced, is Armenian for *castle*—but it is not. Oral tradition has it that there once resided in Matrani an Armenian aristocrat who possessed a small castle on the other side of the Tigris, just near the *Gazi Köskü*—itself a luxurious abode that takes its name from Mustafa Kemal, who took up residence there when he stayed in Diyarbakır as commander of the 16th Army Corps (*16ncu Kolordu Komutanlığı*) for a period of eleven months in 1917, and again for two days in 1937. The fabled castle, it is argued by the villagers, has fallen victim to the ravages of time, and would require archaeological expertise to enable its reconstruction from what remains.

I could find no evidence that Matrani was, in fact, a former Armenian settlement. The village is not mentioned in the archives of the Armenian Patriarchate in İstanbul. Nor does the village name occur in the extensive village lists printed in Kévorkian and Paboudjian's well-documented book on Armenians in the Ottoman Empire (Kévorkian & Paboudjian 1992). Neither does the name Matrani derive from Armenian-it is Aramaic. Syrian Christians (and Chaldeans) use the word *matran* to refer to the *metropolitan*, an episcopal station equivalent to that of bishop, and also to his residence. More specifically, the title matran is reserved for a monk who rises to the station equivalent to bishop—in distinction to one who reaches that station from the position of a married priest, referred to as uskof (Anschütz 1984: 38). Linguistic evidence thus suggests that Matrani was inhabited by Syrian Christians (or Chaldaeans), but because of a conflation in meaning between Christian and Armenian, is simply referred to as Armenian by contemporary inhabitants. In other words, what contemporary inhabitants understand as Armenian for *castle* is in fact Aramaic for metropolitan (and his seat).

The village Matrani is one of the oldest in Diyarbakır. It is mentioned in the Ottoman cadastral survey of 1518. According to this source, the village comprised nine farms (*giftlik*) and had a population of 72 people (İlhan 1981: 431). Because the Ottoman survey was executed for the purposes of tax collection, it gives information on the village's agricultural production. Therefore we know that in Matrani the average cereal production amounted to 306 kilograms per farm per year and almost three tons for the village as a whole. The farms raised some livestock and produced fodder, too. The village is also mentioned in surveys of 1747, 1817, and 1846, although the (Latin) spelling varies (*Metranl*, *Metrani* and *Matran* are all used) (Yılmazçelik 1995: 144–67). On maps, the village is also shown at two different locations, but they are close and it would not be unusual for the villagers to have constructed new houses near to their old ones which had fallen into disrepair, and the settlement thus to have 'moved' slightly.

I attempted to learn about the religious affiliation of the former inhabitants of Matrani through interviews and archival research. In 2005, I interviewed Syrian Christians who originated from a village on the bank of the Tigris River, close to Matrani. These people mentioned the names of villages in the region east and northeast of Diyarbakır city (the vicinity of Matrani) which had been inhabited by Christians in the near past, but they did not mention Matrani or know it to be Christian, suggesting that Matrani had probably not been inhabited by Christians in the near past. Furthermore, had the village been the seat of a matran, it would most likely be mentioned in the records of the religious institutions (Vakif Defter), but it is not. Nor is the village is mentioned in the Cizye Defter (Erpolat 2004: 198-99), a record of the non-Muslim tax levied from 1691. Again, this indicates that it is unlikely that the village was inhabited by non-Muslims during the eighteenth and nineteenth centuries. The Ottoman cadastral record from 1564 (Defter-i Mufassal-1 Liva-1 Divarbekir) mentions the village and the names of male villagers who paid taxes, but these names do not lead one to infer a non-Muslim inhabitation. The names are common names used by Muslims (including Ali, Mehmed, Hasan, Mustafa, Mikail, İsmail, Cebrail, Hamza, Ramazan, Murad and Niyaz). There is a possibility that the village was inhabited by both Muslims and Christians, but most likely it was inhabited just by Muslims. In short, oral sources (contemporary inhabitants of Matrani) indicate that the village was inhabited by Christians by 1895, but this could not be confirmed on the basis of a quick scan of secondary sources and archives.

The evidence of Christians in the four villages seems somewhat inconclusive. The matter was brought to my attention because of the striking way in which contemporary residents-or, at least, those who were resident before the evacuations in the first half of the 1990sattested to the histories of their villages as having been Armenian before the separation/killing/genocide (as they referred to the events of 1915). When I attempted to investigate these claims, however, they were not necessarily confirmed. In the case of Beruk, the claims are second-hand, as the current villagers' family histories in the village do not extend back before the 1930s, and in the case of Mira, oral detail on evacuation (by proxy) could not be crosschecked. İslamköy, allegedly a settlement inhabited by Armenians, did not occur in the records of the Armenian Patriarchate or the extensive village lists of Kévorkian and Paboudjian, notwithstanding the fact that the name of one of its quarters, Vank, is also the Armenian word for monastery, and there is clear archeological evidence of an earlier Christian community there. The name Mantani, meanwhile suggests a Syrian Christian (or Chaldaean) episcopal seat equivalent to that of bishop, but it is not known to have been such by local Syrian Christians, and again reference to the settlement is lacking in the relevant records I managed to locate (Vaky Defter and Cizye Defter), and where it is recorded (Defter-i Mufassal-i Liva-i Diyarbekir) there is nothing to suggest Christian inhabitation. It should, of course, be re-emphasized that my investigations were by no means full and thorough.

It is intriguing that recent modern experience of forced evacuation should bring up collective memories of a previous one, and yet the local evidence for this did not emerge very clearly. Of course the mental universe of the inhabitants of a settlement need not necessarily match perfectly with an objective historical reality, and, indeed, it maybe more instructive of the social milieu when it does not. Obviously also, the ad hoc nature of my investigations contributed to the lack of validation of villagers' claims, and one conclusion that might be drawn here is that the compilation of local, village-level 'microhistories' clearly requires an organized research program. It is, of course, the case that research into village history also tends to be more problematic than that into cities, the centers of social and political life, military power bases and administrative hubs. That is no less so in this instance, and, in fact, more light *is* shed on the subject of the ousting of the Christians from the Diyarbakır area by looking at the city and province.

The 1895 violence

In 1895, Diyarbakir (city, district and province) was the scene of extensive anti-Armenian rioting and killings.¹² Brigands (*ceteler*) did not differentiate greatly between Armenians and other Christians. In the city of Diyarbakır, houses and shops of Christians were torched and burnt to the ground, and villages in the immediate surroundings were 'cleansed' and people killed. According to some sources, 3,000 Armenians (Christians) died, and 2,000 houses and 2,500 shops and workplaces subject to arson attacks in the city of Diyarbakır in 1895.¹³ Other sources suggest 300 Armenians (Christians) were killed (Duguid 1973; Beysanoğlu 2001a: 729). Muslim deaths were put at 70 (Beysanoğlu 2001a: 729).¹⁴

¹² These pogroms did not take place only in the city of Diyarbakır and its surroundings, but spread to other areas, such as Lice, Silvan, Palu, Ergani, and Çermik (Beysanoğlu 2001a).

¹³ Archive Agos, information received per e-mail on September 22, 2004.

¹⁴ Revealingly perhaps, even in a recent published work (2001) on the history of Diyarbakir, Beysanoğlu still refers to 300 Armenian *deaths (ölü)*, but 70 Muslim *martyrs* (*sehit*).

Mustafa Akif Tütenk, director between 1884 and 1910 of the Divarbakır branch of Hadim-ı Terakki Mektebi (School of Servants of Progress) and prominent member of the Divarbakir section of the Turkish nationalist Committee of Union and Progress, CUP (İttihat ve Terakki Cemiyeti), left behind four books (defter) with handwritten notes on the history of Divarbakır. These notes include remarks on the anti-Armenian violence of 1895. According to Tütenk, the villages in Alipunar (north of Divarbakır) and Qıtırbıl (southeast of Divarbakır, where Matrani is located)-both areas with high proportions of Christian-inhabited settlements-were 'cleansed' of their Armenian (Christian) populations within a week or so of the commencement of the pogroms on November 4, 1895. In order to restore order, the Sultan detailed to Divarbakir the Erzurum-based general, Zeki Pasa, under whose authority the Hamidiye regiments fell (see below). The local notable Arif Pirinccizade was identified as one of the instigators of the anti-Christian pogrom and exiled to Mosul, but he was soon called to İstanbul and returned to Divarbakır within a year (Tütenk 1956/1957/1958; Beysanoğlu 2001a).

Oral history locally passed down through the generations asserts that at the start of the massacres, the chief of the Milan tribal confederation, Milli İbrahim Pasa, who commanded several Hamidive regiments in Diyarbakır province, ordered one of his cavalry units to Diyarbakır. They were not to participate in the violence and plundering, but to give protection to the Christians and take action against the instigators of the pogroms. A regiment raised from the Xedrik tribe (one of the seven tribes that constitutes the core of the Milan confederation), and under the command of one of the sons of Milli Ibrahim, was moved from its strategic location at the Malabadî bridge100 kilometers east of Divarbakır and to the city itself. The Pasa ordered the regiment to camp on the bank of the Tigris River, which runs east of the city, but gave no precise location. The contemporary Kurdish villagers of Matrani, village guards, claim that they are the descendants of that Xedrik Hamidiye regiment. They argue that the regiment quartered in Matrani in 1895, which was found empty, plundered by brigands from Divarbakır.

Local elites and shifting state alliances

At the time of the anti-Armenian (Christian) violence, two important local elite groups in the province of Diyarbakir were clearly distinguishable, both composed of ethnic Kurds, but one Ottoman in character and the other nationalist, or proto-nationalist. What may be regarded as the local Ottoman elite group was primarily tribal, nomadic and rural, loyal to the sultan and with the Hamidiye (cavalry) regiments as an important focal point of power. İbrahim Paşa was their principal leader. The (proto-)nationalist elite group was essentially urban in character, composed of Kurdish notables and prominent families, with substantial rural possessions and major trading interests. This elite was close to the nationalist Young Turk movement and the Committee of Union and Progress. A main leader was Arif Pirinççizade.

In short, my main argument, or better, proposition, runs as follows. The Ottoman Hamidive elite group in Divarbakır province was in composition multi-religious and multi-ethnic, and therefore not intrinsically hostile to Armenians and Christians. Moreover, İbrahim Pasa, the main figure in the Hamidiye of Diyarbakır was concerned to turn Viranşehir into a city of regional importance. His inclination to city building in Viransehir might explain his hospitable attitude towards Armenians (and other Christians), who dominated particular urban professions, and were invited to settle in Viransehir. The nationalist elite group was exclusive, and their Turkish nationalism was not so much based on an ethnic-Turkish identity (most of the proponents in Divarbakır were ethnic Kurds), but on Muslim identity. This group developed a hostile attitude to Armenians. Up until the first years of the twentieth century, the Hamidive elite was supported by the Ottoman state, but with the rise to power of the CUP, eventuating in their control of the state after 1908, the Hamidiye elite group in Divarbakır became marginalized and it was the local nationalist elite group which became the more powerful. It was, I suggest, importantly in this context that the tragic events of 1915 were played out in Divarbakır.

Hamidiye

The Hamidiye were a Kurdish tribal militia established in 1891 under the Ottoman Sultan Abdulhamid II (from whom the militias took their name), and abolished in 1909.¹⁵ Hamidiye regiments were intended as

¹⁵ Twenty-nine tribal cavalry regiments (*aşiret*) were created from out of the Hamidiye in 1910 and integrated into the regular army. These regiments were then reclassified in the army reorganization of 1913 as reserve cavalry (*ihtiyat süvari*) regiments of the regular Ottoman army and grouped into four divisions in 1914 before being mobilized into the Reserve Cavalry Corps in August 1914, and, apparently, failing—'The tacti-

a parallel system of control, independent of the army and regular civil bureaucracy, and under direct order of the sultan and his brother-inlaw Zeki Paşa, the commander of the Ottoman military units in the region. At the end of the 19th century there were 55 such irregular cavalry regiments, commanded by their own tribal chiefs. The smallest regiment comprised about 500 men, the largest 1,150. Only (Sunni-Muslim) Kurdish, Turkmen, and Arab tribes were allowed to form regiments ments raised by İbrahim Paşa, chieftain of the Milan confederation, had a division from the Yezidi (Êzidî/Êzidîtî) Torînan tribe, headed by a Yezidi commander called Bîsarî Koloz.

The Kurdish militias who settled in Matrani in 1895 belonged to one of the core-tribes of the Milan confederation, the Xedrik (Xedrikan). They claim direct descent from Milli İbrahim, who became an important commander of Hamidiye regiments and eventually reached the rank of *paşa* (general). Milli İbrahim Paşa raised six regiments from the Milan confederation of tribes, of which he was the chief, and later, having managed to gain control over other tribes in the region, was eventually able to number some twenty regiments as under his control (Arslan 1992: 49; Idikurt 1995: 71). At the beginning of his career as regimental leader, Milli İbrahim established authority over Viranşehir, Siverek, Direk and Diyarbakır; by the height of his power at the turn of the 20th century, the Paşa held sway over a very wide area, known now as the provinces of Mardin, Urfa, and Diyarbakır (Idikurt 1995: 49).

Box 6.1 İbrahim Paşa and Diyarbakır

The relationship between the city-elite of Diyarbakır and the family of İbrahim Paşa was quite a tempestuous one. Milli İbrahim Paşa's greatgrandfather, Eyub Bey, ruled in the Jazirah from Lake Bingöl to Sincar at the beginning of the 19th century. His principality bordered that of Mohamed Bey in the East, and a principality ruled by a Bedouin Sheikh in the South. The chiefs in the region and the notables in the cities were in a state of constant war with each other and paid little heed to the Ottoman rulers, who, eventually, took action. Eyub Bey was taken prisoner and carried off to Diyarbakır, where he was hanged (Mohamed Bey was seized

cal performance of this corps was abysmal, and its levels of discipline and combat effectiveness low'—the end result being that all bar seven of the original twenty-nine cavalry regiments were dissolved (Erickson 2006).

and killed, too, and the Bedouin Sheikh also died after he was imprisoned). Ibrahim's grandfather Timawi marched against the Ottoman troops stationed in Mardin and actually captured the city, but the Milan were not able to hold the city for long. Timawi Bey was killed in a quarrel soon after he captured Mardin. By the time his son Mahmud Bey (İbrahim's father) took over headship, the confederation was in decay and despair. Hostile tribes drove the remnants of the confederation into refuge at Karacadağ, a mountain between Diyarbakır and Urfa. Nevertheless, Mahmud Bey succeeded in regrouping his tribe at Viransehir and within a few years he had attained prosperity and wealth. He built a castle at Viransehir as an expression of his growing power, but it was destroyed and burned by troops from Diyarbakır. İbrahim's father was incarcerated in Diyarbakır and only released years later on the order of Sultan Abdulaziz. Shattered by his long abide in prison, Mahmud Bey died soon after his release. It was İbrahim who took over the headship of the Milan. He occasionally plundered the merchants' caravans from Divarbakır, the city that had hanged his greatgrandfather and wrecked his father, until the government caused him to be seized and sent to exile in Sivas, together with six other tribal leaders. The seven leaders represented the seven tribes that form the core of the Milan confederation, the Xedrik (Xedrikan), Torînan, Hacikan, Kuran, Kumnexsan, Cemikan, and Sîkan. The leaders escaped from Sivas after some six months of exile, and managed to reach Viransehir after a hazardous journey with soldiers in hot pursuit (Sykes 1915: 302, 319, 321).

Having been enrolled into the Hamidiye (he was given the rank of *paşa*, equivalent to a brigadier-general, following a visit to Sultan Abdulhamid in İstanbul in 1902), İbrahim pursued the efforts of his father to develop Viranşehir into a important regional centre (in addition to and competition with Diyarbakır). İbrahim Paşa established a bazaar in Viranşehir and encouraged Christians (Armenians and Chaldaeans) to settle in the town, as artisans and craftsmen. Viranşehir grew rapidly, and İbrahim Paşa revealed himself as a city-builder (Idilkurt 1995: 70–71). The growing importance of Viranşehir brought caravan traffic into his dominions and as a result commodities and money. At the time of the Armenian massacres in 1895, which probably took tens of thousands of lives, İbrahim Paşa protected Christians of all denominations. It is estimated that during these massacres he saved the lives of some 10,000 Armenians (Idikurt 1995: 324).

'İbrahim Paşa is, without a doubt, the most interesting person in the *Jazirah*. When he started life ten years of age, his father was a prisoner in *Diarbekir*, and he himself a penniless refugee in Egypt. He now stands out a brigadier-general in the Turkish army, the master of fourteen thousand lancers and horseman, the leader of twenty-two distinct tribes, and Chief of the Milli Kurds. [...] İbrahim is a man with many enemies, his position requires him to be at constant war with his neighbours, the Arab and the Kurdish tribes without his confederation long to see him killed, but I have never heard anyone accuse him of a disgraceful or dishonourable act. Indeed, although he has personally no bias in favour of the Armenians, he did not hesitate to threaten to destroy Siverek if they were massacred there, and so saved hundreds of lives; and when matters were at their worst at Diarbekir and Urfa, he actually succoured some thousands at his headquarters at *Veranshehr*. For two months he fed this people for nothing, and when troubles subsided, he gave such as chose to remain lands on which to live and work in peace. I am sure no one can grudge him the wealth which his action has brought him, and his statement that the terms imposed on settlers in his country are not unreasonable is proved by the fact that Armenian immigrants are increasing at Veranshehr every vear' (Svkes 1907: 385-386).

Evidence suggests, therefore, that the Hamidiye in Diyarbakır province, and in particular İbrahim Paşa, developed a protective attitude towards the Armenian and Christian population, who were actually propelled to settle in Viranşehir. İbrahim Paşa would, in fact, later be accused by the Turkish nationalists of siding with Armenian revolutionaries.¹⁶

Notables

The Hamidiye in Diyarbakır, led by Milli İbrahim, were locked into a local power battle with the local notables, the Pirinççizade's, led by Arif Pirinççizade. At the peak of his power İbrahim Paşa threatened the authority of Arif Pirinççizade in three ways: i) he controlled the trade routes into and out of Diyarbakır, ii) he was able to establish a certain leverage over the land and villages in the area surrounding the city, and iii) he attempted to developed Viranşehir into an urban center. His rising power was a matter of great concern to the notables

¹⁶ Erickson (op. cit.) offers the suggestion that 'many' of the 10,000 reserve cavalrymen from the Hamidiye/*aşiret*, demobilized in late 1914, unemployed and dispersed throughout the East and Southeast, returned to their villages and 'may have been attracted to the work of deporting the Armenians in the spring of 1915' (one assumes that *deport* in this case does also mean *massacre*).

of Diyarbakır, whose wealth was gained through trade and also their substantial rural possessions, former fiefs (*timar/zeamat*), of which they had gained legal ownership during the reform period (*Tanzimat*) of the Ottoman Empire (1839–1876). Arif Pirinççizade, a man of considerable influence and wealth, and who had become a large landowner (Arslan 1992: 52), possessed about 30 villages near Diyarbakır (Kiran 2003: 188).¹⁷ Pirinççizade was maternal uncle to Ziya Gökalp, landlord to five villages in the southeast of the city, an inheritance from his grandfather who had been granted the *timar* sin return for services rendered to the army. At least two of the five *timar* villages owned by the Gökalp family were inhabited by Christians, of which Şükürlü (today located in the Çınar district of Diyarbakır) was one.

From the younger generation of the family, Ziya Gökalp and Fevzi, the son of Arif Pirinççizade, came to play significant roles in both local and state politics. Ziya Gökalp became a leading figure in the local branch and the central committee of the Committee of Union and Progress (and eventually, of course, recognized as the most influential of Turkish nationalist thinkers and writers). Arif's son, Fevzi Pirinççizade, would later rise to the post of Minister of Public Works, which he held between 1921 and 1925 in three different governments, under prime-ministers Fevzi Çakmak (1921–1922) and Ali Fethi Okyar, (1923–1925). Before that, however, and more importantly here, he stands accused of having been crucial in the operation of the Diyarbakır branch of the Special Organization (*Teşkilat-ı Mahsusa*), a special force charged with having taken the lead in the mass murder of the Armenians, liquidating the convoys of Armenian deportees at designated sites (Dadrian 1993).¹⁸

¹⁷ Arif Pirinççizade worked at the provincial printing office in Diyarbakır, and became editor of the Diyarbakır Gazette, from which he resigned in 1877. He then concentrated on agriculture and trade, gained wealth, and purchased land and a number of farms. In the years that followed he rose to such posts as Member of the Provincial Council (*Meelis-i İdar-i Vilayet*), Chairman of the Diyarbakir Chamber of Public Works and Trade (*Nafia ve Ticaret Riyasetlerinde*) and the provincial Court of Appeal (*İstinaf Mahkemesi*) before becoming Mayor of Diyarbakir and Member of Parliament in 1908 (Kara Amid 1909).

¹⁸ According to Erickson the Special Organization was a multi-purpose, special volunteer force led by professional officers, an equivalent to a modern special operations force. It sought to foment insurrection in enemy territory, fight guerrillas and insurgents in friendly territory, conduct espionage and counterespionage, and perform other tasks unsuited to conventional military forces. While many histories suggest the Special Organization received orders from the Committee of Union and Progress or the Ministry of the Interior, the archival record suggests that the Ministry of Defense

In addition to i) the demobilization of the Hamidiye, and ii) Ziya Gökalp's connections to and role in the inner sanctum of the CUP, and the direct bearing this must have had on local politics, further indication of the power gains the Notables were making in the region is supplied by the election and appointment of Arif Pirinççizade to the post of mayor of Diyarbakır.¹⁹ Recalling, furthermore, that Arif Pirinççizade had already been identified as one of the instigators of the 1895 violence and exiled from Diyarbakır (see above), and taking into account also the charges leveled against his son Fevzi, it is not difficult to see which of the two local elite groups, the Hamidiye or the notables, was the more likely to have been responsible for the 1915 deportation and massacres of Armenians (Christians) in Diyarbakır.

Politically, there was clearly a world of difference between the two elite groups and their respective leaders. These differences are to be understood against the background of a political transformation of empires into nation-states. In the 18th century context of all-embracing empire, political theorists had taught that a disciplined, productive population was the true wealth of a sovereign. The goal was to maximize the population, by marriage or conquest, without much regard to peoples' (cultural) characteristics. However, by the turn of the 20th century the idea of nationalism had spread to Turkey, a political idea holding that the borders of political units (states) and cultural units (nations) should coincide, and teaching that the power of a state depends on the degree to which its subjects respond to the ideal of the particular cultural identity (Koehl 1953: 231). Since the borders of states rarely correspond with those between 'cultural units', the conviction that these borders should coincide gave rise to the idea of bringing logic to the map by means of resettlement, deportation and cleansing. The clash

commanded the Special Organization during World War I.' However, a high-ranking member of the governing Committee of Union and Progress, Bahattin Sakir, is known to have commanded the Special Organization force. Using records of unit assignments and locations on the Caucasian front, Erickson claims that it appears that Special Organization units were not redeployed from that front to deport and massacre Armenians. His claim supports the view emphasized here that a series of microstudies is needed to reconstruct history and rescue it from blunt generalizations and the dug-in trenches of nationalist historiography.

¹⁹ According to the municipality legislation passed in October 5, 1877 (*Dersaadet ve Vilayet Belediye Kanunu*, 27 Ramazan 1294) local elections were held every four years for municipal councils (*Belediye Meclisi*). The number of council members was 6–10, depending on the size of the municipality population, from which the government selected and appointed one as mayor.

between the imperial and nationalist ideologies can be seen as embodied in the differences between İbrahim Paşa and Ziya Gökalp, the dispute between these prominent figures from Diyarbakır expressive also of a confrontation between two different world-views.

İbrahim Paşa, we may say, was a typical representative of the imperial mode of politics. He ruled over a confederation of tribes whose members were of mixed religions and ethnicities. His political authority was 'trans-ethnic' and 'trans-religious', both accepting of (as Milan) and recognized by those who considered themselves (ethnic) Kurds, Zaza, and Arabs and (religious) Sunni, Alevi and Yezidi. This form of political authority and rule is guite different from the ideal type of the nation-state with its homogenized population, which came to challenge the imperial system of rule. Thus it was that Mark Sykes remarked, 'In him [İbrahim Paşa] we see in the flesh a type of man [...] for whom even Turkey will soon have no room' (Sykes 1915: 326). In Ziya Gökalp, on the other hand, we see a type of person whose life is imbued with nationalist ideas. He was convinced that just as inconceivable as it was for more than one person to win the love of one individual, so also was it impossible for there to be a common home and fatherland for diverse peoples, and thus that the take-over of the state by one nation (the Turkish nation) was a vital process. Furthermore, despite arguing the need for a secular state, a contemporary civilization (*cagdas uygarlık*), he attributed to Islam a constitutive position in the making of a Turkish culture (Türk kültürü) (Gökalp 1959: 81).

The conflict between İbrahim Paşa and the notables of Diyarbakır smoldered on over a period of years, occasionally igniting. In 1905, a group of prominent figures from Diyarbakır headed by Arif Pirinççizade occupied the telegraph office in the city, a main line for communication with territories in the east (among others, the Mosul province). The occupiers sent a telegraph to the Sultan (signed, among others, by Ziya Gökalp) accusing İbrahim Paşa of criminal activities (robbery and theft) and asking the Sultan to take measures.²⁰ Ziya Gökalp was one of the organizers of the occupation of the governor's office and telegraph office in 1907, again intended to compel the Sultan to take action against İbrahim Paşa, who this time had allegedly surrounded

²⁰ In his first book, *Şaki İbrahim (Robber İbrahim)*, a lengthy poem published in 1908, Ziya Gökalp ridicules İbrahim Paşa, portraying him as a bandit and a robber.

Diyarbakır with a force of 16,000 armed men.²¹ In this telegraph to the Sultan, the complaints included a claim that İbrahim Paşa had been helping Armenian revolutionaries (Hanioğlu 2001). In 1908, Ottoman army troops were ordered to advance against İbrahim Paşa. By then, Arif Pirinççizade had taken the office of mayor, in the same year that he became member of parliament, the Meclis-i Mebusan (Fevzi Prinççizade was elected in the place of his deceased father the following year) (Kansu 1997: 282–283). Arif Pirinççizade raised an army of 2,000 volunteers to support the Ottoman troops in their campaign against İbrahim Paşa. Ziya Gökalp was among those who volunteered, but was forced to give up this idea due his condition, under pressure from family and friends (Beysanoğlu 1956 154–171; Göksel 1956: 128).

Summarizing

Evidence from this research seems to indicate that a local urban (nationalist) elite group played a prominent role in the instigation of Armenian violence, while a local rural-nomadic elite group played a protective role towards Armenian populations. Over time, the urban-elite group gained power, partly through its close ties to the CUP. In 1908, when the CUP gained control of the state, the rural elite group was crushed as a result of an army campaign in which state-forces and volunteers from the circles of the urban elite group collaborated. After that, the Armenians (Christians) in Diyarbakır were unprotected, vulnerable to what was to transpire in 1915.

However, the main intention—and value, I hope—of this research note is not to prove one historical proposition or another (and far less to enter into the genocide debate, as such), but rather to show that microstudies can make a significant contribution to our understanding of the painful events that occurred in Anatolia between 1850 and 1920. This particular contribution to micro-historiography is necessarily limited in scope, executed as it was in the slipstream of another research project. As already acknowledged, the writing of micro-studies does need full and comprehensive treatment. I fully agree with Deringil's plea that

²¹ The political situation in Diyarbakır was critical. The organizers of the occupation of the telegraph office had raised a militia force of 400 men to prevent the authorities from recapturing it. The governor of Diyarbakır had taken refuge in a foreign consulate, contributing to the crisis (Kansu 1997).

we need to rescue historiography from the heavy pall of nationalism (Deringil 1998: 69–70). These current notes are offered by way of an initial response to his invitation for a commitment to a common project of knowledge collation through the production and compilation of a weighty body of micro-level monographic studies. Only by working at a local level can we build up an accurate picture and truly develop our understanding of the complexity of events such as occurred in the heterogeneous society and decaying empire that was central and eastern Ottoman Anatolia in the second half of the nineteenth century and first decades of the twentieth. Otherwise we seek merely to repeat a depiction of events with just a single brushstroke, and fail to create an authentic account of social relations at the time, especially in respect of the horror that befell the Christian population.

The village cases (2)—Evacuation and return

The differences in the make up of the villages of Beruk, İslamköy, Matrani, and Mira when comparing them in the two decades between 1895 and 1915 must have been tremendous—but possibly no less so than the huge changes that were wrought by the upheaval that has taken place over the two decades, between 1985 and 2005, in the lifetimes of the current (and previous) inhabitants. If a traveler had visited the four villages under study in 1985 and then again in 2005, he or she would have encountered very different places. In 1985, these villages were of a compact kind—or in the case of İslamköy, composed of dispersed but compact quarters. Twenty years later, three of the villages (Matrani is the exception) were reduced to the size of a settlement core, or split into several settlement cores and hamlets. The various processes that had led to this fragmentation (or lack of it) are discussed below.

Evacuation and return: the case of Beruk

Prior to its evacuation Beruk was a compact settlement comprising 35 houses with a population of about 220 people. Three hamlets nearby were dependent on the village for administrative issues and public services, such as a primary school. These hamlets named Karasu, Yumakli, and Adakli counted 18, 15, and 10 houses respectively, making a total population of about 250 people. The families living in Beruk and Karasu were the grandchildren of two brothers, whose origins

were in Lice, a district north of Diyarbakır. These brothers had left Lice somewhere around 1935 because of a blood feud (*kan davası*) and settled as farm workers in Beruk and Karasu, two villages belonging at that time to a large, local landowner (an *ağa*) who possessed several settlements in the surroundings of Diyarbakır. The children of these two brothers had bought the villages and the land, some 5,000 *dönüms*, in 1967. Intermarriage created ties of kinship between the families in Beruk and Karasu as well as between those of Yumaklı and Adaklı. Relations between Beruk village and Karasu and Yumaklı hamlets on the one side, and the population of Adaklı on the other, deteriorated and were eventually broken off after the inhabitants of Adaklı joined the village-guard militia.

The land in Beruk and Karasu was divided among the grandsons of the two brothers, about ten heirs, who own plots of land of between 400 and 600 *dönüms*. The land was not very productive because water was scarce, the four wells providing for drinking water only. Agriculture was rain-fed. The villagers earned a moderate income from wheat, lentils and chickpeas, as well as some animal husbandry, mainly sheep and goats. Extensive arable farming on semi-arid soil gave space for many flowering grasses and herbs and thus opportunities for bee keeping. Some vegetables were grown for home consumption.

Beruk was located near a trail developed and used by PKK guerrillas seeking access to the city of Diyarbakır. Occasionally guerrillas stayed during daytime in hideouts in the vicinity of Beruk. They set ambushes for the Turkish armed forces there, and the war in this area was marked by repeated clashes between the guerrillas and the army. In 1991, unknown assailants killed the teacher of the village school. The army accused the PKK, but the PKK pointed its finger at the army. The villagers too suspected security forces of assassinating the teacher, who had been arrested previously. The authorities did not assign a new teacher to the village, leaving the children without lessons and the classes empty.

In the months that followed, the security forces put pressure on the villagers to become village guards. At first, the inhabitants of both Yumaklı and Adaklı joined the militia program, but the inhabitants of Yumaklı resigned in 1997. The inhabitants of Beruk and Karasu refused from the outset: 'The state is our state and those in the mountains are our brothers—how can we choose between the state and our brothers?' they would ask rhetorically. As a consequence of the refusal to become part of the paramilitary militia, Beruk and Karasu were

evacuated. The village and its hamlet were plundered by village guards from Yolüstü, a village on a crossroad to Diyarbakır. Wheat stocks and animals were stolen, and window frames and doorposts broken out of the houses and removed.

The army campaign in the 1990s was quite violent, marked by summary executions, the burning of houses and possessions, killing of livestock and destruction of crops and orchards. Despite being responsible for the displacement, the government failed to provide either alternative residence or compensation to the displaced populations: Beruk was no exception to this. After the evacuation, the villagers left for Diyarbakır, where they rented flats. They returned to prepare their fields and sow wheat in the spring of 1992. Yet when they tried to harvest their crops, the military and village guards refused permission. The following year, the military and village guards again allowed the villagers to prepare their fields and sow wheat, but again refused to let them harvest. Evicted and unable to use their land, some of the villagers sold it, to meet basic needs perhaps, or to buy a house or open a coffee house.

The land was bought by one lineage, the Mala Ferho, composed of three households, two brothers and their cousin (*amca oğlu*). Although owning other land near Beruk, the Mala Ferho had had actually resided in a village in Karacadağ, southwest of Diyarbakır. Following the decision of their fellow inhabitants in Karacadağ to become village guards in 1991, the Mala Ferho's moved to Diyarbakır and settled there. In the years that followed, the family bought their land in Beruk with money earned in the sheep-trade, buying sheep in Iran and selling them in Turkey.

At the time they bought the land, Beruk and its surroundings were part of a military restricted area. The population of inhabited settlement units had joined the village-guard militia. Civilians were not allowed in the area. In 1999, the Mala Ferho's asked permission to 'return' to the village. The governor allowed them to go to their fields during the day, but not to stay in the village overnight. The two brothers and their cousin would head to their fields at sunrise and leave again in the evening. In the spring of 2002, having signed a form absolving the state from responsibility for their displacement, the Mala Ferho's received permission to settle in Beruk. The villagers also had to register the names of the 'returning' family members and leave a copy of their identity cards at the police headquarters in Diyarbakır, the purpose of this being both to register return activity, and also to determine the exact physical whereabouts of returnees and allow surveillance. The Mala Ferho's did not consider return to their original village in Karacadağ a viable option, since they did not want to live together with the village guards. They refer to these village-guard families as *Türkeşçiler*, followers of Alparslan Türkeş, the late leader of the rightwing Turkish nationalists. The village guards in Karacadağ were not, in fact, Turkish nationalists—by categorizing them thus the Mala Ferho's were indicating that they considered the village guards as *the other*, and would not establish relations with them again. As Becker argues, the importance of categorizing people is not so much a matter of meaning but of doing (Becker 1998: 158). Saying that something is (or is not) something is a way of indicating how to behave towards the persons categorized. The Mala Ferho intended to keep its distance from the *Türkeşçiler*.

The place where the three Mala Ferho households settled was now a ruined village. One family found shelter in the former primary school. The other two families settled in tumbledown houses, expecting economic gains from agriculture to enable the construction of new houses in a reasonably short time. Apart from the housing problem, other difficulties the families had to face included a shortage of water and lack of electricity. Regarding the water problem, security forces had filled three of the four wells with concrete, the remaining well was a little outside the village, and drying out, and the water tower, unused for thirteen years, was rotten. Regarding the electricity problem, the pylons supposed to carry power to the village had been stripped of their cables immediately after the evacuation of the village in 1991. In 2003, however, the families managed to acquire a transformer and 2,000 meters of electricity cable from the electricity company TEDAS. They then hired workers to connect the village to the electricity grid in Diyarbakır, at a cost of seven billion (old) Turkish liras (about 4,500 euros).22

Provincial officials had expected village return to Beruk to continue, and in 2001 a plan was proposed to build a compact settlement comprised of 500 houses in the village. The population from the surrounding hamlets was to be resettled there, but the authorities also intended to settle forced migrants from other areas in the reconstructed settlement.

²² The Turkish lira, TL, was revalued in 2005, or rather, it was replaced by the new Turkish lira, YTL (*Yeni Türk Lirasi*)—seven billion TL equates to seven thousand YTL.

However, the Mala Emê, a lineage comprised of ten households and which had not sold its land, opposed the plan and lodged a complaint at the office of the prosecutor. Because the land the village was to be built on was property of the Mala Emê, the authorities abandoned the plan.

The Mala Emê did not return to the village for several reasons. First, the lineage consists of ten families, and return to the destroyed village would imply the construction of ten houses—but the families had become used to the comforts city life and would not easily be satisfied with merely rebuilding the simple village houses they used to live in, and they could not afford the construction of ten 'urban type' houses. Second, the road to Beruk runs through the village of the village guards—the Mala Emê expressed fears of harassment.

While the Mala Emê have not returned because they cannot meet rising expectations and also they fear the village guards, other families will probably never return because they have sold their land. By selling their land they sold their customary right to residency in the village, and are now considered strangers by the new owners, the Mala Ferho. Besides, inhabitants who sold their land have no source of income, since agriculture and animal husbandry are the only means of subsistence in the village. Contrary to the initial expectations of provincial officials, village return seems unlikely to occur in the foreseeable future. An unintended side effect of eviction has thus been *hamletization*. Three years after permission was granted for return, still only three households have settled in Beruk. What was a village is now a hamlet, without any great hopes of development in the short to medium term.

The case of Beruk shows that under the heading of 'return', new settlement did take place, but not necessarily a resettlement of the previous inhabitants, and that it is not possible to assume to use pre-eviction population figures to estimate the potential for return, at least not in any meaningful way. In addition to a (continuing) fear of local village guard militia, there are two major factors that may mitigate against return even in the more distant future: displaced inhabitants who sold their land will in all likelihood never go back to the village to live, and families who still have land do not necessarily (in fact, tend not to) have the financial means to construct residences that meet their newly raised, 'urban' expectations. Finally, where return is so low, an altered settlement pattern, that of *hamletization*, may develop.

Evacuation and return: the case of İslamköy

İslamköy (old name Vank, renamed Köyislam and then later İslamköy)²³ is located some 25 kilometers north of the district town of Kulp, which is about 130 kilometers northeast of the provincial city Diyarbakır. The district of Kulp is situated in an area of volcanic soils and precipitous mountain slopes. The district is also known for its many caves providing outstanding hideouts, most convenient for rural guerrilla warfare. The village is a patchwork of small settlements. It falls into four main parts, referred to as quarters (*mahalle*) by its inhabitants, and located at a distance of one to three kilometers from each other. There are also seven dependent settlements, referred to either as hamlets (*mezra*) or settlement cores (*iskan çekirdeği*) (see Table 6.6 for an overview of settlements in the composite village İslamköy).

Location	Houses	Inhabitants
Kuyû (Centre)	36	290
Vank	37	274
Xuş	25	185
Tur	20	148
Goma Şavat	9	67
Vaşık	8	60
Hamık	8	59
Lahasor	7	52
Lerik	7	52
Ahda	7	30
Mezradit	6	44
Total	170	1,209

Table 6.6 Population of Islamköy before evacuation in 1994

The four settlements (quarters) that form the centre of İslamköy, Kuyû, Vank, Xuş, and Tur, each had twenty or more houses prior to evacuation. The peripheral settlements (hamlets or settlement cores)—Goma Şavat, Vaşık, Hamık, Lahasor, Lerik, Ahda and Mezradit—ranged in

²³ The practice of renaming, replacing the 'foreign' (Kurdish, Greek, Armenian, etc.) names of places with 'Turkish' names (usually unrelated to the old names, or anything else for that matter) has been a feature of state/government policies, first during the short period of the rule of the Committee of Union and Progress and then since, throughout the history of the Turkish republic (see above, 1.4.3).

size from six to nine houses. In Kuyû, the centre of the composite village, there was a nursery, a primary school, a health clinic, and a mosque. The total number of houses in the village was about 170, giving shelter to some 1,200 people. The pattern of land ownership contributed to the dispersed building of houses in İslamköy, with most families having established houses on their own land, small plots of two to five *dönüms*.

The land in İslamköy does not provide much of an income, which was the reason for much of the out-migration from the village, in particular since the second half of the 1980s. The main factor was not war. but neo-liberal politics. Before 1984 silk was an important source of income in İslamköy and the surrounding area, but from 1984 onwards production in Turkey collapsed as a result of Özal's 'open door' policy, when cheap silk from China started to enter the Turkish market and put pressure on prices.²⁴ Today, the returns from silk production are modest. Families produce between 15 and 150 kilograms silk per year, yielding revenues of some 120-1,200 euros. In spite of the fall of prices, the families still consider silk production an attractive source of income because the production cycle is short (40 days from the beginning of May) and production costs are low (the silk larvae are raised on leafs from local mulberry trees). The silk is produced inside the houses, in a room on the ground floor. Directly after the reconstruction of İslamköy in 2001, only village guards were able to produce silk, as they were the only inhabitants with proper shelters. Over the years, as civilian returnees started to reconstruct houses, they gradually became involved again in silk production. A new bottleneck in production has arisen, however-a shortage of mulberry leaves, as so many trees were burned down during the evacuation of the village.

Some wheat, vegetables, and fruits (from walnuts to grapes and apples) are grown in İslamköy, but most production is for household needs, and only a meager surplus finds its way to the market. Before evacuation and destruction of the village, most families had raised sheep and goats, selling any surplus milk, yogurt, and cheese. Today, only the village guards raise livestock. The civilian returnees raise some sheep and goats near their houses, but are rather hesitant to recommence

²⁴ Up to the 1980s buyers competed for the silk, but today only the Kozabirlik (*Koza Tarım Satış Kooperatifleri Birliği*), a cooperative established by silk producers in Bursa, Bilecik, Adapazarı, Mihalgazi and Alanya, buys the cocoons (a representative of the cooperative visits producers in Kulp and buys their silk cocoons).

animal husbandry. The purchase of animals requires a large investment, which, fearing renewed evacuation, the villagers are unwilling to make. Besides, animal husbandry also implies the herding of animals to summer pastures in the mountains, for which permission is lacking. Marble and chrome is to be found near the village, but these resources are not exploited.

The names of the settlements Vank, Tur, and Xus do not carry any meaning for their inhabitants. The villagers recognize these names as Armenian, a foreign language to the Kurdish inhabitants. Although people claim that the area was also inhabited by *yerli* (native) Kurds, İslamköv is said to be a settlement formerly inhabited by Armenians, with, it is suggested, most Kurds moving into the area after the alleged massacre or flight of Armenians. This suggestion is reflected in the folk etymology of place names. According to an imam from the village, the name Kuvû is derived from the Zazaki word ku, meaning mountain, but others argue it is derived from the Kurmancî word kudere, which means where. This name is said to refer to the evacuation of the village in times long past and the disappearance of its inhabitants. The *where*, it is said, queries the whereabouts of villagers (killed or dispersed) and the village (destroyed). According to oral accounts, the village was evacuated and destroyed a total of eight times, although the villagers can only assign dates to the last two occasions (1915 and 1994). This folk etymology, whether correct or not, certainly illustrates the place of forced migration in the collective memory of villagers-the meaning attached through the received wisdom of history to the name of the place where one lives itself constituting a projection of an inhabitant's mental universe.25

²⁵ Two significant issues of general relevance are alluded to here: the historical relationship of the Kurds to the land, and the meaning of Kurdishness itself. A significant proportion of the area in Turkey claimed as Kurdistan (including the general area of these case studies) was actually Armenian owned before the 1915 conflicts, expulsion and massacres (ethnic cleansing/genocide)—which were, indeed, partly perpetrated by Kurdish forces. Furthermore, the Kurdish cause in modern-day Turkey, like the Turkish response, has itself functioned as an operator in nationalist discourse, tending, at the least, to simplification. Regarding the area under study here, complexity is indicated by the alternative etymologies of the name Kuya, derived from Kurmancî, a Kurdish dialect (the main Kurdish dialect in Anatolia), or Zazaki (or Dimilki), a quite different language, that of the Zaza (Dimliî) people, who resisted assimilation by advancing Kurds. Some 1–2 million Zaza/Dimiliî live today in central eastern Anatolia (including the area of these case studies), and may identify themselves as Kurds, or independently as Zaza/Dimiliî in the Diyarbakir/Urfa region (and independently of that again, as Kirmanc/Kızılbaş/Alevi, in the Tunceli/Bingöl/Erzincan/Sivas region, Alevi, in fact,

By 1990, the PKK had established itself strongly in the district of Kulp. The party controlled large parts of the rural and mountainous areas in the district, and had some presence in the district town itself. Between 1990 and 1992, the PKK was able to control ('liberate') Islamköy, with the nearest army base, at Kulp, some 25 kilometers away. At intervals, a large force of gendarmes would arrive at Islamköy, occasionally burning houses (EHCR 1998), but in December 1993 village guards were established in the village, and the war in ('defense of') Islamköy against the PKK entrusted to them.

About fifty families joined paramilitary the village guard system in İslamköy. According to government statistics, the number of village guards in İslamköy was about 500—which seems improbable for fifty families, especially since only males were eligible to participate (the most obvious explanation for this inflation of numbers would be the illicit claiming of salaries). Numbers notwithstanding, the village guards were no match for the PKK, who continued to control the area. In fact, the village-guard families basically moved out of the village, adopting an extended settlement pattern and staying most of the time in Kulp. There were a few incidents involving the village guards and PKK. Allegedly, the PKK demolished some of the village guard (village) houses, in reprisal against guards who had had kidnapped and tortured some of the (non-guard) villagers.

The destruction of houses by the army and forced migration of villagers started in 1993, but in May 1994 the Turkish armed forces entered, evacuated and destroyed İslamköy completely. One of the villagers watched the burning-down of İslamköy standing on the roof of a house in a nearby village. He recalls:

An airplane flew low over the village. It looked as if it sprayed some kind of smoke over the houses, which burst into flames a moment after. The fire it produced was so hot that stones melted.²⁶

Actually, the case of İslamköy is evidence to the importance of groundlevel detail regarding how and why villages were selected for evacuation. Such decisions were not necessarily purely military and regional,

constituting a cultural and religious identity not necessarily bound to ethnicity at all); the recent history of the Zaza (Dimliî-Kirmanc/Kızılbaş/Alevi) displays a similarly complex relationship to Kurdish nationalism, variously supportive and involved, or distanced, or co-opted and resentful even. N.b. The four settlements researched here are, in fact, all Kurmancî speaking (White 1995; van Bruinessen 1996; White & Jongerden 2003).

²⁶ Anonymous villager from İslamköy, April 15, 2004.

but taken in the political reality of local pressures, such as from village guards, who might have mixed (ulterior) motives for wanting their old village to be evacuated and even (partly) destroyed. Pressure from village guards contributed to the evacuation and destruction of İslamköy. Sitting ducks for the PKK in the village, the guards had already moved out, preferring to base themselves in Kulp, but they knew that as long as Islamköy was inhabited, the army would expect them to maintain a presence there. Evacuation allowed the village guards to settle permanently in Kulp, where they helped with the defense of the district town. By 1993, however, even Kulp was under siege from the PKK. The civilian population, under suspicion of siding with the PKK, was not allowed to settle in Kulp and migrated to the provincial capital Divarbakır.²⁷ Some of them later migrated to Mersin, İstanbul, and İzmir. We see here how villagers were moved not just to nearby and district towns, but also effectively ejected from the area and forced to make new lives in far away cities.

Box 6.2 The Village Guards of İslamköy

The fifty families who had joined the village-guard militia in İslamköy by the end of 1993 comprised all thirty families from Tur and Hamık (twenty from Tur and ten from Hamık)—these families were al inter-related—with the other twenty families from Kuyû, Vank, and Xuş. The families from Tur and Hamık in particular belonged to the poorest in the village. They were landless, or owned only very small pockets of land, and earned low incomes working for others in the village. Their ancestors had been migrants from Solhan (Bingöl), who had moved into the area two generations previously (most likely in the 1930s), and established the two settlement cores Tur and Hamık. The families from Tur left the village in 1992, after a violent incident, and labored as seasonal workers in Bismil, returning to İslamköy as village guards in 1993. In return for participation in the village-guard system, villagers received a small wage—in 2004 it was about 250 million Turkish liras a month, approximately 150 euros.

A rather striking side-effect of the families' integration into an armed institution at war with the PKK was that it inverted the social order in the village. The guards became the masters of the village, not only because they carried arms, but also because they were supported unconditionally by the Turkish armed forces and the civil authorities in Kulp and Diyarbakır, i.e. the district administrator and governor. As one of the civilian inhabitants remarked:

²⁷ Many displaced villagers from İslamköy settled in and around Koşuyolu, in the Bağlar quarter.

In the village, every single village guard has a power equal to that of the chief of the general staff. A village guard can decide over matters of life and death, as long as he can categorize his conduct as 'antiterrorism.

The İslamköy village guards and civilians live apart, in the main. They maintain their own, separate, minibus connections between Kulp and Diyarbakır, do not trust each other and have their own livelihoods. While the civilians do not feel comfortable in the village, the village guards are on the alert in Diyarbakır. The guards consider the civilians to be potential terrorists. 'There is no doubt about whose bread they eat,' said one, implying that the civilian villagers are working for the PKK. Other inhabitants of İslamköy call the village guards *caş* (donkey foal), historically a term also used to designate the Kurdish armed collaborators with the Iraqi regime.

The villagers look upon these *caş* as 'unprotected' (*sahipsiz*). In fact, they are outcasts, despised by the civilian inhabitants in the village. Although they can ask for army support whenever necessary, they tend to be left to their own to face the guerrillas, and despite being employed by the state and paid a wage, they have no social security or pension rights. The Turkish army destruction of İslamköy in 1994 made no exemption for the property of the village guards, who were left to find their own shelter elsewhere, like the other villagers. The state did eventually provide them with shelters in the village, but not until seven years later, in 2001, and it was of low quality.

In 1998, four years after its evacuation and destruction, plans were made for the re-population of İslamköy. Five institutions were involved: the offices of the governor of the state-of-emergency region (OHAL Valisi), the Minister of Internal Affairs, the provincial governor of Divarbakır, and the district administrator, and the district army command. On April 13, 1998, official procedures were initiated upon the formal request made by the Kulp district administrator to the governor of Divarbakır for the purposes of designating İslamköy as a centre for concentrated settlement (cazibe merkezi). On October 7, 1998, the governor of Divarbakır approved the application and designated it as a return-to-village project (köye dönüş projesi). The state-of-emergency region governor ratified İslamköy as a centre-village settlement on July 11, 2000, and in September building activities commenced. Within two months, the first houses (75m² dwellings on 225m² plots) were ready to be handed over to the new inhabitants, and the building construction work for the whole project was completed during 2001.

The village was not reconstructed on its old location, but, in consultation with the gendarmerie, a couple of kilometers to the north, close to Tur (the Settlement Act 2510 authorizes the authorities to rebuild villages at sites other than the original). The new village of İslamköy was constructed at a higher altitude, on agricultural land overlooking the valley where the old village had been located. Army officials had inspected the new location to determine if it could provide security, but the main reason for the selection was the opportunity that it provided for compact building (coupled, of course, with the fact that its was close to Tur, the only settlement area where all the families had joined the village guard militia). In the old village, houses had been built according to the patchwork distribution of private land. The land on which the new village was to be built was claimed by the state, and provided a suitable site for the construction of a new, compact İslamköy, designed on a standard geometric grid system. On the other side of a road, Tur was rebuilt in a similar fashion.

According to the initial return-to-village project for İslamköy in 1998, 178 houses were to be built, 108 in New Islamköy, as the re-sited settlement might be termed, and the other 70 in Tur. The authorities anticipated that New İslamköy would increase to a village of some 200 households and Tur to 100, providing shelter for something around 1,500 people in total. In 2001, the GAP Regional Development Administration transferred 933 billion Turkish liras (approximately 780,000 euros) to the governor of Divarbakır, and by the end of the vear about 670 billion Turkish liras (approximately 540,000 euros) of this had been used for the construction of houses along with the development of infrastructure, in particular an all-weather, surfaced road between İslamköy and the highway between Diyarbakır and Kulp, securing good access to the new settlements. Instead of the planned 178 houses, however, only 50 houses were constructed, 30 in Islamköy and 20 in Tur (into which the village guard families started moving in 1999). Lack of resources is the official explanation for the reduction from 178 to 50 houses, but the shortfall is far below the target. The building work was curtailed when it became clear that many less houses would be needed than had been envisaged; the project, uncoordinated with appropriate procedures of village consultation, was just unrealistic, principally because of the refusal by 130 evacuated families to become village guards and be resettled in the new, compact village. Instead, they insisted on returning to their own settlement areas, pitching their tents through the spring and summer of 2001 on the remains of the old village. They stayed there until weather conditions worsened, and returned to Divarbakir when winter fell. Some of the village families had filled in return-to-village application forms (*Dönüş Yapmak İsteyen Aile Fertlerin*), in which they exonerated the state from all responsibility for burning down their village and shifted it to terrorism. The forms, completed in triplicate, were handed over to the *muhtar* (village head), the *kaymakam* (distinct officer), and the gendarmerie, and the legal right to return was granted.²⁸

By 2004, a total of 45 families had acted on the right of return, gone back to the old village and rebuilt their houses (28 in Kuyû, nine in Xuş, and seven in Vank). Villagers returning to the old settlement organized their own resettlement from Diyarbakır, not only rebuilding their houses, but also connecting their houses to the regional electricity grid. They tapped electricity from the system established by the authorities to provide for the İslamköy return-to-village project of New İslamköy and Tur, effectively now the village guard settlements. The villagers had to face bitter disappointments too. The district officer refused them permission to rebuild the bridge over the stream reconnecting Vank and Kuyû. Likewise, the highest civilian authority in the district did not permit the rebuilding of the school, even though the villagers offered to pay the costs.

As a consequence of, on the one hand, the authorities' reconstruction of İslamköy at a new location (New İslamköy), and its inhabitation, along with nearby Tur, by village guards, and, on the other, the civilian villagers' rebuilding of their houses in the old village, two different settlements arose. Each set of inhabitants claims their settlement to be *the* village, the civilian returnees because they have reconstructed what had always been the village in the past, and the village guards because they have won their entitlement with their blood spilled in 'defense' of the village, nine of their own having died and become 'martyrs' in the war against the PKK.²⁹

²⁸ In 2001, inhabitants from the neighboring village of Akdoruk (new name, old name Gajvas) also filled in the form, a condition for return, requesting permission to return from the district—but permission for them was withheld. A little west of İslamköy, Akdoruk/Gajvas had comprised 96 houses before its evacuation in 1992. The official reason for the evacuation was that security could not be provided, but refusal followed the refusal of the villagers to become village guards. Permission to return was eventually granted, but only for five days in a week, to carry out agricultural work.

²⁹ Actually, although nine village guards died a violent death, the cause of death of one of them is not clear. The authorities claim that he stepped on a mine, but some of the villagers say that he died as a consequence of an internal fight among the village guards.

The civilian inhabitants of İslamköv reject the claim of the village guards by challenging the social legitimacy of the village-guard institution, referring to their bad reputation. In fact, the village guards are known to be the least trained and disciplined of the government's security forces and have been repeatedly accused of corruption, common crimes and human rights abuses, including in İslamköv.³⁰ The village guards, for their part, argue that the civilians' presence hinders the war on terrorism. The village guards make occasional complaints to the gendarmerie about male returnees, reporting the presence of 'suspects', possible guerrilla combatants, or suspicious movements at night in and around the village. Some villagers even left the village as a consequence, not only because they fear arrest and assault by the gendarmerie, but also because the village guards have pointed them out as potential targets, and might kill them should the opportunity arise. Whatever the truth of these claims and counter claims, whatever the basis in reality for the guards' complaints and the civilian departures, they do, quite clearly, serve to dramatize the acrimony and distrust that the two groups feel for each other.

Village guards and civilians are also in bitter conflict over scarce resources like land and water. Two villagers accused the local chief of the village guards of having confiscated 40 dönüms of their land, cultivating part of the land with wheat and putting another part aside for grazing animals. The confiscated land, close to Tur, had been fallow for decades, but according to the land register, it was the shared property of the two villagers, who then decided to take legal actions. A court of law in Diyarbakır decided in May 2002 that the land belonged to the civilian families, and that the local village-guard chief should vacate the land. In spite of requests to execute the verdict, neither the district officer nor the district police took any action, and so the land remained occupied by the village guard chief. This is illustrative of the way in which the state system supports the village guards at local level, i.e. in a tendency to collusion, overt or implicit, by district officials and police with the guards in matters of dispute with civilian villagers (notwithstanding an apparently independent judiciary, which may be laudable but carries little weight in the face of executive power backed by the enforcing agencies). Villagers who refused to join up with the state forces may pay a continuing price, even after a permitted return.

³⁰ See Chapter 2, note 27.

CHAPTER SIX

Water resources are particularly scarce in the high ground of New İslamköy. With the construction of the new settlement, a water pumping system also was installed to get the water up from the old village to the new site, for both domestic household consumption and agricultural use. The inhabitants of the old village claim that this has jeopardized their water rights. These villagers had earlier developed a 17-day rotation system of irrigation for the land, through which every owner of land was supplied with water for a period of 3-12 hours, depending on the size of his land. The civilians now feared the water supply to New İslamköy would exhaust the resource and disrupt their own distribution system. The matter was laid to rest, at least for a while, after the pumping station, which is located in the old village, broke down. Having constructed the pumping station in the first place, however, the authorities then failed to take responsibility for its repairs, and the village guards do not have the money for it. This appears to be another example of the state's ambivalent, uncaring even, attitude to its own seconded forces-which ought not to be particularly surprising, one might suggest. The village guards are, after all, 'only' low status Kurdish villagers, at the bottom of the hierarchy of the armed forces.

The conflict between the two sets of residents is also played out in regard to the administration of the village, but it is the opposite theme of state support for and collusion with the village militia that re-emerges when we consider the local politics. Essentially, there has been a battle for control, with the civilian returnees attempting to wrest power away from the village guards. In 2001, the civilian returnees initiated the establishment of an İslamköy village association. Village associations are a common type of body in Turkey, generally acting in a supportive capacity in the big cities but also sometimes based within the locality, legally entitled, for example, to represent and act on behalf of a settlement. The İslamköy Association (İslamköy Derneği) was to represent the whole village (both village guards and civilians). However, the board was to be composed of one representative from each of the four guarters, Kuyû, Vank, Xuş, and Tur (i.e. representative by area, independent of population, and based on the traditional heart of the village, ignoring the project settlement of New İslamköy). This would result in three board representatives for the civilians to the village guards' one. Unfortunately for the civilians, the move was unsuccessful and the association failed to materialize after a procedural 'mistake'-the statutes for the proposed association were submitted two days outside the legally permissible period and the petition for the establishment of an association thus rejected. Furthermore, according to Turkish law, an

association with the same name cannot be established for the five years following a failed attempt. The civilians blame the representative from Tur, a son of the village-guard leader, for this mistake, and suggest it was done deliberately in order to sabotage their attempt to establish an alternative line of communication to the outside world.

In fact, the attempt to establish a village association represented an attempt to sidestep the representative office of the village *multar*, a position now in village guard hands. Before the evacuation and destruction of İslamköy in 1994 the muhtar had held office in the centre neighborhood of Kuvû, but after the displacement of the civilians, the position was taken over by the younger brother of the chief of the village-guards, an inhabitant of Tur. In 2004, with the March 28 local elections impending, over 100 villagers who claimed to have returned to the old settlement tried to register to vote, in what appears to have been a concerted attempt to regain control of the *muhtar* from the guards. They requested voter-registration forms from the new *muhtar*—but he, however, refused to hand them out. Subsequently, the villagers lodged a complaint to the *kaymakam*, who asked the gendarmerie to investigate the issue. The gendarmerie concluded that a few requests were ineligible because those villagers had allegedly not filled in the return-to-village form, while the majority of the complainants could not be registered as voters as they did not live in the village the whole year round and used their village shelters only in the summer (this in the face of the villagers' argument that in fact they lived in the village eight months a year, making İslamköy indeed their main place of residence, and coupled with the village guards' own extended settlement pattern which saw them based outside of İslamköy). The villagers claim that had their registration attempt not been denied, they would have been able to swing the vote for the *muhtar*'s office. Together with the 44 voters already registered-villagers who had registered without any problem for the national election of 2002—the civilians would have had a total of 152 votes, thereby outnumbering the votes of the 120 village-guards (assuming both parties were to vote as a bloc).³¹

With the failure to either establish an association or register to vote, the inhabitants of the old village continued to be 'represented' by the village guard *muhtar*. This was important because it is the *muhtar* who

³¹ Both groups had indeed voted en masse in the local (*belediye baskanlıgı* and *il meelisi*) elections, the villagers registered in the old settlement voting for the SHP, and the village guards for the AKP.

CHAPTER SIX

represents the village to kaymakam, and the kaymakam is the local authority ultimately responsible for service provision and infrastructure development in the village. Lacking an official channel of communication with the office responsible for such practical decision-making, the inhabitants of the old village now expressed their concerns directly, in the form of written requests and complaints. They petitioned the kaymakam to establish a school in the old village, distinct from the school in the new settlement, and against the proposed establishment of a new health clinic in New İslamköy. The kaymakam turned down the request to reconstruct the old school, on the basis that there were no pupils—a catch 22 the villagers argue, as the reason there are no children is because there is no school! The complaint of the villagers against the establishment of the clinic in the new village was not in vain, however. Because of the animosity between the two sets of residents, the Health Care Directorate (Sağlık Müdürlüğü) declined to establish the clinic in either of the settlements, new village or old. Breaking the deadlock by establishing the clinic somewhere on the road in between the two settlements was mooted, but implementation has failed to materialize.

Village return is not a one-dimensional affair in which people just go back to their village, or not. Reviewing the case of İslamköv, three different processes can be identified within the return. First, two different settlements took shape—the 'new village' of the return project, comprising two settlement units (the old quarter of Tur and a newly constructed settlement unit close to it), and populated by village-guards and their families; and the 'old village', comprising three quarters (Kuyû, Vank, and Xuş) and inhabited by civilians. Second, the destruction and reconstruction of the village has not led to a straight-forward re-habitation, but to extended settlement patterns, in which people live part of the time in (one of) the village(s), and part of the time outside-the village guards based at the nearby district town of Kulp and staving in İslamköy for varying, irregular periods of time; and the non-guard, civilian villagers tending to winter in Diyarbakır. These movements are themselves in flux as people continue to adapt to the new circumstances-the civilian villagers in particular, who initially were forced out of the area, then received no assistance in returning (refusing what was offered), but have since been able to reestablish their lives back in the village on a permanent footing. This, however, brings us to the third factor process, which has resulted in a changed demographic. The civilian villagers who have returned tend to be mainly elderly people. During holidays, the youth and young families come

to the village to spend some time, but otherwise they prefer to stay in Diyarbakır, or elsewhere. Settlement is an organic thing—once uprooted and transferred, people do not always easily re-root back where they came from. Whereas the older people may be bound by emotional ties to the land and their lifelong homes, the city has obvious attractions for the young, starting out in their lives. The villagers now refer to their village as an *old people's village*, a *sleeping village*, and a *summer place (ihtiyar yerleşim, yatma yerleşim* and *yazlık*).³² In this respect, the outcome of the evacuation-destruction-reconstruction-return cycle in İslamköy has been to hasten the already ongoing urbanization of the population prevalent in our times, especially in 'developing' areas—but to hasten it in extreme fashion, changing the nature of the rural settlement in a manner that is divisive, disruptive and chaotic rather than cooperative, organic and measured.

The contemporary situation, with the elderly based in the village and younger generations in the city, is that return in the case of İslamköy has given birth to a new, extended '*rurban*' settlement pattern. The returnees to the village support the younger family members in the city, mainly by growing vegetables and other crops for home consumption. The younger generation may be able to return the favor with commercial goods, such as domestic conveniences, bought with money earned from wages and salaries in the city. Society thus becomes enmeshed in a settlement pattern that incorporates the rural and urban, both within extended families (according to who lives where) and across time (according to when). The effect of the return to İslamköy has been a *rurbanization* of human settlement.

Evacuation and return: the case of Matrani

Matrani (old name, Kuşlukbağı Köyü) is located east of the city of Diyarbakır, near the bank of the Tigris River and alongside the road to Silvan. The village is of a compact kind, with its 45 houses established close together on the road, which cuts through the landscape like a twisted ribbon. Matrani is one of the few villages in the area that have not been raided or attacked by either military or guerrilla, even though

³² These are the Turkish (translated) terms used by the villagers with me, Turkish being our common language of communication. Between themselves, of course, the villagers use the Kurdish terms.

many villagers became a party to the war, by joining the village-guard system. Participation in the village-guard system essentially constituted a source of additional income. The inhabitants of Matrani generally earn a living from the production of wheat and some animal husbandry, although some also have other sources of income, such as truck driving (in slack times between the labor-intensive periods of agriculture—preparing the fields, sowing and harvesting). Village guards appear also to have gained some income from the drug trade. On October 3, 2004, a narcotics team of the gendarmerie, disguised as buyers, arrested a few village guards (including the village *muhtar*), and confiscated fifty kilograms of marihuana (Zaman Gazetesi 2004).

As mentioned above, two population groups inhabit the village of Matrani: Kurds from Viranşehir and migrants of Turkish origin from Bulgaria. The Kurds came to the village around 1895 as the Hamidiye militia and never left. The Bulgarian Turks came to the village in 1939, having been given land and houses during the presidency of İsmet İnönü (the nationalist carving out of) Turkey and the Balkan States from the Ottoman Empire went hand in hand with population exchanges and ethnic cleansing, part of which involved resettlement projects, such as this, with rehousing and land donation).

Murat Amca is one of the Bulgarian settlers. He had lived with his family in the proximity of Varna in Bulgaria. In the Ottoman era Varna was a garrison town and major trading port, with strong commercial relations with Constantinople, Venice and Dubrovnik. Murat Amca had lived the early years of his life in a village called Türkarnavut, which was said to have been co-established by a Turk and an Albanian. Together with his older brother, two sisters and parents, and other Turks from the village, Murat Amca had left Varna for İstanbul in 1939, when he was nine years old.

The Bulgarian Turks were brought in large vessels, from the northeastern Aegean through the Dardanelles to İstanbul. Murat Amca's group was then put on a train to Diyarbakır. These *göçmen* (migrants), as they were called, were settled in some sixteen villages and the three urban settlements in the Diyarbakır–Bismil–Çınar triangle. The area had plenty of free land since many of its former Christian owners had been deported or killed. In Matrani, the state constructed 109 houses in twelve rows. The houses had two bedrooms, a main (living/guest) room, kitchen and larder, with a shelter outside attached to the house for animals. The houses stood out with their orange roofing tiles and gable roofs. There are only two of them left today. According to secondary sources, 4,725 Bulgarians were settled in the triangle under the provisions of Law 1505 and Law 2510 (see Table 6.7). In addition to the Bulgarians, migrants from Palestine, Romania, and Yugoslavia were also settled in the area. Law 1505 (passed on June 11, 1929) regulated the distribution of land, and Law 2510 (June 14, 1934) provided a general framework for resettlement. The authorities distributed among the migrants 54,769 *dönüms* of land according to one source (Beysanoğlu 2001), and according to another 164,070 *dönüms* of land, 284 ploughs, 636 oxen, 2 mares, 2 donkeys, 22 shops, 61 cars, 51,975 kilograms of seed, and 68,906 *kuruş* in cash (Anonymous 1938a). Murat Amca recalls that every head of a migrant family was given 35 *dönüms* per family member—so his father, having a wife and four children, received 210 *dönüms*.

(Source: Beysanoğlu 2001: 1028)					
Diyarbakır Center	Bismil	Çınar	Ergani	Silvan	Total
Abbas Karabaş Kabı Köprübaşı Tavuklu Matrani Şemami Yeniköy	Ambar Çöltepe Göksu Mollafeyyat Salat Ulam	Çınar Beşpınar	Ergani Herbetu	Şımşım	
461 houses	535 houses 1,926 people	159 houses 612 people	52 houses 259 people	5 houses 25 families	756 houses 4,725 people

Table 6.7 Resettlement of Turkish Bulgarians in Diyarbakır(Source: Beysanoğlu 2001: 1028)

After their initial resettlement in the Diyarbakır–Bismil–Çınar triangle, the Bulgarian Turks were left to their own devices. In 1941, the village was struck by drought and bad harvest, which brought famine and caused the deaths of several migrants, among them the father of Murat Amca. At that time his older brother, then eighteen years old, was serving a four-year period in the military as a private in the city of Samsun. Murat Amca, only eleven years old, was the oldest male member of the family at home, and together with his mother had to take care of the land.

In Turkish literature, the resettling in Anatolia of the Turkish populace from abroad is identified with the advancement of a Turkish identity and an economic revival in the area (Karpat 1985: 76; Tekeli 1990: 58). The communities of Bulgarian Turks, however, did not establish domestic centers of Turkishness. On the contrary, in the course of time most left the area. Those who stayed were linguistically 'Kurdicized'—living among Kurds, they learned to use Kurdish in their daily lives. It is widely held that migrants from the Crimea are responsible for the development of wheat production in the Ankara–Eskişehir–Konya triangle, that migrants from the Caucasus contributed to the development of animal husbandry in Anatolia, and that the introduction of the potato there is also related to the establishment of distinct migrant communities (Tekeli 1990: 58). Again, it is hard to find evidence for the migrant-innovation theory in the Diyarbakır–Bismil–Çınar area.

The Turkish-Bulgarian migrants in Matrani claim they tried to raise modern dairy animals, but gave up because the cows were plagued with disease. In the Özal era during the 1980s, buildings were constructed across Turkey for the establishment of modern dairy farms, one of them on land belonging to the villagers of Matrani—but the buildings were never used for modern agricultural production and remained empty. Villagers pillaged the red bricks, using them for such purposes as the construction of barns for their houses, and over time the dairy farm buildings fell into disrepair and ruin. Concrete skeletons in the landscape are all that remain now. Far from being innovatory, the migrants stuck to local breeds of sheep and goat, and the water buffalo (*manda*), regarded by developmentalists as a sign of 'backwardness', but praised by the villagers for its robustness and reliable production of four to six kilograms of milk a day.³³

Over the years, all but a few Turkish-Bulgarian migrants have left the village. Socio-economic hardship and increasing violence drove most of them away. The war between the Turkish armed forces and the PKK contributed to a further migration of Turkish Bulgarians from the village. The Turkish-Bulgarian migrants sold their land and settled in Bursa, a city with a large community of Turkish Bulgarians. These migrants will not return: a landless villager does not earn much of a living, the local land represents a poor investment generally for

³³ Modern cows may produce four to five times more milk, but modern breeds are highly susceptible to disease and need regular medical attention (a veterinary doctor remarked that he earns a good living in areas with modern breeds, but is unemployed in an area with the traditional *manda*). The villagers speak highly of the quality of the *manda* milk, which has a fat percentage of seven per cent (compared to three in cow's milk), and is said to be very tasty when mixed with cow's milk and a little salt and mint to make buttermilk (*ayran*).

city-folk, and there is, obviously, no very deep history of attachment to the area. Just one household, of three generations, has stayed in the village, and even they have bought some land in Bursa.

Evacuation and return: the case of Mira

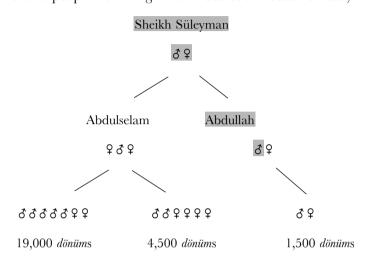
Until the mid-1980s, Mira was a settlement of a compact kind. The village was organized around one extended family, the Mala Abdulselam, which owned all the land in and around the village, totaling around 25,000 *dönüms*—in fact, the Mala Abdulselam owned the village. The family also provided shelter to several agricultural workers and their families (although these families were looked upon as temporary occupants or tenants, given lodgings in return for labor, and not considered 'inhabitants'). By 2004, however, Mira was a mere shadow of the old village. The compact settlement had turned into a scattered group of houses spread wide over the 25,000 *dönüms* of land. Over the course of time, the Mala Abdulselam had disintegrated, split into new *mals* that had dispersed and established their own settlement cores outside the village.

The process of separation was contingent on several events and processes. Most importantly, there was the disintegration of the Mala and division of land between the newly established *mals*, but other important factors included the decision to include the land of the village in the total amount of land to be shared out; the war between the PKK and the Turkish armed forces, which divided households and families and infused relations with distrust; the replacement of governor, the transfer of a military officer from the area; and the national agricultural subsidy policy—all discussed below.

In 1915, the father of Sheikh Süleyman obtained Mira from its former Armenian inhabitants. At the start of the relevant section of the family history, somewhere around the 1920s, the Mala Süleyman was composed of Sheikh Süleyman and his wife. They had two sons, and Sheikh Süleyman divided the land between them, although not in equal shares. Abdullah, the younger of the two sons, died in his early twenties, leaving behind two young children, a son and a daughter. When the Sheikh himself died in 1950, his elder son, Abdulselam, became the head of the family. Abdulselam Ağa had two wives: his first wife gave birth to two daughters and five sons, and his second wife to four daughters and two sons. Abdulselam's *mal* also comprised the wife of his deceased younger brother, and their two children (see Graph 6.1).

CHAPTER SIX

Graph 6.1 Genealogical tree of the Mala Süleyman (at the time of Abdulselam's assumption of the headship, and showing the distribution of inherited land subsequent to his death, grey highlight shows people not living when Abdulselam became head)



Abdulselam Ağa ruled his *mal* as a patriarch, his authority absolute and undisputed. Within a short time of his sudden death at the beginning of the 1970s, his *mal* had disintegrated. The disintegration was contingent on the division of the land of the Mala Abdulselam among the male inheritors and the way the division was organized. Specifically, there was a sequence of probably questionable, and certainly disputed, decisions. First, in 1975, the sons of Abdulselam Ağa decided that Abdullah's son, their cousin Murat, would have 1,500 dönüms of land. Murat Bey was annoved by the location of his land, three kilometers distant from the village, but even more by the size of his share. He claimed that his father's share was about half of the 25,000 dönüms, to which he, as his only son, was entitled, a claim that continues to be upheld by his sons. Unable to prevail over the seven sons of Abdulselam Ağa, Murat Bey separated from the village in anger and constructed a house his allocate land. Next, with Murat having been apportioned his share of the land, the sons of Abdulselam Ağa then divided the remaining land among themselves, into six shares of about 4,000 dönüms. The number of shares was not equal to the number of sons. Instead, the five sons of Abdulselam Ağa's first wife, who were the eldest and organized the division, decided that the two sons of the second wife, one of them still in his teens, should receive one share of approximately 4,000 *dönüms* between them, and divided the other five shares among themselves.

Complicating matters further, and sounding a death-knell for the future of an integrated settlement, the sons of Abdulselam Ağa decided to include the village land into the total amount of land to be divided. This decision was in contradiction to the village law, according to which village land was to be considered as common property-but the muhtar was one of Abdulselam Ağa's sons. As one of the brothers, he participated in the decision to include the village land into the inheritance to be divvied up, and failed, as *muhtar*, to enforce village law. Following the division of land, matters continued to deteriorate. The new landowners started to bicker over the course of pathways alongside the fields, which were supposed to mark the borders of land and animal trails. The bickering over borders and trails became more serious in the next generation, between cousins (amca oğlu), and between cousins and uncles. Squabbles became conflicts, conflicts that appear to have become ritualized into a method of establishing authority over the land and determining definite borders.

At the end of the 1980s, a new actor moved into the village, the PKK, and by the turn of the 1990s, PKK guerrillas were visiting the village on an almost daily basis. The guerrillas spread propaganda, established connections and drafted recruits. The villagers provided the guerrillas with food and supplies. The PKK developed good relations with two social categories of people in the village: the teenage children of the landowners, and the agricultural workers. They were stirred by the leftist discourse of social change and enthused with the idea of independence. Both provided the PKK with intelligence, not only about the authorities but also about the landowning families-information related to agricultural production, for example, which was used by the PKK to levy taxes. Relations with the landowners were less friendly. The levy of taxes was not very much appreciated, of course, but more important was the group's leftist theory and practice. The landowners were alarmed by the socialist rhetoric of the PKK, which was associated with land reform, but the guerillas' attitude towards the ağas was unprecedented. In the summer of 1994, two women guerrillas beat up one of the landowners in the village after villagers' had complained about what they described as exploitive behavior. The fact that the corporal punishment was executed by women was a greater humiliation than the punishment itself, and is still related with twinkling eyes by some of the women in the village.

CHAPTER SIX

The punishment of the landowner underscored the fact of how the authority in the village had shifted from the ağas to the PKK. In an attempt to regain control over the village, the two oldest sons of Abdulselam Ağa, one of them the landowner who had been beaten up by female guerrillas, proposed that the villages volunteer for the village-guard militia. The proposal met strong opposition from other family members, however, and was abandoned, partly as a result of this opposition, but also because the landowners did not want their sons to become involved in the armed struggle against the PKK, which might have cost them their lives. While this issue was being resolved, the violence in the village continued. Two villagers, grandsons of Abdulselam Ağa, who had kept close contact with the PKK and lent them a helping hand, were dragged out of their houses one night and killed. Their mutilated bodies were found in the fields near the village. The army accused the PKK of murdering the men, and the PKK accused the army. And both the PKK and Turkish armed forces tried to turn the dead men into their martyrs, and to link the villagers to their struggle.

The village-guard issue and the killing of the two men contributed to the development of an extended settlement pattern among the landowners. They left the village and settled in Diyarbakır, Mersin or Ankara, only returning to the village to monitor the sowing and harvesting, work done by agricultural workers hired on a daily basis. By 1996, permanent inhabitation was reduced to one landowning family—who had inherited the village—and three workers and their families. This situation continued for almost four years, until 1999, when the war between the PKK and the Turkish armed forces came to an end, and the landowners started to return.

The authorities, in the person of a captain of the gendarmerie who would occasionally visit the village, floated the idea of establishing what he called a *village-town*—although his proposal really meant nothing more than the construction of a compact settlement. The captain inspected a location near a creek and decided that it was appropriate for the compact settlement. The *village-town* idea struck a chord with some of the families, but was rejected by others. Old tensions were revived: the people (families) who welcomed the idea of resettlement in a compact settlement were those who had also proposed the idea to volunteer for the village guards back in 1994, with opponents of the compact village idea being those who had resisted the village-guard proposal. Tensions decreased after the captain was posted to another area and the idea abandoned, but families remained suspicious of each other and one landowner after another constructed a house on his own land. Familial fractionalization resulted in village fragmentation.

Finally, the contribution of the Turkish state, albeit unintentional, to the social fractionalization of the Mala and physical fragmentation of the village was extended by an agricultural policy implemented from 2000 onwards, which granted subsidies to farmers in accordance with the size of their land. Subsidies were awarded at about ten euros per dönüm. With the landowners in Mira typically owning something around 4,000 dönüms of land, they each received yearly subsidies to the tune of some 40,000 euros. This money was not invested in the land as the state intended, however, or even in the village, but used for further construction of new houses away from the village (and the acquisition of luxury goods, such as new cars). In fact, all it did was to make a bad situation worse, from the perspective of the local social network. In Mira, as in Matrani, we see an example of how the war with the PKK made a decisive contribution to processes already in play, irredeemably altering the local settlement pattern. The grand scheme of development, or rather, sorry tale of degeneration, ideas and plans regarding resettlement, the mooted village-town project in Mira, amounted to nothing.

Conclusions

Evidence from village studies (Beruk, İslamköy, and Mira) indicates that the authorities preferred concentrated and compact settlement. In Mira, a military officer floated the idea of constructing a compact settlement, but the plan was abandoned before being fleshed out in any detail. The authorities did make plans to reconstruct İslamköy and Beruk as compact settlements, comprising 178 and 500 houses respectively, but in both cases the intentions failed. In the case of Beruk, plans for concentrated settlement were abandoned after legal objections by the villagers. In the case of İslamköy, the authorities succeeded in constructing a new, compact settlement unit, but only of 50 dwellings housing village guard families, the civilian population refusing to settle there and setting about reconstructing the old village instead, notwithstanding resistance and obstruction on the part of the district authorities. As a result, the new settlement unit did not become the compact settlement, but simply a compact settlement (and split in two, 30 houses in one part and 20 in the other). Furthermore, it was related to the old village in a

CHAPTER SIX

contentious way, a side effect of the development being a hardening of borders of division between populations, with the village guards in the new settlement and the civilian returnees in the old, and competition over resources and services between the two groups of inhabitants.

Although reliable statistics are not available, return seems to be taking place on a significant scale, notwithstanding the failure of civil projects, and difficulties of various kinds (above, 6.1). The village studies reported and discussed here further indicate that in the absence or failure of schemes, and despite the several forms of obstruction, hardship and danger faced, the initiative to return is taken by people themselves. This return takes place in the form of what may be called a *counter-track*. The return may be called a *track* because it lacks the general organization and coordination that characterizes a scheme, but evolves as processes of movement of people from cities to previously inhabited settlement areas. It may be called *counter* because it a) does not result in a restoration of the old settlement structure, and b) interferes with plans and approaches of the state to construct compact and concentrated settlements.

The concept of 'village return' asserts the *right* of displaced villagers to return to their villages, from whence they were evacuated by brutal force and illegal means. However, evidence from the village studies indicates that we have to be careful with our use of the concept of return. Return has the connotation of going back to a prior location (home) or to a previous state (restoration). Yet not all people who establish themselves in the evacuated and destroyed villages are returnees (cf. the case of Beruk). In cases where there is return of former villagers, this does not imply restoration. A return of people from the city to their land does not necessarily imply a return to the old village, as households with access to (ownership of) sufficient land may and often do prefer to settle there, resulting in the establishment of new settlement cores and a new settlement structure, one which is less compact and more dispersed than what had existed prior to evacuation.

Changes in the control of a household over land affect the way in which return and resettlement takes place. In the case of Mira, the fragmentation of the village has resulted in *hamletization*. The disintegration of Mira as a compact settlement and its reconstruction as a dispersed one was caused by the coincidence of various factors, of which the war was only one (others being the disintegration of the household that controlled that land up to the 1970s and the particular division of land among the male members of that household. In the case of Beruk, changes in the control of households over land did not so much result in a fragmentation of the village as in a low level of return, a *hamletization* by default, one might say. After the evacuation of the village, most households sold their land, and the 'returnees' were those who had bought land, not having actually lived in the village previously. Most of the previous inhabitants had effectively released their right to live in the village with the sale of their land. In the case of İslamköy, the hamletization resulting from the low level of return and consequent failure to 're-coalesce' as a single whole was importantly caused by the reconstruction policy of the authorities, and the persistence of the village-guard system.

The re-structuring of social settlement in the village-to-city, rural-tourban migration trend, which is so pronounced in Turkey, was given a sharp injection by the Turkish state village evacuation and destruction program employed in the war with the PKK. As the case of İslamköy demonstrates, this has only been exacerbated, and in dramatic fashion, by first, the failure of the authorities to conceive of (let alone plan and execute) an adequate resettlement program and second, the local authorities' impeding and hampering of villagers who have taken matters into their own hands, and genuinely returned, in at least something like the full sense of the word.

Finally, these case studies indicate that a close look at the way 'return' has actually been taking place on the ground reveals the development of a new settlement pattern. This settlement pattern may be well described as *rurban*, an extended settlement pattern in which rural and urban settlement are intermeshed. In reviving the term introduced by Nusret Kemal Köymen in the 1930s, however, we introduce a rather different meaning, and not without some irony. Köymen's *rurban* envisaged a settlement form denying the rural-urban divide; he imagined an idealistic and ideologically planned and controlled restructuring of the territory by the state in the interests of the people, its nation. What has transpired—is transpiring—however, is a resettlement on both sides of an exaggerated rural-urban divide; there is a acceptance of realities and a chaotic reclaiming of the territory following the near total failure of the state to do anything except maintain the barest minimum of control over the nation, and its peoples.

In the case studies reported here, the rurban settlement pattern has taken two distinct forms. In Mira, the rurban settlement pattern is temporally successive. Expressed in broad terms, there seems to be a tendency for people only to live in the village to which they have

CHAPTER SIX

'returned' at certain times, i.e. they are not continually resident throughout an entire twelve-month period. The returning landowners have not returned permanently from the city to the village, but settled in both the city and the village, according to the time of the year. The landowners stay part of the year in the village (during sowing and harvesting, on religious holidays), and part of the year in the city (during the winter cold and summer heat).

In İslamköy, on the other hand, the rurban settlement pattern is not temporally successive, but spatially segmented. In most families, only the elderly have returned to the village, the younger members of the familv remaining in the city. The rurban settlement pattern has developed within the family. On the one hand, there is a generalized tendency for the younger people in extended families to embark on an urban life—especially young nuclear family units because of a deficiency in schooling facilities in the villages, and young men because they fear the local security forces—while on the other hand, older people have emotional attachments to the land and their memories that call to them more keenly in their latter stages of life than do any bright lights of the city. Furthermore, while in the past, migrants moved from the village to the city to help to sustain the livelihoods of those who remained in the village, now the returnees to the village also help to sustain the livelihood of family members in the city, through the provision of village (vegetable and animal) products.

In short, what is referred to simply as 'village return' is in fact a multifacetted process of (re)settlement, leading to a new 'rurban' settlement structure and (its) new settlement patterns.

280

CHAPTER SEVEN

SUMMARY AND CONCLUSIONS

The tradition of the oppressed teaches us that the 'state of emergency' in which we live is not the exception but the rule.

Walter Benjamin

Rather, like the revolutionaries of the early modern period, we will once again have to reinvent the concept of democracy and create new institutional forms and practices appropriate to our global age.

Michael Hardt and Toni Negri¹

Introduction

The territorial production of space—in the form of settlement and resettlement policies and practices—and the cultural production of society, in particular the Turkish individual, or *'homo turca'*, has been a recurrent theme in the grand narrative of Turkish modernization. Turkish modernizers imagined that they could produce 'Turks' by changing the spatial format of society, although there was neither consensus about what exactly that spatial format should be, nor consistent and comprehensive efforts to implement such policies. What was not desired was reasonably clear, namely, the dispersed, disorganized, disconnected and un-integrated, parochial patchwork of hamlets and small villages of Anatolia inherited by the republic from the empire. But precisely what should replace this, and quite how, has never been agreed upon—at least, not for long enough by enough people with sufficient political and economic power to make a difference.

The idea that the organization of space is related to the production of social subjects is a cornerstone of nationalism as a geographic project (Öktem 2005). It has been argued that the striving towards modernity has to be considered as at the same time both a productive and destructive process. In order to create, modernity destroys. Settlement and resettlement policies and practices have been treated as products

¹ Benjamin 1940: VIII and Hardt and Negri 2004: 238.

of modernity. The productive side—the creation of a new environment for the betterment of social life and the molding of identity—and the destructive side—the destruction of environments that are considered incompatible with the master plan of modernity and thus located outside of modernity—are difficult to disentangle. This has been illustrated with, among others, the categorization and ranking of places by the architect Abdullah Ziya, who invented the category 'negative villages' for those settlements which he considered not to have any value. The category of the negative—defined by size (hamlets), geography (mountain locations), or politics (settlements in insurgent areas) defines the object of destruction. This destruction is not an aim in itself, but part of a process of production, such as the nation-state, or, military control over a geographically defined population.

Main findings

The immediate concern of this study was an investigation into the logic of official resettlement policies in those areas where state authority in Turkey was contested and challenged by the Kurdistan Workers Party, the PKK, in the 1980s and 1990s. Adhering to the idea of the state as a cluster of institutions-not necessarily tightly connected, and in particular circumstances loosely related or even contradictory-concerned with the administration and control of a geographically determined territory, its land and its population, we have been able to analyze settlement and resettlement policies as practices of institutions, sometimes in harmony with each other, sometimes discordant. Institutional practices as not necessarily corresponding or supplementary to each other, has been discussed in the case of return policies, with a primary line of division defined by the two poles of the civil/military axis. Return, although conditional, has been favored by institutions working from a developmental paradigm, and opposed by those working with a security paradigm. A secondary line of division has been drawn by political orientation. The ideas formed under one government or by one politician have tended to be rejected rather than taken on and developed by others.

The analysis of settlement and resettlement policies in the Southeast at the turn of the 21st century is combined with a genealogical approach, tracing back the ancestry and commonality of contemporary policies and practices and those in the recent past, going back, that is, about a century. This genealogical approach has allowed us to go beyond traditional divisions between 'settlement' and 'resettlement', and integrate the two in a historiography of 'spacing people'.

Three main sets of conclusions are to be drawn from the empirical findings of this study, considered below and here summarized:

1. The evacuation of thousands of villages and the displacement of hundreds of thousands or even millions of Kurds should be not viewed as collateral damage from a war of state forces against insurgents, but as one of its very objectives. After 1991, the evacuation of villages became a constituent element of the Turkish counter-insurgency strategy against the guerrilla of the PKK. Its aim was to deprive the insurgents of their rural environment. The corollary of this was the creation of a new social order based on an urban settlement structure.

The objective of the resettlement policy of the Turkish army was the massive destruction of relatively small (and isolated) rural settlements, and the enforced mass-migration of people from the countryside to the cities. The genealogy of settlement policies in Turkey discloses that the dissolution of small rural settlements, although executed in an 'exceptional' situation and by means of intensive violence, in fact conformed to the history of previous settlement policies and plans. However, the forced settlement of the displaced in towns and cities (generally the large cities, both within and outside the region) is at odds with previously prevailing rural settlement policies, which aimed at the establishment of growth-poles in the countryside. Rather than slowing down or even reversing migration from the Southeast over the last two decades has had the objective of accelerating this population movement.

Historically, rural settlement policies in Turkey emanate from a radical conceptual critique of the dominant understanding of the spatial and economic dimensions of modernity, namely, as urban and industrial. The modernist detachment of industrialization from the rural economy and its establishment in urban centers was considered a historical error. According to this understanding, modernism, industrialization and urbanization did not necessarily coalesce in the assumption of a mass physical movement of people from the countryside to ever-growing cities; instead, the development of a new spatial and economic entity was aimed at, one that was both rural and urban, at the same time agricultural and industrial. It was believed that only this new hybrid could provide the basis for a social life that was also national (at least, or especially, in the context of Turkey, and, by extension we might suggest, where the existing territory combined a dispersed settlement structure (due to agriculturally-based economy, mountainous terrain, etc.) with a relatively young state). The new, hybrid entity was referred to by such names as 'rurban', 'agrindus' (*tarsan*), 'village-town' (*köykent*), 'agricultural town' ('tarım-kent), 'center-village' (*merkez-köy*) and (the wider scale, organizational) 'sub-region' (*alt-bölge*). The concept of such a settlement entity bridging city and village and its use as a tool for development in the Southeast (as part of a regional redevelopment policy) has been contested over the last two decades, and rejected by state institutions responsible for providing security (in particular the military and governors, but to a certain extent also district officers).

2. Official plans (of civilian origin) for organizing a 'return to village' have not been concerned with a recovery of the evacuated and destroyed rural settlements, so much as with a search for an optimal new settlement structure and entity. The key-concepts of village-town, center-village and sub-region have been used to probe into the possibilities of identifying rural areas where urban and industrial growth and expansion was feasible. The genealogy of settlement policies reveals that these concepts emanate from the idea that instead of massive migration from rural to urban areas, what was envisaged was a new type of urbanization, one based on 'rural-urbanization', the development of villages possessing elements of urban and industrial settlement. The military supported this approach until the 1980s, but thereafter started to oppose it, because it was thought that it would contribute to (a partial recovery of) an environment for insurgency.

3. The concept of return is insisted upon by civil society organizations to assert against the state has the duty to recognize and uphold the *right* of displaced villagers of voluntary return to their homes and land. Evicted both directly and indirectly, by brutal force and illegal means, villagers have this as a human right guaranteed by UN charter. Sociologically, however, the concept of 'village return' is problematic. Empirical evidence from this study indicates that not all migration from urban entities to evacuated rural entities is, in fact, actually return. Also, the migration from urban to rural entities does not necessarily result in a recovery of the old way of life, but leads to the emergence of new settlement patterns and structures.

Official statistics suggest that villagers headed back to their homes in large numbers. These numbers need to be considered with care, since they lack detail and are not verifiable. Yet, even confirmed statistics on return would need explanation. Evidence suggesting that there has been

return in the province of Divarbakir to about 30 percent of the evacuated and burned villages, involving about 30 percent of the evacuated households, for example, still needs to be contextualized. It is important to note that even when people are allowed to construct shelters, the reconstruction of livelihoods is seriously hampered, for example by prohibitions from taking animals to summer pastures, a serious obstacle to the recovery of animal husbandry. Alternative sources of income, other than participation in the village-guard system, are not provided. The authorities typically do not even provide the returnees with basic services, for example electricity and drinking water, and returnees have to organize and pay for connection to the electricity grid, water mains and sewerage systems themselves. The reconstruction and equipping of schools is obstructed, with the effect that families with schoolchildren stay in the cities and do not return except for holiday periods. Moreover, young men are fearful of the military and paramilitary forces, and therefore do not return or only stay for short periods of time. As a consequence, most people do not return permanently even though they may wish to, but only stay seasonally or part-time, and most of the permanent returnees are elderly people.

The argument that the village evacuations and displacement of people should be not viewed as (unfortunate) collateral damage from the war against the PKK, but rather as state policy, as a method employed in order to win the war, was developed in Chapter 2. The argument follows from the idea that both insurgents and counter-insurgents have their particular 'environmental strategies'. The PKK, after emerging from an urban and student environment in Turkey (Ankara mainly), developed a rural-environmental insurgent strategy in Kurdistan (from which perspective the most important event was not the formal establishment of the PKK in 1978, but the so-called 'Dikmen meeting' in 1976, at which militants decided to withdraw from Ankara and establish themselves in Kurdistan). This is not to say that the PKK was a rural movement-on the contrary, it did and does have massive support in the towns and cities of the Kurdistan region in Turkey-but rather that its insurgent strategy was based on the development of military force in the countryside.

In the period 1984–1993, the PKK successfully applied the principles of prolonged guerrilla warfare. The strategy involved widespread and continuous attacks on the Turkish armed forces by guerrilla cells, attacks that were intended to cause the state military to take up defensive lines, essentially, holding positions in the larger settlements (a tactical withdrawal effectively conceding the countryside to the PKK). The guerrilla then would build up forces in the countryside, create 'liberated' areas, establish administration, and deploy conventional warfare tactics for their defense. As strength increased, the PKK intended to expand the liberated areas, call for a popular uprising and launch large scale attacks on Turkish positions. This final battle was only to be started when the Turkish positions were untenable, its armed forces demoralized and ready to for defeat. Although the PKK announced in 1993 the establishment of a provisional parliament in Botan (an area covering parts of northern Iraq and the provinces Şırnak, Hakkari, Van and Siirt) and called for a popular uprising, the final battle never took place. This was due to the shift in the Turkish military strategy, involving a change from a static-defensive to a dynamic-offensive approach, and the implementation of an environment-deprivation strategy.

Initially, the Turkish Armed Forces had played into PKK hands by taking defensive and static positions. The army garrisoned towns and larger villages, and left the smaller settlements to the mercy of the PKK, which resulted in the creation by PKK forces of a supportive environment in the smaller settlements. The army organized sporadic, daytime offensive operations in response, but when the troops got into position the guerrilla slipped away, returning after the army sweep was ended. Turkish military tactics proved ineffective and the PKK continued to hold the strategic initiative. By 1991, the Turkish Armed Forces were forced into rethinking its whole approach to the war. It transformed its strategy to one based on the 'field domination doctrine', which comprised 1) the application of the principles of a (fluid, dynamic) 'war of movement', and 2) a strategy of environment contraction and deprivation.

The application of the principles of a war of movement led to a restructuring of the Turkish army from a relatively cumbrous divisional and regimental structure, inherited from the Cold War period and intended to fight a (conventional, static) 'war of position' against a Soviet army, to a relatively flexible corps and brigade structure, aimed at more rapid response and mobility (as required to fight a war of movement). The strategy of environment contraction and deprivation introduced a painstaking—and painful—'clear and hold' strategy in the territories infiltrated by PKK guerrillas. It involved the clearing of zones, including areas that were directly PKK controlled, or partially, or else strategically important (sometimes the army took control of places where there were no PKK forces, but which were situated in PKK areas). Clearing and

holding entailed the evacuation of the civilian population without any immediate prospect of return. The destruction of the guerilla's supportive environment (the small rural settlements, providing the PKK with taxes, intelligence, food, shelter and recruits) together with the engagement in a war of movement caused severe losses to the PKK (aggravated by the fact that the PKK was preparing for conventional warfare and occasionally engaged in a war of position). It is concluded that although suspected support for the PKK may have been the reason for village evacuation between 1984 and 1991, after the implementation of the field domination doctrine the evacuation and destruction of villages became a constituent element of counter-insurgency.

The evacuation of villages has been deliberately referred to as a 'resettlement campaign'. Firstly, it comprised a planned and organized dislodgement (physical removal) of people: the evacuation and destruction of rural settlements and the forced change of habitual residence were not arbitrary, but executed in several related operations and series of actions. Secondly, the removal of villagers from rural to urban entities had the purpose of changing their residential habitat in a relatively permanent matter: (the rural component of the overall settlement structure of the land was taken out, leaving a territory defined only by urban settlements). A striking feature of the resettlement is that its organization did not take the form of a scheme, defined as an elaborate and systematic plan of action incorporating the restoration of shelter and to some extent of livelihood, something that is limited in time and scope and for the execution of which specific personnel and resources are allocated. I have introduced the term 'track' to describe the type resettlement that did emerge, defining tracked resettlement as the employment by the authorities of (multiple, delineated) routes (from rural to urban entities) along which people were forced to move (without any official support or assistance).

Following the initial move, the evacuees were left to their own devices. Relying for support on family and friends in overcrowded conditions, suddenly without income or any resource to a means of securing one, many people went to the cities, the nearest (provincial) cities or the big (metropolitan) conurbations. The decision not to scheme but to *track* resettlement thus resulted in a massive migration to cities both inside and outside the region. It is suggested here that the decision not to scheme resettlement is a rational and logical choice from a military perspective. After all, the empirical case against a military-induced, schemed resettlement is overwhelming—it has only ever been a part of

one single successful counter-insurgency campaign (that of the British in Malaya)—while the potential problems of scheming the resettlement (the concentration of aggrieved peoples, the raising of the profile of the evacuation and implicit acceptance of responsibility) were obvious.

Without reliable, confirmed statistics, it remains difficult to assess the exact dimensions of village evacuation and destruction (and the collection of independent statistical data was beyond the scope of this study). Yet both official and non-official statistics indicate that more than 3,000 rural settlements (both villages and hamlets) were evacuated and destroyed in the 1990s, most of them in the period 1991–1995. Notwithstanding government records showing the evacuations and destructions to have resulted in the displacement of about 55,000 households or 380,000 people, a figure of about a million or one-and a half is probably a likely minimum.

Meanwhile, official and unofficial surveys both reveal a very high proportion, 93 per cent, of displaced persons as indicating a desire to return to their evacuated and destroyed settlements. Actual return is very much lower, and includes those persons and households who have not returned permanently but only established shelter in the village (which is not permanently occupied or only by elderly family members). In the-currently remote-likelihood that all possible barriers against are return will be lifted, it is not to be expected that over 90 percent of the displaced population actually will return—obviously, expressing a desire and really doing it are not the same thing. Those who have succeeded in creating a new livelihood and who have become accustomed to city life will probably not go back. Some people cannot or will not be able to, because they do not have the financial resources to 'up sticks' and start again from nothing, or else they have already sold or will sell their land in the village. Others might eventually build a house on their land for use as a summer house, or their families and descendents will, and they will join the ranks of 'holiday returnees'. Return statistics in other countries where military resettlement operations have been executed (Malava, Algeria, Vietnam, Rhodesia, Mozambique) have not been reviewed here; however, the Algerian experience of a military induced (schemed) resettlement was considered (in Chapter 2), so it is perhaps appropriate to note that the information available in the case of Algeria indicates that only 25 percent of the displaced population returned.

The issue of return entered the political agenda in 1994, but its transformation into comprehensive plans took until 1999. Two of the most important plans were discussed in Chapter 3, where it is concluded that the primary concern of return plans was not to address the issue of 'return', but rather aimed at the development of a new settlement structure. The first model discussed, that of the village-towns (köy-kent), comprises a horizontal integration of small rural settlements into centers of agro-industrial growth along with a vertical integration effected by linking these entities to regional centers (district centers and provincial capitals). By means of a spatial integration a new settlement type was to emerge, something between a village and a town. The village-town model was developed at the end of the 1960s. As originally conceived, self-contained rural settlements, which had been under the supposed influence of superstition and conservatism, would become integrated into the nation-state (which would engender a new-found lovalty to the principles of Atatürk and close cooperation with the state). The model was presented as an alternative route to modernization, one that did not consider urbanization in terms of the migration of people along the rural-urban settlement axis, but in terms of developing 'rural' entities possessing urban and industrial characteristics. The village-town model was to be implemented across Turkey in the period 1999-2003, but dramatically failed as a result of political change (the fall of Prime Minister Bülent Ecevit). A loan released by the World Bank was then rejected by the new (Ak Party) government. Regardless from these developments, however, it is argued that implementation of the model in the Southeast had already become uncertain for two reasons: the opposition of the military (and OHAL provincial governors from a military background, and by the withdrawal of support (excluding the war zone from economic development aid) from the World Bank.

Evidence suggests that the military have serious reservations about the village-town as a viable model for development of the Southeast. An officer in Van, for example, concluded that village-towns were too expensive and anyway pointless given that the local population was opposed to the state. That the Turkish army would have such a view is hardly surprising. The whole policy of environmental contraction and deprivation thorough village evacuation and destruction was based on the perception of the local Kurds in their rural environments as supportive of the enemy, the 'terrorists', which of course made them the enemy by association. Why should the military seek to promote the cause of its opponent? The military did not want to put efforts into developing rural entities, and favored establishment of the population in major cities.

The reservations of the World Bank were different. International organizations had pressurized the World Bank to withhold support for village-town projects in the Southeast that were not consistent with the U.N. Guiding Principles on Internal Displacement (or might indirectly facilitate projects that were contrary to these principles), and called on the Bank instead to assist the Turkish government in designing appropriately designed and implemented return programs. Of course, the various pressure groups were probably right insofar as the Turkish state had contravened international law and the effect of their protest was to further stultify an already torpid process of village-town development and ultimately contribute to its abandonment. The reaction of the World Bank was basically to just to pull out of this potential political quagmire, exempting the war-affected areas from the project area by limiting the loan released to just those areas in Turkey that had *not* suffered from village evacuations and destruction.

The second model proposed, that of center-villages (merkez-köy), although less profound than the first in its critique of socio-cultural organization, was more radical in its rejection of a restoration of the old and dispersed settlement structure. The center-village idea was a model specifically designed for the Southeast, and took the village evacuations and destruction as its assumed starting point. Unlike the village-town approach, the concept of rehabilitation in the centre-village plan did not refer to the recovery of livelihoods of the displaced, but instead focused just on the treatment of structural disabilities in the settlement structure of the region, i.e. the small, dispersed and disarticulated settlement grid. Presented by the Southeast Anatolia Project (GAP) and the Turkish Social Sciences Association as the 'East and Southeast Anatolia Return to Village and Rehabilitation Project Sub Region Development Plan' (Doğu ve Güneydoğu Anadolu Bölgesi Köye Dönüş ve Rehabilitasyon Projesi Alt Bölge Gelişme Plani), this plan saw the evacuations of small rural settlements as an opportunity: upon this accident of a 'blank canvass', as it were, would be designed a more promising (integrated, productive) settlement structure by creating internally and externally articulated sub-regions, each with its own center-village concentrating services and thereby acting as a catalyst for social development. The region would be transformed from 'traditional' into 'modern', from inward-looking, isolated units into a vertically integrated part of contemporary Turkey.

The center-village plan proposed the implementation of twelve pilot projects, containing a total of 194 settlements (twelve center-villages and their 182 dependent villages and hamlets). Not all of these 194 settlements needed to be reconstructed, as some had not been evacuated and were already inhabited, in some cases by village guards. The evidence of this study strongly suggests that the failed implementation of the pilot projects was due to an institutional obduracy. The twelve governors in the region rejected the sub-region and center-village model, precisely because, within the sub-regions identified, it would allow for a dispersed settlement structure. At an earlier stage, the governors had proposed to the planners that the evacuated settlements be classified into those where reconstruction was appropriate because concentrated settlement of the population was viable and those where it was not. However, this suggestion was overtly rejected, as the planners considered the one-dimensional idea of population concentration unviable. for both socio-economic and cultural reasons. After this, the governors just failed to implement the proposed pilots. One conclusion we can draw from this would be that different state institutions developed their own, distinct ideas about resettlement, and these institutions were not able to communicate sufficiently well in order to develop a coherent compromise and come up with an alternative. The result-again-was deadlock

In discussing the genealogy of the key-concepts in official resettlement and return programs (village-town and center-village), the issue of resettlement policies in the Southeast is related to a historical perspective on the settlement issue in Turkey. In Chapter 4, it is argued that the center-village and village-town models were developed in the 1960s and 1970s with the objective of taking modernization to the countryside—as opposed to 'modernizing villagers' by having them come to cities, the more conventional view on modernization. This taking of modernization to the people, out of the cities and into the countryside, was thought to be contingent on the abolishment of the small settlement grid, the rural settlement structure characterized by a large number of small settlements, a high level of dispersion and a lack of junctions. In the ideology of nationalist socio-philosophy first conceived at the end of the Ottoman empire and then developed during the period of the Turkish republic, this diverse and loosely connected settlement grid is regarded as incompatible with the idea of nation-state. Unlike the loosely knit, federal-type approach of empire, the nationstate is characterized by high level of integration and uniformity. The village-town and center-village models were designed against different backgrounds, but both approached as vehicles to establish modernization by introducing a new settlement entity in the countryside and an articulated settlement structure. Interestingly, and attesting to the role of dogma in the development of state policy, we note that although the many small rural settlements and the lack of integration is ascribed to their non-modernity, it appears in fact, that the current settlement structure has actually been formed in various modern situations—that is, it is not just a historical artifact but a modern phenomenon and part of an ongoing process. The dispersed and fragmented settlement structure may have roots in historical events and processes as varied as the (suggested) centuries-old Jelali revolts and nineteenth century economic decline of empire, but it has also arisen from the more recent, essentially modern, developments—specifically, the *mühacir* influx, and generally, a more centralized military and administrative control, and improved property security and transport infrastructure. A further, contemporary cause is identified here, paradoxically perhaps: the village evacuation of the 1990s.

The center-village model is best understood against an administrative background. Administration in Turkey is strong in centers, but weak in peripheries. This distinction largely coincides with the urban-rural divide, which is a rather extreme divide: in Divarbakir, for example, there is the provincial capital (a fair-size city and the seat of the governor), thirteen district-towns (of varying sizes, the seats of the district officers), and almost two thousand villages and hamlets. The villages are formally headed by the village-chief (muhtar), who is supposed to implement the law in village affairs and act upon directives of the governor and district officer. In practice, the governor and district officer do not take much notice of village affairs (as long there is no urgent need), and the village headman does not take much notice of the law (so long as he is not forced to), particularly if village custom already provides an accepted alternative method of dealing with a problem. The administrative status of the hamlets, which outnumber villages by almost a third, is unclear. In some occasions the *multar* of a neighboring village has authority over a hamlet, but at other times a formal administration is absent, and administration takes place through customary law. In conclusion, one may say that the centralist administrative system is strong at the provincial and district level, but weak at the level of the rural settlements.

The primary objective of the center-village model was to establish firm administration over the small rural settlements. The model encompassed the identification of a particular area (in later plans called sub-region) in which the rural settlements present were to be linked up with a settlement that is appropriate (by size and location) to perform a role as service center and growth-pole. The model resembles the *nahiye*, an administrative institution introduced by the Ottoman authorities in the 19th century, and which also aimed to expand administration by establishing an administrative layer in between towns and villages. In both models (*nahiye* and center-village), the clustering of settlements is a vehicle for downscaling administration.

The village-town model, on the other hand, should be understood against a critique on the conventional spatial and economic dimension of modernization. The conventional idea of modernization holds that modernization comprises a one-way transition from rural and agricultural communities to urban and industrial society. In this view modern society is characterized by the coincidence of urbanization and industrialization (producing industrial-cities) and a flow of people from a retarded countryside (in conventional modernization theory the rural is associated with negative social images) to cultured cities (the urban is associated with positive social images). Critics of this perception, such as the nationalist and sociologist Nusret Kemal Köymen, suggest that the coincidence of urbanization and industrialization does not comprise an irreversible transition from traditional to modern society, but instead simultaneously creates both traditional and modern societies. The alternative was envisaged in the disconnection of urbanization from industrialization, with a planned and restricted transfer of these processes to the countryside. The implantation of industrial and urban modules in the countryside was supposed to develop self-contained rural formations, which were regarded as environments of 'tradition' (a euphemism for political Islam and Kurdish political activity) into environments of 'modernity' (synonymous with Turkishness). The idea of i) disconnecting urbanization and industrialization and ii) transferring urban and industrial 'components' to the countryside, creating a new type of settlement, was (at least partly) inspired by ideas of such different thinkers as Haim Halperin (who had argued it was feasible to develop villages possessing elements of the town and thought it was far more desirable to establish an industrial center in a rural setting than in an urban setting), and John Friedmann (who had argued that where urbanization and industrialization coincide villages and cities are produced as irreconcilable spatial formations, leading to spatial disintegration instead of integration). It was assumed that spatial integration would result in the multiplication of dependency relations, not only through the emergence of a more complex territorial division of labor,

but also by the development of a common cultural basis for social life. The (imagined) geographic core of Turkishness had to be reinforced by settlement policies.

In the Turkish nationalist discourse, this geographic core is traced back a thousand years to the entrance of Turks into Anatolia following military success at the Battle of Manizkert (Malazgirt Savaşı) in 1071, a victory which opened up the Anatolian heartland to the Seljuk (Selcuk) Turks and sounded the death knell for the (Greek) Byzantine Empire. At this time, the Turks were tribal by social organization, nomadic by settlement pattern and shamanic by religious culture. The establishment of the Ottoman Empire under the Osman family and conversion to Islam took another four hundred years, with Mehmed II (Fatih Sultan Mehmet) taking Constantinople in 1453 and changing it from the center of Eastern (Orthodox) Christendom to what was later to become, the Caliphate, the center of Islam (the Ummah) in the early 16th century. This is the standard fare of the history of Turkey, as taught in Turkish schools. Less well covered in the school curriculum is an explanation of the importance of religion in the initial definition of the republic, notwithstanding its secularist pillar of faith, of how, as the Ottoman Empire collapsed, the huge majority of Christians were ousted form the land and Anatolia was turned into a refuge for Muslims, mainly of Turkish ethnic origin. In Chapter 5 here, we have outlined some of ways in which the new republic was in fact defined by religion, as Muslim, or non-Christian.

As Turkish nationalism grew and developed and the 'official' history was created, another matter came to occupy the minds of Kemalist, republican thinkers. In addition to the historical construction of a geographic core identifying Turks with Anatolia (within which the religious discourse was subsumed, as well as issues of ethnicity), attention turned also to the geographic core as a material fact of culture. The nationalist Halide Edib was among the first, as early as 1918, to made a call to Turkish nationalists to direct attention to the problems in rural Anatolia, conceiving of the countryside as the national home for the Turks, and linking the issue of rural settlement to that of nation-building. Almost 20 year later, the author Yakup Kadri accused Turkish intellectuals of neglecting that same countryside, turning villages into nests of illness, both physical (Kadri paints a picture of disability and diseases) and social (the villagers support 'the enemy' and do not consider themselves to be Turks). Kadri made an impassioned appeal to Turkish nationalists to exploit the land and nourish the spirit of the people so that the

294

Turkish nation could emerge from Anatolia and arise. It was the prolific writer and rural sociologist Nusret Kemal Köymen who systematically discussed the rural settlement issue.

Köymen considered the coincidence of urbanization and industrialization (in Europe and the United States) a historical error, arguing that the coincidence of these processes had created the problem of urbanrural dichotomy and that the small agricultural settlement grid was not a remnant of the past, but the very product of modernization, just as much as the industrial metropolis. Differentiations in the spatial and economic sphere were problematic as they produced cultural differences and contributed to a disintegration of the nation. In order to prevent the negative effects of the urbanization-industrialization linkage-the production of a spatial and economic dichotomy *leads to* socio-cultural differentiation leads to disintegration of the nation-modernity was reinvented as an integrative process in the spatial realm (rural + urban = rurban), the economic realm (agriculture + industry = agrindus), and in the cultural realm (spatial integration + economic integration = cultural homogeneity). In this view, modern society and the necessary production and conservation of a single cultural identity can only take place in a territory that is essentially a uniform and undifferentiated isotropic entity (spatially rurban and economically agro-industrial). In the 1930s, settlement was invented as a policy instrument for the state to mold and create identities through the reorganization of rural space.

In the introduction to this study, we noted that in the period in modern history of transformation from Empires to nation-states, populations were resettled with the objective of bringing 'logic to the map'. Populations who were believed not to have the 'right' national identity were removed and the emptied territory was filled with a more 'appropriate' populace, one considered to have the necessary (national) characteristics. One example of such a resettlement operation was the population exchange between Greece and Turkey, involving the 'exchange' of about 1,250,000 'Greeks' (who had already fled) from Anatolia for about 400,000 'Turks' living in Greece. The period of the establishment of multiple, new nation-states (from a previous territorial conglomerate), and the transfer of populations (between the new political entities) seem to be closely linked to each other-as we have seen in the recent case of the carving-out of new nation-states from Yugoslavia, which went hand-in-hand with ethnic cleansing. However, after the establishment of such new nation-states and an initial 'cleansing', or 'purification', the primary objective of state-institutions becomes the production of a

CHAPTER SEVEN

homo-nationalis (Balibar 2002. After that, resettlement is no longer concerned with exchanges between different political territories of those who do not have the right identity for those who do, but becomes a means for constituting social life *within* the nation-state, a way of molding society by changing place-people relations (for the purposes of supervision and control and/or the production of identity). Perhaps it is as the ultimate expression of this that the state evacuates its own territory in order to take control of the land, evicting its citizens and destroying their livelihoods and their settlements. But perhaps not—for the state goes one step further if such a policy is enacted not only without regard to the well-being of the evacuees, but without even planning a future for the areas that have been cleared.

With the failure of the outlined plans and projects developed by civil institutions of state, much of the rural environment of southeastern Turkey remains in some kind of undefined limbo. The Turkish state seems to have won the war against the PKK and retaken the upper hand in the longer fight against Kurdish separatism, but only at the cost of a sterile stasis of non-settlement in the regional countryside. From this, it follows that there can be no easy resettlement either—evacuees wanting to go back will not be given an easy passage. Obstacles to return have been documented extensively by human rights organizations, but return itself has not been an object of previous study. In chapter 6, qualitative data is presented giving evidence for the kind of developments that are emerging in the slow, 'trickle' process of repopulation. These are i) *fragmentation* and *hamletization* of the settlement structure, not only in spite of, but also due to practices of the authorities, and ii) the emergence of new settlement patterns.

It has been argued that processes of *fragmentation* (the scattering or disintegration of a settlement into several settlements) and *hamletization* (the 'decline' of rural settlements from the size of villages to that of hamlets) are contingent both on practices of the authorities *and* on social relations within the settlements (both *mal-mal* relations and *mal-*land relations). In the case of İslamköy, we have seen the desire of the authorities not to reconstruct the old village, which had been composed of several dispersed quarters, but to settle the village population into one compact entity, and how this attempt to concentrate ended in fragmentation. The authorities were only able to settle the village guards in the new entity, while the civilian population pitched tents on the remains of the old village and build new houses on their old land. As a consequence, the new settlement unit did not become *the* compact settlement, but

296

simply an additional and compact quarter to the old village—with the division of populations over different quarters, the paramilitary village guards in the new quarter and civilian returnees in the old quarters, a further fragmentation occurring as a side-effect of the official policy aimed—ironically—at concentration.

In addition to this fragmentation of İslamköy, a hamletization has also occurred. There are several reasons for this. Primarily as the result of a combination of fear (of the village guards and military), lack of economic prospects (people have small plots of land and animal husbandry is not resumed since young men are afraid or not allowed to herd animals at the summer pastures), and lack of services (the reconstruction of the old village school is not allowed for by the district-officer) only a small proportion of the population has returned: before evacuation, the total number of houses in the village was about 170, giving shelter to some 1,200 people, but by 2004 only 45 households had established a house in the village (apart from the village-guards). There was also what might be termed a 'demographic fragmentation', as most of the permanent returnees turned out to be elderly people. In Mira, on the other hand, an existing process of fragmentation (caused by changing mal-land relations) was intensified by the war and resulted in the dotting of small settlement cores and hamlets all over the land possessed by the various *mal* that surrounds the village. In Beruk, meanwhile, changing mal-land relations (the sale of land) resulted in a hamletization of the village. The process of return was termed a 'counter-track', using the term *counter* both because the return is inverting the rural-urban track imposed by the military and interfering with plans to construct compact and concentrated settlements, and also because it is giving birth to a more fragmented and hamlet-type form of settlement structure.

Chapter 6 indicated that a close look at the way 'return' takes place reveals the development of a new settlement pattern. This settlement pattern may be described (by reference to such as Halperin, Friedmann as Köymen) as a rurban settlement pattern. In the cases under study, this rurban settlement pattern took two different forms. In Mira, a temporal (or temporally successive) rurban settlement pattern has developed. The returning landowners and their households did not permanently return from the city to the village, but settled in both the city and the village at different times of the year. In Islamköy, a spatially segmented settlement pattern also has emerged. Different members of the same household or family have settled in different (urban and rural) entities, with the now rural inhabitants supporting and helping to sustain the now CHAPTER SEVEN

urban inhabitants. Village return is complex phenomenon, one which appears to be causing, or at least engendering, a settlement structure and settlement pattern which is more dispersed and rurban.

In the final paragraphs of this work, the issue of resettlement will be related to these wider issues of modernity, nationalism and war.

Modernity and the production of space

A hundred and fifty years ago, Anatolia-Rumelia was the seat of a still great empire. A hundred years ago the empire was in a state of imminent collapse and Anatolia was about to be conceived as a single, enclosed territory. Fifty years ago, Turkey, now, watched from afar as its rich European cousins and would-be brothers clubbed together to form the EEC. And now Turkey knocks weakly at the EU door, a prospective second tier member, a 'developing country'. There is here a long-term reversal in political prestige perhaps unmatched in modern times. Couple this with the modernist imperative to create a country out of the ashes of an imperial state, and it is probably not surprising that nationalist currents are strong. Turkey continues to measure closely its national success in the international arena, obsessively almost. Visitors are routinely asked for their opinions of the country. Turkey's cultural achievements, at least its victories in the sporting and musical competitions of popular culture, are occasions for national celebration, each one a first for the country. On a more serious note, Turkey had its first Nobel Prize winner in 2006, a bitter-sweet triumph for the nation as the award had seemingly been sealed with statements by the winner-to-be, Orhan Pamuk, which criticized the state, or at least his country's nationalist mentality, regarding the Kurdish and Armenian issues. It would be absurd to imagine that such matters of cultural achievement, from winning football cups to gaining Nobel Prizes, are somehow apolitical. And yet this is exactly how spatial organization is often presented.

The award to Pamuk of the Nobel Prize for Literature was, naturally enough, the subject of widespread media reporting and discussion in Turkey. Much less attention was given to the Peace Prize winner(s), Muhammad Yunus (and Grameen Bank), for the development of microcredit. And yet, Yunus' contribution to the country, albeit very different, has been no less important than Pamuk's. Three years previously, in 2003, Muhammad Yunus had visited Turkey for the International Conference on Poverty Reduction through Micro-credit (İstanbul, June 9–10), and to help set up a micro-credit project. In its first year, this project lent approximately €00,000 as start-up capital for small business projects to a total of nearly 1,500 women in Diyarbakır (WES 2004). Repayment on the loan is near perfect, and the scheme is expanding to other provinces, including Van, Batman and Şanlıurfa in the Southeast (in the period prior to his Nobel award, Yunus had presented the Grameen Bank and its micro-credit system to the Turkish parliament). As the Norwegian Nobel Committee states, 'Lasting peace can not be achieved unless large population groups find ways in which to break out of poverty. Micro-credit is one such means' (Norwegian Nobel Institute 2006).²

The comparison of the Turkish Government's fin-de-millennium GAP project with Yunus' third millennium micro-credit concept could hardly be more extreme, although the final product is, one might suggest, not so dissimilar. One attempts a massive-scale overhaul of the whole ecological and economic structure of a region while the other seeks to transform communities perceived as self-contained into 'national market entrepreneurs'. Of course huge dam projects funded by big organizations (especially the World Bank) have long been a source of complaint, not to say derision. How strange, then, that it is micro-credit which is seen as something radical, and the evacuation of swathes of territory to be covered with dams for irrigation is merely economics. The same kind of willfully naïve practicality-supposedly apolitical spatial solutions to developmental challenges—is presented in other areas, and not just by the Turkish state. The Sustainable Development Department (SD) of the Food and Agriculture Organization of the United Nations (FAO) tends to take this same 'apolitical' stance, as though the efficient use of land, to be measured first and foremost by production, is somehow an overarching objective human good nullifying any other possible considerations or claims there might be (an assumption with which environmentalists routinely have to grapple). Hence, at the FAO 1999 Betinoro International Seminar in Italy focusing on 'tools to improve and to develop land administration issues in Southeast European countries', an emphasis was placed on land fragmentation, as fragmentation is seen to hinder efficient land usage. The background overview presented in the seminar report initially sets out legal problems

² Although see Özer (2004) for a critique of micro-credit in the Turkish context.

with property rights as the first area of concern (such issues addressing the Seminar theme for 1999), and then, for the second problem area, manages an amazing argumentative feat:

Another constraint towards more efficient farm units is land fragmentation which *originated with the creation of individual rights* after the fall of the communist regimes. Land fragmentation has a negative effect on agricultural development and also hampers public and private investments (e.g., infrastructure) in rural areas and the allocation of land for non-agricultural purposes (e.g., industrial and manufacturing sites). Improving land tenure arrangements would increase the chances of creating new employment opportunities and services and, in general, of *bettering the livelihoods of citizens* (italics added) (Betinoro III 2000: 3.2).

In the new, or newly, capitalist nation-states, the betterment of citizens could have been at a more advanced stage, it would appear, had it not been for the creation of individual rights! This reads like a contemporary revision of utilitarianism. Whereas John Stuart Mills had stated the 19th century aim of the greatest good for the greatest number, and John Rawls had converted this into a 20th century theory of justice that allowed for some to gain more than others as long as nobody lost anything, the 21st century version appears to have it that the individual should give up his or her rights in return for a material benefit-a political loss is worth an economic gain. In many ways this was the gamble of GAP, that economic prosperity would finally win over the Kurdish masses, into 'the people' (the Turkish nation) and away from the separatist dissenters, the ethnic nationalists. Economics is always politics. This is not necessarily disputed—but the idea that the spatial organization of territory is a matter of social and societal (and hence political) concern seems to be easily overlooked, or smudged over.

Turkey's input ('technical assistance') and representation at the Bertinoro III seminar came from the General Directorate of Rural Services, the KHGM (*Köy Hizmetleri Genel Müdürlüğü*); and a prominent position in the introduction (3.2.2) of the seminar report is given over to Turkey—the part of the introduction to the issues, moreover, that deals with fragmentation. Land fragmentation in Turkey, we learn, is a problem that continues to be difficult to tackle because of inheritance law, property laws and laws of commerce (in the rural context), along with land use policies, the absence of agricultural infrastructure, and the leasing of state land and distribution of state land to farmers (the present work suggests, of course, that government policies in the Southeast have also, directly and indirectly, resulted in fragmentation). From the

300

FAO/KHGM perspective, fragmentation is bad, because it holds back the countryside economically, developmentally. There is in this perspective a remarkable failure to recognize the place an anti-fragmentary, land 'consolidation' policy has in the *political* sphere—of how, for example, spatial organization is used for the modernistic purposes of territorial 'nationism', as in the case of Turkey. There *is* an acknowledgement in the Bertinoro III report of a human factor—'emotional aspects have to be considered' we are advised—but the reasoning, that 'Many farmers are reluctant to accept new tenure arrangements, even if this ensures an economic improvement for the rural areas', is unconvincing—another version of the neo-utilitarianism.

Explaining that Turkey had initiated its land consolidation program in the 1960s, the Bertinoro III report states that Turkey recognizes that rural development is hindered by land fragmentation, and views land consolidation is as a 'multi-purpose activity with social, economic and environmental aspects'. In this list again, the word *political* is noticeable for its absence. The political may be referenced through social, certainly, but although the word 'social' is listed first, social concerns actually receive practically no attention in the sections of the report dealing with Turkey and land fragmentation, considerably less than environmental ones and a lot less than the economic. It is true that in the more detailed presentation of the Turkish perspective (4.5), a 'decrease in the distance between farmhouse and land' is cited as a positive effect of land consolidation, but this needs to be set against another 'positive effect', that of an increase in the 'uniformity of plot shapes'. Notwithstanding some productivity benefits of plot uniformity, one cannot help but relate this approach to space to that of the isotropic modernism assumed as a function of the production of the national territory, and exemplified also by the 1930s (Arif/Dink/Ziya) geometric design plans for the model village of the modern republic.³

³ The modernist approach to space can also be seen in the division and naming of the seven regions of Turkey. Just as it is argued here that the republic's anti-Kurdish policies need to be seen in the fuller context of Turkish nationalist polices (i.e. not necessarily specified for Kurds, such as the 1934 Settlement Act), so should the expunging of the name *Kurdistan* also be appreciated in the light of the state's more generalized definition of its national territory. The division and choice of names for the regions of Turkey are geographically based, as is only to be expected given that they were determined at the 1st Geographical Congress, in 1941; in defining regions by primarily natural features (climate, topography, ecology), the territory was thus dehistoricized, made asocial and apolitical, the blank canvass of nationalist modernism.

CHAPTER SEVEN

In the present work, space has been analyzed as *fundamentally* a social (political) practice. The rational behind the military clearance of the countryside in the Southeast was social insofar as it involved the political control of the social body; and the continuing policy (or, the implementation of non-policy) maintains the asocial territorial definition. The rural Southeast, that is, is a place outside of society because it has shown itself to be beyond the control of the state, and so the state has therefore determined that the land will not be settled on (the relative importance of economic and environmental concerns here is manifest, i.e. they need not even be mentioned). 'The state' here refers to the sum total of its institutions, and it is noteworthy here how the new Ak Party government raised and addressed the Kurdish problem early in its term of office (Prime Minister Erdoğan publicly referring to, naming, it so-'Kürt sorunu'), but then it soon fell into line and has since maintained a diplomatic silence on and political distance from the issue.

We have looked at how the creation and planning of novel settlement forms has been seen as a social tool of nationalism in the countryside, both recently, related especially to the devastated Southeast, and historically, in the country as a whole. The way in which the design of rural space was to contribute to the production of a homo-nationalis, a new Turkish man has been emphasized. Diametrically opposed to the FAOtype approach, rather than keeping the subject of territorial design away from social and political concerns, nation and state building have been *defined* as spatial practices. This raises a new research agenda in which nation-building, associated with homologies and seriality, is studies as a process of horizontal integration (and appropriation) and state-building, associated with the imposition of a central power, studied as a process of vertical integration (and appropriation). The 'horizontal' project of creating homogenous space is difficult to disentangle from the 'vertical' project of building a state. At least, that is one of the conclusions to be drawn from a close reading of village-town/center-village concepts and

302

A non-dehistoricized (including ethnographically based) regional map of the country might include not only *Kurdistan*, but also *Pontus* for the (eastern) Black Sea Region, and *Eastern-Rumelia* or *Trakya* for (the European part of) the Marmara Region. Alternatively, a non-dehistoricized (essentially politically based) division might follow the Ottoman Eyalet/Vilayet system, which by the 19th century divided present-day Turkey into about fifteen regions (last reformed as late as 1918). Indeed, it is at the more local level of provinces that history continues to manifest, in irregular borders and uneven area size, although even here the naming lacks history, with every province, without even a single exception, taking the same name as its provincial capital.

the approach of knotting networks for the development and furtherance of national culture and state administration.

At the methodological level, the importance of micro-studies must be emphasized. Many studies into nationalism, also Turkish nationalism, take meta-theoretical perspectives and are biased to analysis of developments in the centers and among elites, therefore running the risk of concluding with grand abstractions. Instead, we need to focus on 'space' as a spectrum for analysis and describe the specifics of 'local' reality (Öktem 2004). Few historical or sociological micro-studies have been made on the southeast of Turkey, or northern Kurdistan (Wiessner 1997 and Öktem 2005 for example, are exceptions). This lack in microstudies is the result of two main factors: first, the political situation in the area, which has complicated field work, with sanctions for those who dare to speak out on the Kurdish issue causing scholars who were or might be interested to avoid the issue; and second, the dominance of the modernization paradigm, with its nationalist (nation-state) conception of societal transformation and disregard of 'locality'.

Considering first the political situation, researchers, not only foreign ones, have been hampered by the inaccessibility of the region and its villages resulting from what, as we have noted, is a kind of permanent state of exception. Martial Law and State of Emergency regulations have operated in the area almost continuously since 1928. The area (the Kurdistan region in Turkey) was declared a military zone forbidden to foreigners until 1965, and then administered under a rule of exception (Martial Law and State of Emergency) continuously after 1978. In the 1980s and 1990s, the area was ravaged by the war between Turkish armed forces and the PKK, in which thousands of villages were razed to the ground and large parts of the countryside turned into military zones and no-go areas. Since the State of Emergency was lifted in November 2002, field access has continued to remain limited. The inaccessibility is not only physical and geographical: decades of war have produced a lack of trust among people, sometimes even between families and neighbors-so how much more suspicion would settle upon a stranger seeking to probe into the past?

Further hampering the research necessary for compiling micro-studies has been nationalist ideology and the ethnic/cultural problem of Kurdishness, including language. Until recently, anything Kurdish—from research pamphlets and language education to street signs and traditional songs—was officially taboo, and academic researchers who braved the field faced serious repercussions. Mehmet Emin Bozarslan was sentenced to long imprisonment for his books on Kurds and the Kurdish language. But in particular, the continuous prosecution of the sociologist İsmail Beşikçi must have been a threatening example for those who dared to touch upon the Kurdish issue. Beşikçi was dismissed from university and publicly exposed as a terrorist. No other writer in Turkish history has had to face such an endless series of trials and prison sentences (Bruinessen, 2005), and the treatment of Beşikçi showed the way that would lay ahead for any other scholar who dared to speak out. Recent prosecutions under Article 301 of the (new) Turkish Penal Code for 'denigrating Turkishness' reveal the underlying situation not to have changed so much.

The second factor resulting in the lack of micro-studies is the dominance of the modernization paradigm. One cannot over estimate the effects of modernization theory in social and political sciences. Modernists from the 19th and 20th centuries—such as Wilbert Moore, Ernest Gellner, Talcott Parsons, Daniel Lerner, and Bernard Lewis—did not conceive of modernization as an open-ended process excited by radical democracy and liberation, but as a preconceived picture of nationalism and market relations, thereby turning modernity from a liberating process into an imposed condition. Locality and people were transformed into the objects of a preconceived process of social and societal transformation, and thus did not constitute research objects in themselves, much less the subjects of their own histories.

Yet there is a lot to gain from micro-studies, notably a new research agenda in which space is not evoked as simply an empty area (or as politically empty, defined on economic and environmental grounds that are apolitical, or politically neutral, or politically neutralized). Rather, the focus needs to be placed, consciously and rigorously, on space as socially constructed. Specifically, the challenge we face is one of developing and contributing to a knowledge project, a research agenda on the organization of space in the Kurdistan region in Turkey.

Modernity and the state of permanent exception

While their Iraqi Kurd neighbors seemingly inch ever closer to complete autonomy, the Turkish Kurds remain, by and large, politically disenfranchised. The threshold level of Turkey's national electoral system (10% of the national vote), effectively means that Kurds cannot be represented by pro-Kurdish political parties beyond the local level. The recent failure of the PKK suggests that secession is practically impossible in the foreseeable future, as, in all probability, is any significant

form of devolution of power from Ankara. Kurds in the Kurdistan area in Turkey do not, however, generally feel Turkish, as very quickly becomes patently clear to any outsider visiting the region. Linguistically, Kurdish still dominates, especially in the rural areas, while in the cities the football crowd stays silent during the mandatory, pre-match national anthem; the government seems-is seen-not to care when natural disaster strikes in the Southeast and people are flooded out of their homes, and a separate consciousness (separate from the official national Turkish consciousness) driven by oppressive state policies is further fuelled by contact with radical groups in Europe. A history of Kurdish rebellions is compiled to create a litany of nationalist revolt, which, while not exactly veridical (few of the rebellions were purely nationalist), is true enough. Indeed, Mustafa Kemal himself appears to have promised autonomy to the Kurds at the foundation of the republic, saying to journalists in 1923, 'The Kurds will be granted local freedom, either autonomy or something similar'-words effectively censored and only released into the public domain in 1961 after the discovery of old documents in the presidential archives by historian and cartographer, Faik Resit Unat, and which were the subject of controversy when printed in 1988 by the sole left-wing journal permitted after the military government, just as the PKK was accelerating its activities and approaching its zenith. The history is instructive here, for just two years after this promise of Mustafa Kemal's, if that is what it was, the Sheikh Said (Seyh Sait) rebellion broke out, was put down, and the then president did a complete about face. Before 1925, Mustafa Kemal is reported as saying 'Turks, Kurds, Circassians, we are all part of Islam', which, after the failed rebellion, became, 'Everyone who lives in Turkey is [part of] the Turkish nation, everyone is a Turk. Turks founded the republic' (Kocak 2006).4

⁴ Mustafa Kemal's words (transposed to modern Turkish): 'Kürtlere yerel özerklik, otonomi ya da ona benzer bir şey verilecek'; 'Türk, Kürt, Çerkez hepimiz İslam'ın unsurlarım oluşturuyoruz'; 'Türkiye'de yaşayan herkes Türk milletidir, herkes Türktür. Cumhuryet'i Türkler kurdu'. Mustafa Kemal expressed similar sentiments regarding Kurdish self-rule on other occasions during the pre-Sheikh Said period, for example when he acknowledged at a closed session of parliament in 1922 the need in the Kurdish areas for local control ('Kürtlerin oturdukları bölgelerde (...) yerel bir yönetim biçimini gerekli görüyoruz'). However, the autonomy and local control of which Mustafa Kemal spoke was actually to be granted in the constitution through local government—i.e. by virtue of Kurds forming provincial majorities—rather than any specific act of recognition by the state, which he expressly rejected on the basis that Kurds were so dispersed across the land that any such ethnic division would destroy Turkey (Kürtlük adına bir şent çizmek istesek, Türkiye'yi mahvetmek gerekir (...) Anayasamız gereğince zaten bir çeşit özerklik oluşacaltır. O halde hangi bölgenin halka Kürt ise onlar kendilerini özerk olarak yöneteceklerdir') (cited in Akyol 2006: 75).

CHAPTER SEVEN

These selected remarks of Mustafa Kemal serve to highlight the development of the position of Kurds in the new republic during its first years. Firstly, the comment on Islam appears to be a clear enough indicator of the use of religion to bind the nation, at least when it suited, as a conscious intent and not just implicit common denominator defining the new people. In this, the Kurds were included, as they had been, generally, during the conflicts and war leading to the 1923 national independence (from Ottoman and other European imperial powers). Even then, we may note, nationalism had already taken a strong hold-the name chosen for the new country, 'Turkey', was obviously exclusive. Later, however, following a succession of relatively small insurrections, the more major rebellion of Sheikh Said appears to have been the cue for the formal exclusion of Kurdishness and the use of Kurdishness as the Other to Turkishness. Mustafa Kemal had his own reasons to need an enemy 'without': an enemy 'within'. Just a year after the Sheikh Said rebellion a purge was underway following the (alleged) discovery of a plot in İzmir to assassinate Mustafa Kemal by, among others, prominent members of the Committee of Union and Progress (Olson 1989). Remarks by Mustafa Kemal on Tukishness, such as quoted above, remarks redefining the national commonality along ethnic rather than religious grounds, were a sure indicator of what was to come. The Sheikh Said rebellion and the Islamic Kurdish nationalist attack on secularism and the Turkish state was brutally crushed. The job of quieting Dersim-Tunceli was completed a dozen years later with the 1937/38 massacre, as part of the stripping of ethnic identity ('ethnocide') as the Kurdish language was outlawed and Kurds became 'mountain Turks' (van Bruinessen 1994).⁵ Mustafa Kemal's own adopted 'daughter', Sabiha Gökce, Turkey and the world's first female combat (fighter) pilot, took part in the bombing raids over Dersim (Tunceli). It was in this context that resettlement-the deportation of Kurds from and importation of non-Kurds into the Kurdistan region-was again introduced as spatial tool for the political control of the social realm specifically to deal with the 'Kurdish problem'.

Innumerable armed conflicts between state-actors and non-state actors have spread around the globe. In the context of these new wars,

 $^{^{\}scriptscriptstyle 5}$ Following the recent evacuations, the province of Tunceli now has the lowest population density in all of Turkey.

the character of resettlement has changed. In the occasion of a war between state-actors, resettlement can be organized in the form of a transfer between political entities (the reshuffling of peoples in the former Yugoslavia is a recent example). In case of war between a state-actor and a non-state actor, a forced internal resettlement acquires the rationale of environment-destruction, for example by a transfer of people from the insurgent environment to be destroyed, to an environment under state control. This is the rationale for the transfer of people from rural environments (favorable for the guerilla, tough for the state) to urban environments (favorable for the state, tough for the guerilla). The most important feature of this aspect of such 'new wars' is that the destruction of social life is part of a military strategy to defeat the enemy.⁶

Conventionally, modern political thought has conceived of armed conflict as occurring only between (the standing armies of) sovereign political entities (in modern times, between nation-states), and between state-forces and non-state actors. Only the sovereign authority (the state) could wage war and only against another sovereign power. War, in other words, was expelled from the internal social field and reserved for external conflicts between states. This (supposed) separation of war from internal politics was a fundamental goal of modern political thought. The famous claim of Carl von Clausewitz that war is the continuation of politics by other means might suggest that the two are inseparable, but in the context of his work it is clear that they are in principle different and quite separate. In the work of Clausewitz, war is one instrument at the disposal of the state, by crude analogy a weapon in its arsenal, to be used in the domain of international (inter-state) politics, albeit to only as an exception, a last resort (Hardt and Negri 2004).

Twin ideas about war thus emerge, that it is a state of exception, and something distinct from internal politics. The constitution of war

⁶ The best-known, contemporary (recent or ongoing) instances of forced internal resettlement as a tool of the state-actor utilized against the non-state actor (the nation politic against the ethnic minority, typically with environment destruction and urban against rural dimensions) include: in northwestern Asia, the Uzbeks in Turkmenistan; in southeastern Asia, the Karen in Burma-Myanmar; in Europe, the Albanians in Kosovo-Serbia; and in north Africa, the non-Baggara (Fur, Zaghawa, and Massaleit) in Darfur-Somalia. The most (in)famous historical example was probably that of the native peoples of North America.

in the domain of relations between sovereign entities is aimed at the isolation of war from political relations within society in normal circumstances. But the sting is in the tail. Modern political thought holds that in extraordinary circumstances (times of serious threat to the constitution, insurrection and revolution) the state has to have at its disposal military means to restore order-where the administration and control of the geographically determined population requires the ultimate form of the use of military means by state against its citizenry. The suspension of the rule of law by the rule of force is contradictory (the constitution and the rule of law are saved by their suspension), but this is resolved on the understanding that the period of crisis is brief-a state of exception. The appropriation by the state of the right to use violence is logically connected to the idea that relations between social actors within society are to be regulated peacefully, by politics, not through violence—but the monopoly the state has over war makes the it potentially more terrible in its effects than earlier political entities (even more so, when this monopoly is combined with the disposal of weapons of mass destruction), placing the citizenry under a cloud of threatened and extensive violence (Keane 1998).

The founding myth of the state of exception is the legend of Lucius Quinctius Cincinnatus, a farmer in ancient Rome who reluctantly accepts the role of dictator, twice. The legend tells us that Cincinnatus was plowing his field, when he learned that he had been appointed as dictator to defend Rome against an external threat (458 B.C.). Cincinnatus rose to the occasion, defeated the invaders, gave up the title of dictator sixteen days after its granting, and returned to his farm. The second time (439 B.C.) he was appointed dictator of Roman was to put down a revolt by plebeians (for full, citizen rights). This time, however, Cincinnatus did not simply return to his field. After stepping down from his position as *dictator*, he became *consul*, and actively involved himself in political matters of the city-state. The parallel with developments in Turkey is striking. The military assumed power three times (1960, 1971, and 1980), assuming for themselves an 'advisory' role, and when finally resigning from dictatorship, institutionalized in the National Security Council, imposing military supervision and control over civil authority, turning the state of exception into a rule.

The modern idea of war as a state of exception (war temporarily defined) and a state of separation (war as spatial delimited, i.e. constituted in the domain constituted by the relationships between sovereign entities and not within society itself) became undermined by innumerable armed conflicts between sovereign and non-sovereign powers. Many have tried to explain the diffusion of armed conflict within society, and Paul Richards has grouped these attempts together under three headings, viz. 'Malthusianism with Guns' (environmental scarcity causes conflict), 'barbarism' (hostilities are 'things in themselves', breaking loose if not contained) and 'greed' (war is waged for economic gain) (Richards 2005: 6–11). These approaches share with each other that they assume conflict as apolitical, in the sense of outside the political realm of the state.

Yet war and politics are difficult to disentangle. In the second half of the 20th century, partisan activities were transformed, globally, in organized projects of counter-power for the sake of state-building. Armed resistance became a constituent part of counter-power strategies. In Turkey, the strategy of the PKK was such an insurgency strategy, not concerned with taking over the state in a great moment of change, but rather aiming at a gradual development of counter-power in the creation of a counter-state. The Kurdistan Workers Party (PKK) activists were not children of Malthus, barbarians, or robbers, they were insurgents motivated to realize a political agenda-and guerrilla warfare was but one part of the development of counter-power and state building. Among the non-military methods utilized in the insurgent strategy was the development of counter-power in the political domain (in the form of a legal political party and a parliamentary strategy with the objective of realizing political change), and in the domain of civil society organizations (trade-unions, women's organizations). In other words, an insurgent strategy is not only multi-directional guerilla war (a war of movement by guerrilla cells, giving the impression of capacity to attack at any time at any place), but also multi-dimensional political struggle (comprising struggles in the domains of politics and civil society).

The 'old war' is to be identified with sieges and trenches and set-piece battles between standing armies. The 'new war' is to be identified with displacement, death squads and summary executions, giving the veneer of a disconnected multiplicity of the mindless and arbitrary, which it is not (Richards 2005: 2). Since the 'enemy' is difficult to identify (some are guerrilla at night and civilian by daytime) and difficult to localize (guerrilla units have an environment in which they move, not a place where they stay), military confrontations do not take place on a frontline. The society as a whole becomes a 'front-zone'. To destroy the insurgents, various mobile forces (special urban forces, special rural forces, death squads, paramilitaries, guerrilla-like units, intelligence units), semi-autonomous and not operating under a central command, attack where their 'intelligence' informs them, or where they just assume 'the enemy' to be, whether combatant or civilian. This is the lethal logic in the statement of Donald Rumsfeld, who argued that the new wars are 'against the unknown, the uncertain, the unseen, and the unexpected' (Rumsfeld 2002).⁷

Since guerrillas are not to be recognized by identity (changing role between combatant and non-combatant) or place (they move), a war against them cannot be won by a simple occupation of territory; and since the insurgents tend to be organized in (self-sustaining) cells, elimination of the 'central authority' (and 'chain of command') tends not to be very successful in ending insurgent activity. Ultimately, the objective of counter-insurgency almost invariably has to become one of environment-deprivation (the destruction of the environment in which the guerrilla maintains its insurgent strategy), both the physical and the social environment that supports, or is thought to support, the guerrilla. In Turkey, some expressed amazement that a state would burn its own forests, just because guerrillas can hide in them (Kemal 1995). Yet when the Turkish Armed Forces started to cut and burn forests, this did not symbolize an excess of war, but its very logic. Similarly, the destruction of the livelihood of the rural population was not collateral damage, but simply a means to an end. Depriving the rural population of its environment was intended to result in an environmental deprivation of the guerrilla. The environment of the environment was destroyed, and those under the suspicion of giving support to the guerrilla were forced to look for support in order to survive themselves.⁸

⁷ The irony in Rumsfeld's remarks is the way in which US/coalition forces tackled the insurgency in Iraq under his leadership, basically repeating most of the mistakes of military strategy made in Vietnam—not using a sufficiently large force, not taking and holding territory, and thus not making a significant attempt to prevent guerilla forces from operating within and out of relatively 'safe' environments (other than the occasional 'search and destroy' type of operation).

⁸ The opposition of urban:rural in the articulation of the state: guerilla definition of 'new war' conflict is significant here: in the Kurdish context, as stated, the PKK focused from the beginning almost on the rural environment as its power-base and ideological source (notwithstanding the fact that it was actually born in the city); but going back to the Sheikh Said rebellion even, the protagonists and their supporters came basically from the land, the countryside, and the rebellion was primarily a rural phenomenon (organized around tribes characterized as nomadic and by animal husbandry), receiving little support in the larger towns and cities, and resulting in relatively little damage to the urban centers thereafter (Olson 2004).

From this perspective, and in this context, war, the 'new war' is not a state of exemption but a modus vivendi-a way of life, that is, which allows of a form of normality to coexist with an organized violent conflict. It may be described as a situation which is not so much a case of life defined by war as war defined by life. In 'old war' the objective was to win in the minimum time—perhaps because war is terrible, destructive and an abomination to humanity, but then these are reasons not to engage in it in the first place, so perhaps just as much because war is very expensive. Indeed, maintaining armies and losing productive capacity was probably a significant contributor to economic problems during the final century of Ottoman decline. In 'new war', victory tends not to be a short-term goal, principally because this is unrealistic, on both sides (hence the repeated call by George Bush for the need for US involvement in Iraq 'for the long haul'). The pace of engagement changes. Firefights and violent incidents are more sporadic, and without set-piece battles functioning as critical junctures there are no single defining engagements, but rather a prolonged series of incidents and operations. The 'new war' thus becomes extended over time, taking pace at a slower pace more akin to that of the imperial and pre-modern conflicts of expeditions and crusades-albeit crucially different insofar as the field of operations is internal (the disputed territory is 'shared' rather than outside that of the aggressor) and unlimited (there is no necessary delineation of battleground).

The 'new war' is less a state of exception than a state of exceptional normality. What would otherwise be exceptional becomes the norm. This includes control of the administration of territories, with democratic ideals sidelined for lengthy periods of indefinite duration—such as the militaristic, autocratic Turkish OHAL regime/organizational structure that was given power in the East and Southeast for the best part of two decades. The 'new war' state of exceptional normality also involves the resettlement of people from the conflict area, and again, for undefined periods of time. Return is not stated to be impossible at some point in the future, but that future does not necessarily actually come. This only heightens the importance of the initial resettlement.

In Malaya, Vietnam, Mozambique, Algeria resettlement was (partly) organized in the form of schemes, comprising both the physical removal of people and their collective settlement at a new location. We have also argued that resettlement schemes in Turkey failed to materialize because funds were lacking and by the time implementation was considered,

most villages had already been evacuated. However, there are other reasons, directly related to properties characterizing 'new war'. It is likely that the scheming of resettlement would have produced the displaced as a distinct community (e.g. Palestinians in Lebanon or the Kurds in the Maxmur camp in Iraq, where the displaced are gathered together in camps and form communities in which the experience of displacement is reproduced and easily leads to a collective radicalization). It is likely that the scheming of resettlement would have produced such a displaced community within the territory of Turkey, thereby confronting the authorities with a number of problems (including potential opposition to their resettlement). In addition, the collective resettlement of internally displaced persons in camps or (new) settlements would have made displacement a visible and tangible phenomenon, so that denial and negation at the international level would have become more difficult. By some accounts Turkey had the second largest population of IDPs in the world at the end of the twentieth century, yet the international humanitarian community did virtually nothing on their behalf-a non-response that was not a result of governmental responsibility for (care and protection of) its displaced citizens, but contingent on their invisibility (U.S. Committee for Refugees 1999: 1).

Back to the future of modernity

Nationalism and modernity are the odd couple of the last two centuries: one parochial and exclusive, the other cosmopolitan and universal, as Joel Migdal (1997: 255) wrote almost a decade ago. The idea that modern society is a national society is present in most of work on modernity, and not only as a result of an historical contingency but also by normative judgment. Although it is difficult today to imagine modernity without nationalism, the concept of modernity is actually much older than that of nationalism. Unfortunately, nationalism usurped modernity in the course of the 19th century. Originally, modernity comprised two interrelated projects of liberation and radical democratization. The liberating content of modernity was constituted in the idea of popular sovereignty (the word sovereignty derived from the Latin supremitas or suprema potestas, meaning supreme power), which may be defined as a power that belongs to the people with no power above it-not even God. In its historical context the idea of popular sovereignty did indeed entail a liberation from theocracy (in which people

have to bow to the rule of God) and monarchy (in which people have to bow to the rule of the monarch, who was deified, more or less literally). Since every citizen is a member of the sovereignty, the citizen can acknowledge no personal subjection, as the radical democrat Thomas Paine acknowledged (Paine 1791–1792).⁹ Democracy is understood in clear and simple terms: the rule of everyone by everyone (Hardt and Negri 2004: 240). Modernity is thus defined in terms of radical democracy and citizen rights. a conceptualization which is insisted upon by thinkers such as Jürgen Habermas, Ernesto Laclau, Chantal Mouffe, Toni Negri and Michael Hardt.

During the course of the 19th and 20th centuries, with the development of industrialization and the socio-economics of capitalism, modernity lost its content of radical democracy and liberation and acquired a cultural meaning, referring to a unique people, with peculiar characteristics, distinct from other peoples.¹⁰ A vein in modern thought emerged, holding that cultural homogeneity is a requirement of the modern state, an inescapable imperative that manifests and erupts in the form of nationalism (Gellner 1983: 39). This 'national' condition of modernity is exclusive and intolerant, dictating that people who do not have the 'right' cultural characteristics have the choice between assimilation and migration, while the options of states range from assimilation to eviction and ethnic cleansing (Gellner 1997: 240). The idea that modernity is constituted in nationalism leads to a collapse of a difference in meaning between the two, resulting in modernity's usurpation by nationalism (modern society = national society).

The 'modernization theory' that emerged in the 1950s was rooted not in the tradition of modernity centered upon radical democracy and liberation but in a tradition of modernity centered upon nationalism and capitalism. Modernity was considered as the process in which social life became constituted in market relations and nation-state. The

⁹ 'The romantic and barbarous distinction of men into Kings and subjects, though it may suit the condition of courtiers, cannot that of citizens; and is exploded by the principle upon which Governments are now founded. Every citizen is a member of the Sovereignty, and, as such, can acknowledge no personal subjection' (Paine 1791–1792).

¹⁰ The 'displacement' of a 'citizen's right' by a 'cultural' discourse is constantly reproduced. In the former DDR, in 1989 the slogan 'we are *the* people' was replaced by the slogan 'we are *one* people'—the first claiming decision-making powers from the bureaucratic elite that spoke and acted in the name of the people, but the second claiming a project of national unification.

nation-state was considered as the (only) cultural-political system that was compatible with capitalist development (in opposition to the theory of historical and dialectical materialism, which determined the conditions for development towards international communism). Given the theory's strong emphasis on so-called development, it was not considered sufficient to describe the differences between underdeveloped (traditional, third world) and developed (modern, capitalist western) societies, but to give evidence for a transition of societies in a nationalist and capitalist direction (Migdal 1997: 252).

The modernists from the 19th and 20th century (as different as Wilbert Moore, Ernest Gellner, Talcott Parsons, Daniel Lerner) did not conceive of modernization as an open ended process excited by radical democracy and liberation, but as a preconceived picture of nationalism and market relations, turning modernity from a liberating process into an imposed condition. In the domain of economics, modernity was equated with the spread of market relations and division of labor. The cultural vehicle of modernization was that of the nation, and embracing nationalism was presented as a necessary condition for becoming modern, since (its proponents argued) modern man has to be competent in the idiom employed by the surrounding educational, economic, and administrative bureaucracies (Gellner 1997: 239-40). In the political sphere, modernization was thought to be characterized by an intensification of the territorial power of central, legal, administrative and political agencies (Parkin 1982). The 'Orient' (including Turkey) was considered a special case. Modernization theorists believed that the institutional conditions (strong states, bureaucracies) for modernization were present, but the cultural conditions were lacking. Therefore state elites were supposed to modernize society from above.¹¹

The post-Second World War national modernists thought that the army was the institution most suited to fulfill the task of modernization from above. The 'soldier' was considered an exemplar par excellence of the modern 'new man'. The impersonal and universalistic social relations, thought to be typical for modern society, were considered prevalent in the army (Koopmans 1978: 15–20). In addition to that, the army was thought to be equipped with the necessary means to use force against society (and impose the project modernization). The

¹¹ This 'Occidentalism' is also a source of complaint in Pamuk's (2004) review of flexibility and resilience in the economic history of the Ottoman Empire.

authoritarian state was considered a necessary stage, but only a temporary one, a state of exception. With the transition from traditional to modern political regimes, the symbols of the political center would change, and the state, legitimizing itself in a discourse of democracy, would undermine its own authoritarianism (Eisenstadt 1971). But this conceptualization of modernization turned modernity into a military project, and society the direct object of military actions. Modernization theory justified the role of the militarization of society (and to some extent prepared its ground), resulting in notions of tutelary democracy and military intervention. It created not citizens but subjects, to be nurtured and molded, and, if circumstance demanded, tortured and killed.

The forces of nationalism and militarism are difficult to contain, but to end 'new wars' there is no other option. The national and military usurpation of modernity is at the very foundation of the problem of democracy-deficit and population politics. Modernity needs to be redefined, concerned again with developing and deepening a radical democracy, the unfinished project of the 19th century. Such a project of radical democracy is anti-essentialist, that is, it breaks away from the nationalist idea of people as aggravated in a social body with a single identity and one collective will. But society is not a totality with an essential homogeneity, and the individual, no matter how much he may be 'nationalized' (socialized as homo-nationalis) can never be dissolved in 'the nation' (ultimately, his or her concreteness resists abstraction) (Laclau and Mouffe 1985). Attempts to squeeze social diversity into an imaginative and essentialist homogeneity results in views such as Gellner, who holds that in order to create homogeneity 'societies' have the two options of either assimilating or cleansing those who do not fit the ideal of the totality. It is this logic which led the former Turkish Minister of Foreign Affairs Tevfik Rüstü to argue that the Kurds are inevitably doomed and will die out, unfit for the struggle for life in competition with the more advanced Turks, who will be settled in Kurdish districts (Simsir 1975: 98).

Resistance to the nationalist state must necessarily be a resistance to nationalism, otherwise it fails, or probably fails, on two counts, one practical and the other theoretical. Firstly, a direct resistance to the state is usually doomed. The state actor has the lead role by definition, it is the party of the dominant, and should be victorious in any direct contest. It may be slow and cumbersome, but ultimately it will usually retake control—by censorship and monopolization of the media of communication in a war of symbols, and by sheer weight of brute force in a war of violence, doing whatever necessary including destroying its own territory—as seems to have happened in Turkey.

Secondly, a direct resistance to nationalism tends to itself nationalist and thus merely furthers the nationalist discourse. Indirect resistance, in a creative form of establishing alternative structures, may succeed in breaking the stranglehold of the state (and there is plenty of evidence in this type of development in the ecological and anti-globalization movements emerging from the West in particular, probably as a function (t)here of the advanced condition of nationalist modernity). An interesting corollary of direct resistance, we may note, is an inversion the logic of the nationalist dichotomy. Whereas the state is initially selfdefined as positive and thereby creates alternatives and minorities as Other, this creation of an Other necessitates the long-term objective of assimilation (of whatever is not or cannot be cleansed). Paradoxically, the resister comes to invest more in the symbolic opposition than the resisted. Again, this is a strategy likely to fail. In a conflict between the state nationalism and a minority nationalism, where a dominant nationalism and a competitor nationalism seek to define the same territory and claim the same land, the probable outcome is entirely predictable (and the occasional surprise will bring no surprises, as the vanquished becomes the victor and plays out a role reversal).¹²

In his book *Citizenship and Ethnic Conflict: Challenging the Nation-State* Haldun Gülalp makes a case for separating citizenship from nationality (Gülalp 2006), but what we probably have to do is dispose of the whole idea of the nation. Democracy cannot be based on nationalism, but must consist of a set of proposals for defining citizenship rights. The issue of creating cultural homogeneity, leading to population politics by means of resettlement, is *not* what should be crucial for a democratic organization of the social, but rather, the question of how to define citizenship, replacing a cultural understanding of citizenship by a citizenship based

¹² In the Sheikh Said rebellion: 'an incipient nationalism' was challenged 'by a strong nationalism (...) mobilized in the course of the past thirty years (...) and further energized by the war of liberation, with the power of an organized state behind it' (note the depiction of the state as aggressor—why not, if attack is the best means of defense?). Also, and more interestingly perhaps, was the appearance of what might be termed the paradox of oppositional inversion: 'The Turks also proclaimed a nationalism that was inclusive of the Kurds, however prejudicial, while Kurdish nationalism, imperatively so, was exclusive of the Turks and their nationalism. This made Turkish nationalism initially stronger ideologically than Kurdish nationalism' (Olson 2004).

on human rights.¹³ The issue of citizenship rights also urges the question of representation. In Turkey, a parliamentary system of political representation exists, but this is hampered by three processes, leading to a separation of people from administration and government. First, at the local and regional level a system of appropriated representation was created. Power is not located in elected bodies (allowing cooptation from below), but in appointed administrators (governor, district officer, facilitating imposition from above). Second, at the national level representatives are elected, but they are instructed by self-proclaimed guardians of the modernization project, i.e. the army. Third, demands of particular groups are presented as negative and dangerous for the existing order, and not allowed to be linked to a political project for (re)construction of certain areas of society. This results in exclusion from political space, as was the case with the Kurds (who became rebels because of the political system within Turkey). Therefore, a process of democratization in modern Turkey is contingent on changes at these three levels, i.e. on replacing the system of appropriated representation at the local and regional level, ending military instructed representation at the integrative level, and allowing a multiplication of political spaces (as, for example, created by actors striving for Kurdish rights) (Hardt and Negri 2004; Laclau and Mouffe 1985). The latter implies that there should be no obstacles to political parties articulating Kurdish interests or devoted to the interests of people living in the Kurdistan region.

The Turkish state legislates against perceived (internal) threats to itself, which in practice has meant Kurdish organization and organizations in Kurdistan in particular, through two Articles, 14 and 68, of the 1982 Constitution of the Republic of Turkey. Section 1 of Article 14, 'The Prohibition of Abuse of Fundamental Rights and Freedoms', and Section 4 of Article 68, 'Forming Parties, Membership and Withdrawal From Membership in a Party' state the following:

None of the rights and freedoms embodied in the Constitution shall be exercised with the aim of violating the indivisible integrity of the State with its territory and nation, of endangering the existence of the Turkish State and Republic, of destroying fundamental rights and freedoms, of placing the government of the State under the control of an individual or a group of people, or establishing the hegemony of one social class over others, or creating discrimination on the basis of language, race, religion or sect, or of

¹³ For a discussion of citizenship and nationality, see also Haldun Gülalp, Citizenship and Ethnic Conflict, 2006.

CHAPTER SEVEN

establishing by any other means a system of government based on these concepts and ideas.

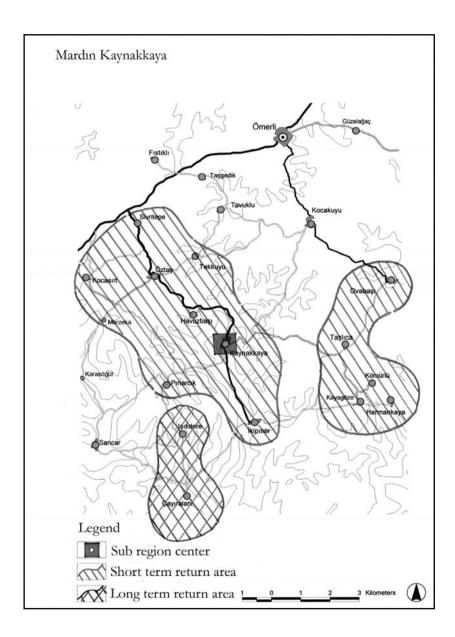
The statutes and programs, as well as the activities of political parties shall not be in conflict with the independence of the State, its indivisible integrity with its territory and nation, human rights, the principles of equality and rule of law, sovereignty of the nation, the principles of the democratic and secular republic; they shall not aim to protect or establish class or group dictatorship or dictatorship of any kind, nor shall they incite citizens to crime (italics added).

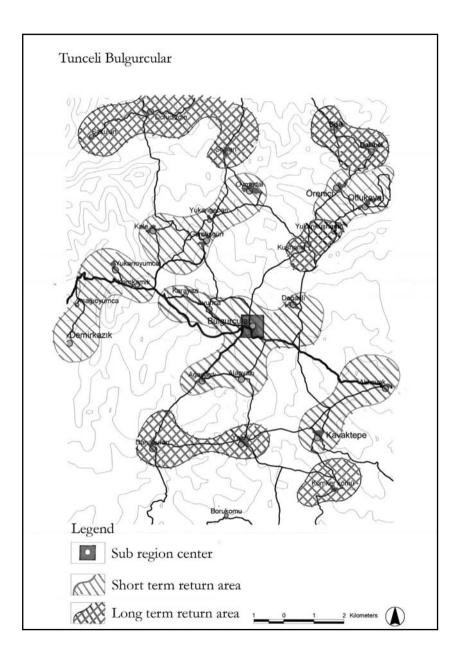
It is an odd phenomenon whereby the state legislates for its own survival. What this means, of course, is that the state gives itself the power to take measures against those who would threaten it from within while maintaining the sovereignty supposedly of the people, but now transposed through their elected representatives to the legal system, an important foundation of the structure of the modern states. In pre-modern times, an autocratic ruler would simply issue a decree or proclamation as necessary, to be enacted forthwith. In the nation-state of modernity, however, such action must be sanctified by law (essentially this is the law of treason, typically punishable by the heaviest sanctions available, including life imprisonment and execution). The circularity of this legalization of the process of power is exposed by the interpretation, execution and judgments of and regarding the legal sanction, which all fall under the jurisdiction of other offices of the state. The legal powers that the state grants itself through the legislative will inevitably be subject to manipulation, vindictiveness and paranoia, especially as the executive and enforcement agencies of the state tend to demand a wide lateral room for maneuver in fighting the 'enemies of the state' (as witness recent anti-terror legislation in the West). Part of the problem in Turkey is that the state has seen Kurdish organization and organizations in Kurdistan as threatening since at least the Sheikh Said Rebellion, and by seeking to outlaw and squash Kurdish (qua Kurdish) involvement in the political process has perversely managed to foster Kurdish nationalist consciousness and violent rebellion.

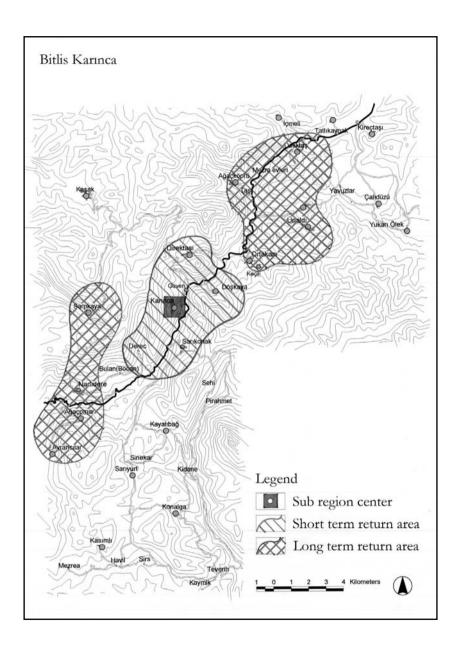
Still an important issue that remains is the issue of the role of PKK—an answer to which maybe beyond the scope of this study, but also so pressing that it is difficult to ignore. In dealing with the issue, maybe the unimaginable has to be imagined, and that is legalization of the PKK, allowing the party to participate in a democratic election process. Doubtless there will be many objections: Turkish nationalists would obviously be expected to resist such a solution fiercely, while also,

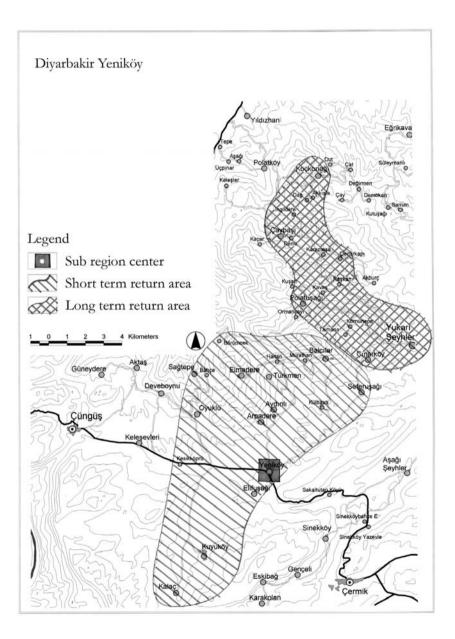
for example, numerous barriers may hinder the social rehabilitation of guerrilla fighters. But is it not more difficult to imagine a solution without the PKK? Many have thought—and still do—that the 'problems in the Southeast', as the Kurdish insurrection was euphemistically called, could be solved unilaterally by military means and a few political reforms, along with a long-term strategy of continued assimilation and economic development. The PKK is more stubborn than its opponents have wished, however, and more deeply rooted in Kurdish society than imagined. One can decide to continue this line of wishful thinking, and hope that the long-term strategy will somehow work out, or else one can take the radical step of legalization. This may be difficult, but it has better prospects than continuing the 'realistic' solution of war. It is time to unarm the 'realists' and empower the imagination. The alternative is a continuation of war and resettlement practices designed to control territories and reshape minds.

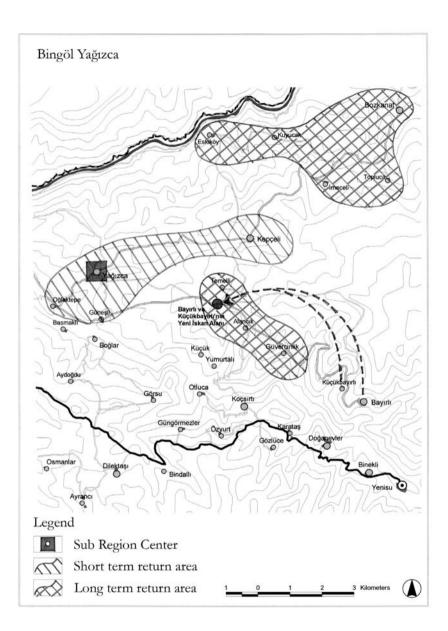
Maps of the Pilot Projects that are part of the East and Southeast Anatolia Region Village Return and Rehabilitation Project's Sub Region Development Plan (Oyan 2001a).

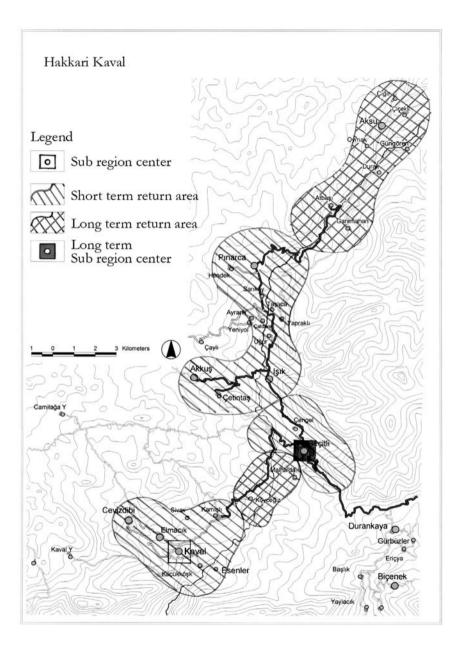


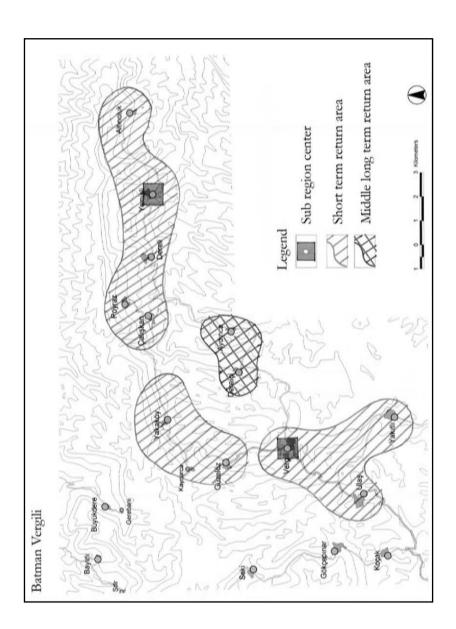


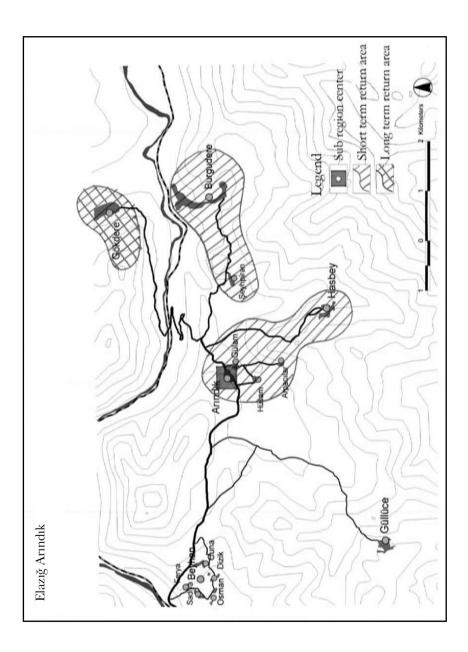


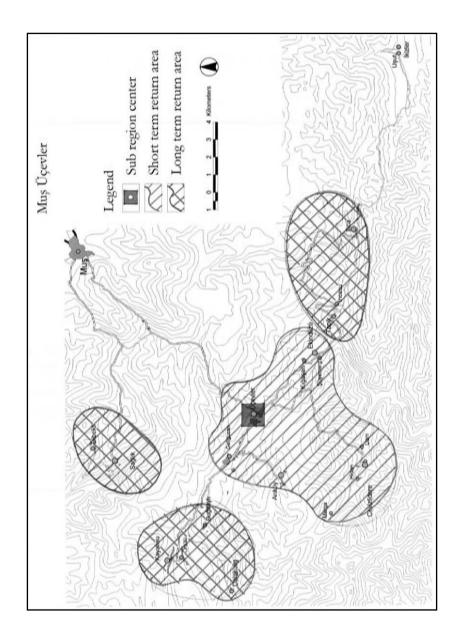






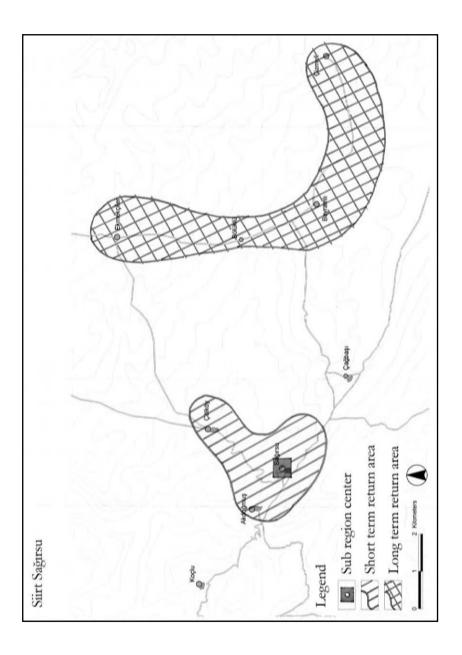


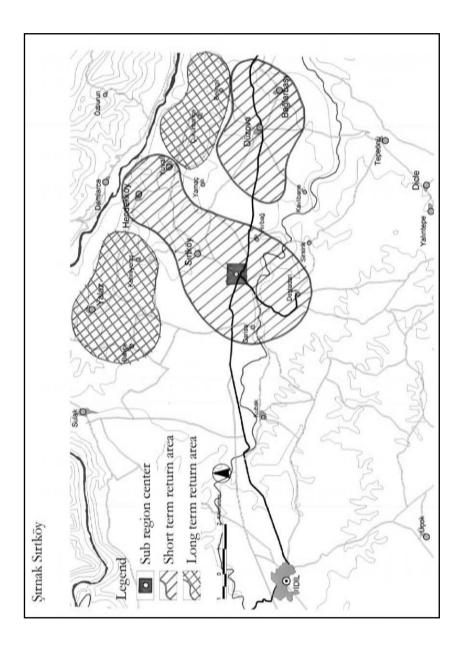




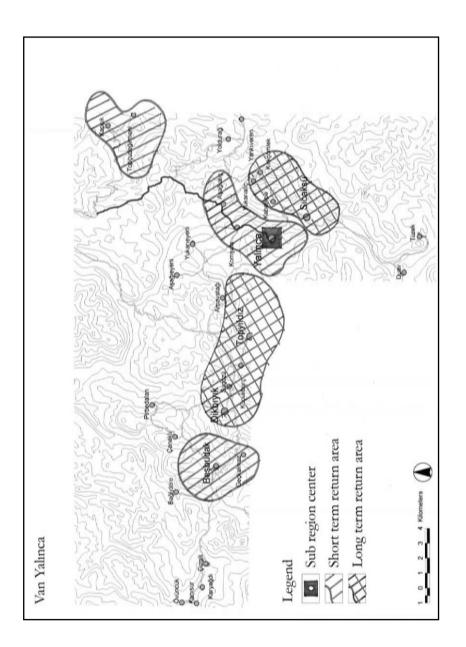
330

ANNEX





ANNEX



(Note: All internet website references accessed December 2006).

- ADB. 1998. Handbook on Resettlement, A guide to good practice. Manila: Asian Development Bank.
- Abrams, Philip. 2006. 'Notes on the difficulty of studying the state', in Aradhana Sharma and Akhil Gupta, *The Anthropology of the State, A reader*, pp. 112–30. Malden, Oxford, Victoria: Blackwell Publishing.
- Akarli, Engin Deniz. 1998. 'Particultarities of history, a response to Ronald Grigor Suny.' Armenian Forum: Vol. 1, Issue 2, pp. 53–64.
- Aker et al. (Tamer Aker, Betül Çelik, Dilek Kurban, Turgay Ünalan and Deniz Yükseker). 2005. Türkiye'de Ülke İçinde Yerinden Edilme Sorunu. Tespitler ve Çözüm Önerileri. İstanbul: TESEV.
- Akın, Cihangir. 1993. 'Güneydoğu Anadolu bölgesinde kalkınma: Güvenlik ve istihdamın temini için cazibe merkezi modeli.' *Kooperatifçilik*: 39–49. Eylül-Aralık 1993.
- Akşit, Bahattin. 1994. Population Movements in the Southeastern Anatolia Project Region. Ankara: GAP.
- Akyol, Mustafa. 2006. Kürt Sorunu Yeniden Düşünmek. İstanbul: Doğan Kitapçılık.
- al-Khalil, Samir. 1991. The Monument, Art, vulgarity and responsibility in Iraq. London: Andre Deutsch.
- Amnesty. 2004. From Paper to Practice: Making change real. Memorandum to the Turkish Prime Minister (delivered by delegation led by Irene Khan, Amnesty International Secretary-Genera, Feb. 2004). At web.amnesty.org/library/Index/ENGEUR 440012004.
- Anderson, Benedict. 1991. Imagined Communities: Reflections on the Origin and Spread of Nationalism. London & New York: Verso.
- Anderson, Perry. 1994. Zones of Engagement. London & New York: Verso.
- Anonymous. 1938a. TC Cumhuriyetin 15. Yılında Diyarbakir. Diyarbakir: Diyarbakir Matbaasi.
 - —. 1998b. Jandarma ve Genel Komuntanligin Raporu. İstanbul: Kaynak Yayinlari.
 - —. 2000. Ordu İli Mesudiye İlçesinde "Çavdar ve Yöresi Köyleri Köykent" Projesinin Uygulanabirliğine İlişkin Rapor. Mesudiye Kaymakamlığı. Feasibility Study for the implementation of a village-town model project. Prepared by the District Officer of Mesudiye.
- Anschütz, Helga. 1984. Die Syrischen Christen vom Tur Abdin. Würzburg: Augustinus Verlag.
- Ari, Kemal. 1995. Büyük Mübadele Türkiye'ye Zorunlu Göç 1923–1925. İstanbul: Tarih Vakfi Yurt Yayinlari.
- Ari, Oğuz, Ali Özgüven and Cavit Orhan Tütengil. 1976. 'Türkiye'de köykent sorunu.' Amme İdaresi Dergisi 9. Ankara.
- Arisoy, A. Zafer. 2002. Van Bölgesi Örnekleri Göre OHAL sonrası 'Köye Dönüs' Olgusunun Sosyolojik Değerlendirmesi. MSc thesis, Sosyal Bilimler Enstitüsü. Van: 100ncu Yıl Üniversitesi.
- Arslan, Rifki. 1992. Diyarbakır'da Toprakta Mülkiyet Rejimleri ve Toplumsal Değişme. Diyarbakir: Diyarbakir Tanıtma Kültür ve Yardımlaşma Vakfi.
- Aslan, Günay. 2006. *Yeni Özgur Politika*. Newspaper article. April 1, 2006. Neu Isenburg: Medya Presse, Und Werbeagentur GmbH.

- Aslan, Yaşathak. 2005. Devrimci Yol. Kavgamız Bitmeyen Sevdamız. Bir Dönem 1980–1985 Yıllari. Ankara Arayiş.
- Aydin, E. (2003). The Peculiarities of Turkish Revolutionary Ideology in the 1930s: The Ülkü version of Kemalism, 1933–1936. Political Science and Public Administration. Ankara: Bilkent University.
- Bakırczer, Guven. 2004. 'Nihal Atsız', in Milliyetçilik, vol. IV, Modern Türkiye'de Siyasi Düşünce, ed. T. Bora, pp. 352–361. İstanbul: İletişim.
- Balibar, Etienne. 2002. 'The nation form', in Etienne Balibar and Immanual Wallerstein, Race, Nation, Class, Ambigious Identities. London: Vers.
- Barkey, Henri and Graham E. Fuller. 1998. *Turkey's Kurdish Question*. Boston: Rowman & Littlefield Publishers.
- Barkey, Karen. 1994. Bandits and Bureaucrats, The Ottoman route to state centralization. Ithaca and London: Cornell University Press.
- Basa, Safak and Aziz Eksi. 2002. Mesudiye İlçesi Yedi Yöreli Köykent Gelişme Projesi. Ankara: Mesudiye Köykent Projesi Yürütme ve İzleme Bürosu.
- Başbakanlık (Office of the Prime Minister). n.d. Köye Dönüs ve Rehabilitasyon Projesi, Köye dönüş için acil uygulama programı. Unpublished report. Ankara.
- Bayrak, Mchmet. 1993. Kürtler ve Ulusal-Demokratik Mücadeleleri Üstüne. Gizli belgeler arastırmalar—notlar. Ankara, Öz-Ge.
- Becker, Howard S. 1998. Tricks of the Trade, how do think about your research while you're doing it. Chicago & London: The University Press of Chicago.
- ——. 1999. 'The Chicago School, So-called.' Qualitative Sociology 22:3–12.
- Beckett, Ian F.W. and John Pimlott, 1985. Armed Forces and Modern Counter-Insurgency, London, Sydney: Croom Helm.
- Benjamin, Walter. 1940. On the Concept of History (Theses on the Philosophy of History). Available at www.leedstrinity.ac.uk/depart/media/staff/ls/WBenjamin/CONCEPT2. html.
- Berman, Marshall. 1983. All That is Solid Melts into Air: The experience of modernity. London. Verso.
- Bese, Ertan. 2006. 'Office of Special Operations' in Almanac Turkey 2005: Security sector and democratic oversight, Cizre, Ümit (ed.). Istanbul: TESEV, and Geneva: Geneva Centre for the Democratic Control of Armed Forces.
- Beşikçi, İsmail. 1991a. Kürtlerin Mecburi İskanı. Ankara: Yurt Yayınları.
 - -. 1991b. Devletlerarası Sömürge Kürdistan. İstanbul. Alan Yayınları
- 1991c. Cumhuriyet Halk Fıkrası'nın Programı (1931) ve Kürt Sorunu: Bilim yöntemi, Türkiye'deki uygulama.
- Betinoro III. 2000. 1999 Bertinoro International Seminar. Final report. Bertinoro III. International Land Tenure School and High-Level Technical Seminar. Bologna University Residential Centre, Bertinoro, Italy. At www.fao.org/sd/LTdirect/LTforum/LTfo0017.htm.
- Beysanoğlu, Şevket. 1956. Ziya Gökalp'in İlk Yazı Hayatı, 1956, İstanbul: Diyarbakır Tanıtma Derneği. pp. 154–171.
- —. 1997. Diyarbakırlı Fikir ve Sanat Adamları. Cilt 2. Ankara: Diyarbakır Tanıtma, Kültür ve Yardımlaşma Vakfi.
- —. 2001a. Diyarbakır Tarihi, Anıtları ve kitabeleri ile Cumhuriyet Dönemi Cilt 2. Diyarbakir: Diyarbakir Büyükşehir Belediyesi Kültür ve Sanat Yayınları.
- —. 2001b. Anıtları ve kitâbeleri ile Diyarbakır tarihi, Cilt 3: Cumhuriyet dönemi. Diyarbakır: Diyarbakır Büyükşehir Belediyesi Kültür ve Sanat Yayınları.
- Bihar, Bêrî. Buwariya Hestên Lerizî. Istanbul. Avagon.
- Birsen, Gökçe. 1994. Survey on the Problem of Employment and Resettelement in Areas which are Affected by Dammed Lakes in GAP Region. Ankara. GAP.
- —. 2001b. Diyarbakır Tarihi, Anıtları ve kitabeleri ile Cumhuriyet Dönemi. Cilt 3. Diyarbakir: Diyarbakir Büyükşehir Belediyesi Kültür ve Sanat Yayınları.
- Bourdieu, Pierre. 1992. Language and Symbolic Power. Cambridge: Polity Press.

- Bozarslan, Hamit. 1996. 'The Kurdish nationalist movement', in *The Kurdish Nationalist Movement in the 1990s, its impact on Turkey and the Middle East*, edited by R. Olson, pp. 135–153. Kentucky: The University Press of Kentucky.
 - —. 2004. Violence in the Middle East. From political struggle to self-sacrifice. Princeton: Markus Wiener Publishers.
- Bozarslan, M. Emin. 2002. Doğu'nun Sorunları. İstanbul-Diyarbakir: Avesta.
- Bozdoğan, Sibel. 2001. Modernism and Nation Building, Turkish architectural cCulture in the early republic. Seattle and London: University of Washington Press.
- Bozdoğan, Sibel and Reşat Kasaba (eds.). 1997. Rethinking Modernity and National Identity in Turkey. Seattle and London: University of Washington Press.
- Bruinessen, Martin van. 1978. Agha, Shaikh and State, On the social and political organisation of Kurdistan. Ph.D. thesis, Social Sciences Department. Utrecht: Rijksuniversiteit Utrecht.
 - —. 1988a. 'The Ottoman conquest of Diyarbakir and the administrive organization of the province in the 16th and 17th centuries', in *Evliya Çelebi in Diyarbekir*, M. van Bruinessen and H.B. (eds.), pp. 3–35. Leiden, New York, Copenhagen, Koln: E.J. Brill.
 - —. 1988b. 'The Population of Diyarbekir: Ethnic composition and other demographic data', in *Evliya Çelebi in Diyarbekir*, M. van Bruinessen and H. Boeschoten (eds.). pp. 29–35. Leiden, New York, Copenhagen, Koln: E.J. Brill.
 - . 1994. 'Genocide in Kurdistan? The suppression of the Dersim rebellion in Turkey (1937–38) and the chemical war against the Iraqi Kurds (1988)', in *Conceptual and Historical Dimensions of Genocide*, Andreopoulos, George J. (ed.). University of Pennsylvania Press. At www.let.uu.nl/~martin.vanbruinessen/personal/publications/ Dersim.pdf.
 - —. 1996. 'Kurds, Turks and the Alevi revival', in *Middle East Reports # 200 (Summer 1996)*, pp.7–10. At www.let.uu.nl/~Martin.vanBruinessen/personal/publications/ Alevi_revival.htm#_ftn1.
 - —. 1997. 'Race, culture, nation, and identity politics in Turkey: Some comments.' Paper presented at the *Mica Ertegun Annual Turkish Studies Workshop on Continuity and Change: Shifting State Ideologies from Late Ottoman to Early Republican Turkey, 1890–1930.* Princeton University, Department of Near Eastern Studies.
- —. 2003. 'Kurds, States and Tribes' in Tribes and Power: nationalism and ethnicity in the Middle East, Faleh A. Jabar and Hosham Dawod (eds.), pp. 165–83. London: Saqi.
- Bruinessen, Martin van and Hendrik Boeschoten (eds.). 1988. Evliya Çelebi in Diyarbekir. Leiden, New York, Copenhagen, Koln: E.J. Brill.
- Bulguç, Hülagü. 1976. Kırsal Kalkınmanın Mekân Organizasyonu Elemanı olarak Köykent Sorununa Makro Yaklaşım. MSc thesis. Ankara: Ankara University.
- Bulut, Mustafa (2001). Yabancı Kaynaklara Göre Diyarbakir Vilayetinde Sosyo Ekonomik Yapı 1870–1900. PhD thesis, Sosyal Bilimler Enstitüsü. İstanbul. Marmara Üniversitesi.
- CEC. 2004. 2004 Regular Report on Turkey's Progress Towards Accession. Brussels: Commission of the European Communities. At www.foreigntrade.gov.tr/AB/SonGelismeler/ ilerleme%20raporu/rr_tr_2004_en.pdf.
- Cernca, Michael M. and Christopher McDowell. 2000. Risks and Reconstruction, Experiences of resettlers and refugees. Washington DC: The World Bank.
- Chaliand, Gérard. 1993. A People Without a Country. The Kurds and Kurdistan. London: Zed.
- Chambers, Robert. 1969. Settlement Schemes in Tropical Africa. London: Routledge.
- Chayanov, A.V. 1966. The Theory of Peasant Economy. Madison, Wisconsin: University of Wisconsin Press.
- CHP. 1973. Ak Günler. Ankara: CHP.
- ——. 1976. Cumhuriyet Halk Partisi Programi. Ankara: CHP.
- Cohen, Saul and Nurit Kliot. 1992. 'Place names in Israel's ideological struggle over the Administered Territories'. Annals of the Association of American Geographers 82: 653–680.

- Connor, Walker. 1994. 'Terminological Chaos: A nation is a nation, is a state, is an ethnic group, is a....' in *Ethnonationalism: The quest for understanding*, W. Connor, pp. 377–400. New Jersey: Princeton University Press.
- Çelik, Ayşe Betul. 2005. ''I Miss My Village'': Forced Kurdish migrants in İstanbul and their representation in associations', *New Perspectives on Turkey.* Issue 32, pp. 137–163.
- Çelik, Ayşe Betul, Kurban, Dilek and Yükşeker, Deniz. 2006. Overcoming the Legacy of Distrust: Towards reconciliation bewteen the state and the displaced. Geneva, İstanbul: Norwegian Reugee Council, TESEV.
- Çelik, Serdar. 1994. Turkey's killing machine: The contra-gueririlla force. in: Kurdistan Report. No. 17, February-March 1994.
- Dadrian Vahakn N. 1993. 'The role of the special organization in the Armenian genocide during the First World War', in *Minorities in Wartime: National and Racial Groupings in Europe, North America and Australia in Two World Wars*, Panikos Panayi (ed.), pp. 58–63. Oxford: Berg.
- Dadrian Vahakn N. 1999 The Key Elements in the Turkish Denial of the Armenian Genocide: A case study of distortion and falsification. Cambridge, MA and Toronto: Zoryan Institute. 2005a. History of the Armenian Genocide: Ethnic conflict from the Balkans to Anatolia to

the Caucasus. Providence/Oxford: Berghahn Books.

- 2005b. Dr. Vahakn Dadrian responds to Guenther Lewy. Armenian Genocide internet website. At www.armeniangenocide.com/forum/showthread.php?t=1079.
- Dağ, Sıtkı. 2006. Return to Village and Rehabilitation Project, PowerPoint Presentation. Ankara: T.R. Ministry of Internal Affairs, Strategy Development Board.
- Dalley, Stephany. 2000. Myths from Mesopotamie, Creation, the Flood, Gilgamesh and others. Oxford: Oxford University Press.
- Değer, M. Emin. 1977. CIA, Kontrgerilla ve Türkiye. Ankara: 1977.
- Deringil, Selim. 1998. 'In search of a way forward: A response to Ronald Grigor Suny'. Armenian Forum, Summer 1998, pp. 69–71. Princeton, New Yersey.
- DHKC. 1997. Turkey: The Susuluk Accident. Amsterdam: DHKC Informationbureau, Article 3743. At www.hartford-hwp.com/archives/51/289.html.
- DÍE. 1997. Nüfüs (Bölgeler Ítibariyle). Ankara: T.C.Başbakanklık Devlet İstatistik Enstitüsü. At www.consensus.com.tr/docs/Population%20According% 20to%20Regions. html.
- ——. 2000. Genel Nüfus Sayımı. Ankara: T.C.Başbakanklık Devlet İstatistik Enstitüsü.
- Diyarbakir Salnameleri. 1999. 4. cilt. 1286–1323 (1869–1905). Diyarbakir: Diyarbakir Büyükşehir Belediyesi Yayınları.
- Doğanay, Filiz. 1993. Merkez Köyler. Ankara: Devlet Planlama Teskilati.
- 1996. Türkiye'ye Göçmen Olarak Gelenlerin Yerleşimi. Ankara: Devlet Planlama Teşkilatı.
- Donnell, John C. 1970. 'Expanding political participation: the long haul from Villagism to Nationalism'. Asian Survey 10: 688–704.
- Douglas, Mary. 1986. How Institutions Think. Syracus: Syracuse University Press.
- ——. 1989. .Mary Douglas in conversation with Michael Phillips. Transcript at www. well.com/user/mp/t5.html.
- DPT. 2000. *Intisas Raporu 2000*. Ankara: Devlet Planlama Teskilati.
- Duguid, Steven. 1973. 'The Politics of Unity: Hamidian Policy in Eastern Anatolia'. Middle Eastern Studies 9: 139–155.
- Dunn, Peter M. 1985. 'The American Army: the Vietnam War, 1965–1973', in Armed Forces and Modern Counter-Insurgency, Beckett, Ian F. W. and J. Pimlott (eds.), pp. 7–111. London, Sydney: Croom Helm.
- Durkheim, Emile and Marcel Mauss. 1998. 'Between sociology and antopology I, Notes on the notion of civilization (1913)', in *Classical Readings in Culture and Civilization*, J. Rundell and S. Mennell (eds.), pp. 151–154. London, New York: Routledge.

Dülger, İlhan. 1984. Merkez Köylerde bulunan hizmetler. Ankara: Devlet Planlama Teşkilatı.

- Dündar, Fuat. 2001. Ittihat ve Terakki'nin Müslümanları İskan Politikası (1913–1918). İstanbul: İletişim.
- Ecevit, Bülent. 1993. Mithat Paşa ve Türk Ekonomisinin Tarihsel Süreci. Ankara: DSP.
- EHCR. 1998. 'Case of Selçuk & Asker v. Turkey.' European Court of Human Rights, Case No. 12/1997/796/998–999. At www.worldlii.org/eu/cases/ECHR/1998/36. html.
- Eisenstadt, Shmuel Noah. 1971. Political Sociology: A reader. New York: Basic Books
- Eisenstat, Howard. 2006. 'Metaphors of race and discourse of nation: Ractial theory and state nationalism in the first decades of the Turkish republic', in *Race and Nation: Ethnic Systems in the Modern World*, Paul Spickard. New York: Routledge.
- Eksi, Aziz. 2001. Köy-Kent Yaklaşımı ve Mesudiye Örneği. Unpublished Report. Ankara: Mesudiyeliler Derneği.
- Elden, Stuart. 2004. 'Between Marx and Heidegger: politics, philosophy and Lefebvre's the production of space.' Antipode: A Radical Journal of Geography 36: 86–105.
- Erickson, Edward J. 2006. 'Armenian massacres: New records undercut old blame. Reexamining history.' *The Middle East Quarterly*, Summer 2006, XIII.3. At www. meforum.org/article/991.
- Erpolat, Mehmet Salih. 2004. 'Cizye defterlerinin sosyal ve iktisadi tarih araştırmaları açısından önemi: Diyarbakir örneği.' Sosyal Bilimler Araştırma Dergisi 2: 189–204.
- Ertan, Temuçin Faik. 1994. Kadrocular ve Kadro Hareketi. Ankara; T.C. Kültür Bakanlığı.
- Eurlings, Camiele. 2006. Draft Report on Turkey' Progress towards Accession. The Hague: European Parliament Committee on Foreign Affairs. At www.euractiv.com/29/ images/Berichtsentwurfber_Tuerkei_EN_tcm29–156249.pdf.
- Faulks, Keith. 1999. Political Sociology, A critical intriduction. Edinburgh: Edinburgh University Press.
- Foucault, Michel. 1977. Discipline and Punish: The birth of the prison. London: Penguin. —. 1978. The Birth of the Clinic: An archeology of medical perception. New York. Vintage Books.

— 2006. 'Governmentality', in *The Anthropology of the State. A reader*. Aradhana Sharma and Akhil Gupta (eds.). Malden, Oxford, Victoria: Blackwell Publishing.

- Friedmann, John. 1973. Urbanization, Planning, and National Development. Beverly Hills & London: Sage.
 - -----. 1988. Life Space and Economic Space. Transaction Books: Brunswick.
- —. 1996. 'Modular cities: Beyond the rural-urban divide.' Environment and Urbanization 8: 129–131.
- Frödin, John. 1944. 'Neuere Kulturgeographische Wandlungen in der Ostlichen Turkei.' Zeitschrift der Gesellschaft für Erdkunde zu Berlin 1: 1–20.
- GAP. 2000. Köye Dönüs ve Rehabilitasyon Projesi. Ankara: GAP Bölge Kalkınma İdaresi (BKI).
- Gellner, Ernest. 1964. *Thought and Change*. London and Chicago: Weidenfeld and Nicolson and University of Chicago Press.
- -----. 1983. Nations and Nationalism. Oxford: Basil Blackwell.
- —. 1997. 'The Turkish option in comparative perspective.' in *Rethinking Modernity* and National Identity in Turkey, S. Bozdogan and R. Kasaba (eds.). Seattle and London: University of Washington Press.
- Geray, Cevat. 1977. 'Türkiye'de kirsal yerleşme düzeni ve köykent yaklasimi.' Ankara Üniversitesi Sosyal Bilimler Fakultesi Dergisi 29: 45-67.
- GlobalSecurity.org. 2005. Intelligence—Jandarma. GlobalSecurity internet website. At www.globalsecurity.org/intell/world/turkey/jandarma.htm.
- Göç Der. 2003. 'Zorunlu göç sorunu 2003 yilinda da devam etti.' *Göç-Der Haber Bülteni* 5:24. Ankara Göç Edenler Sosyal Yardimlaşma ve Kültür Derneği.

Gökalp, Ziya. 1922 (1992). 'Millet Nedir?', in *Küçük Mecmua*, Sayı 28, 25 Aralık 1923, pp. 1–6; in Gökalp, Ziya, 1992.

—. 1923 (1992). 'Şehir Medeniyeti, Köy Medeniyeti'. in: *Küçük Mecmua*, Sayı 30, 10 ocak 1923, pp. 4–7; in Gökalp, Ziya, 1992.

—. 1959. *Turkish Nationalism and Western Civilization*. N. Berkes (trans.). New York: Columbia University Press.

–. 1992. Kürt Esîretler Hakkında Sosyolojik Tetkikler. İstanbul: Sosyal Yayınları.

—. 2004. Türkleşmek İslâmlaşmak Muasırlaşmak. İstanbul: Bordo Siyah Yayınevi.

- Göksel, Ali Nüzhet. 1955. Ziya Gökalp Hakkında Makale ve On Fikkra. Ankara: Yenilik Basımevi.
- Göksel, Senihe. 1956. 'Annem Vecihe Ziya Gökalp', in Ziya Gökalp ve Acılan Ziya Gökalp Muzesi. İstanbul: Diyarbakir Tanıtma Derneği.
- Greenbauw, Thomas L. 1998. The Handbook for Focus Group Research. London and New Delhi: Sage.
- Greenfield, Liah. 1992. Nationalism: Five roads to modernity. Cambridge and London: Harvard University Press.
- Gülalp, Haldun. 2006. Citizenship and Ethnic Conflict: Challenging the nation-state. London. Routledge.
- Günaydin, Gökhan. 2001. 'Köy-Kentler: Başbakanın 30 Yıllık Rüyası.' Kamu Yönetimi Dünyası Dergisi 2.

Güven, Sami. 1974. 'Köykent Sorunu.' Amme İdaresi Dergisi 7: 115-145. Ankara.

- —. 1977. 'The "village-town approach".' *Turkish Public Administration Annual* 4: 111–156. Ankara.
- Güzelsu, Kutlu. 1983a. Türkiye'de Koy Kalkinmasi ve Kentleşme ve Kent Sorunları. Ankara: Devlet Planlama Teskilatı.

—. 1983b. Türkiye'de Koy Kalkinmasi ve Kentleşme ve Kent Sorunları. İstanbul.

Halman, Talat S. 2006. An Overview of Turkish Literature. Ankara: The Ministry of Culture and Tourism of the Republic of Turkey. At ccwf.cc.utexas.edu/~tusa/turkishliterature.pdf. (Also The Turkish Muse. Views & Reviews. 1960s-1990s. Introduction. Halman, Talat S. & Warner, Jayne L. Syracuse: Syracuse University Press.)

- Halperin, Haim. 1963. Agrindus, Integration of Agriculture and Industries. London: Routledge and Kegan Paul.
- ——. 1965. Agrindus. Tarım ve Endüstrinin Birleşimi, İktisadı Kalkınmanın Ziraî Cephesi. İstanbul.
- Halperin, Morton. 1974. Bureaucratic Politics and Foreign Policy. Washington D.C.: The Brookings Institution.
- Hanioğlu, M. Şükrü. 2001. Preparations for a Revolution. The Young Turks 1902–1908. Oxford: Oxford University Press.
- Hardt, Michael and Negri, Antoni. 2004. Multitude, War and Democracy in the Age of Empire. New York: Penguin Press.
- Harvey, David. 1989. The Condition of Post-Modernity: An equiry into the origins of cultural change. Oxford: Basil Blackwell.
- Heper, M. 1992. 'The strong state as a problem for the consolidation of democracy, Turkey and Germany compared.' *Comparative Political Studies* 25: 169–194.
- Hersant, Jeanne and Toumarkine, Alexandre. 2005. 'Hometown organisations in Turkey: An overview.' *European Journal of Turkish Studies*, Thematic Issue N° 2, Hometown Organisations in Turkey.
- Hobsbawm, Eric and Rude, George. 1969. Captain Swing. London: Lawrence and Wishart.
- Hobsbawn, Eric. 1990. Nations and Nationalism Since 1780. Cambridge, New York: Cambridge University Press.
- Horvath, Béla. 1997. Anadolu 1913. İstanbul: Tarih Vakfi Yurt Yayinlari.
- Howard, Douglas A. 2001. Genre and Myth in the Ottoman Advice for Kings Literature. Paper presented at 'Christian Scholarship... for What?' Conference, Calvin College, MI,

USA, September 27–29, 2001. At www.calvin.edu/scs/2001/conferences/125conf/papers/howard.htm#16f.

- Howard, Ebenezer, 1946 (1902). Garden Cities of To-Morrow (London). F.J. Osborn (ed.). London: Faber and Faber
- HRW. 1995. Weapons Transfer and Violations of the Laws of War in Turkey: Washington D.C.: Human Rights Watch. At www.hrw.org/reports/1995/Turkey.htm.
- —. 2002. Displaced and Disregarded, Turkey's failling village return program. Washington D.C.: Human Rights Watch. At http://hrw.org/reports/2002/turkey/Turkey1002.pdf.
- —. 2005. Still critical.' Prospects in 2005 for Internally Displaced Kurds in Turkey. Washington D.C.: Human Rights Watch. At www.hrw.org/reports/2005/turkey0305/ turkey0305text.pdf.
- 2006. Unjust, Restrictive, and Inconsistent: The Impact of Turkey's Compensation Law with Respect to Internally Displaced People. Washington D.C.: Human Rights Watch. At: http://hrw.org/backgrounder/eca/turkey1206/turkey1206web.pdf
- Hüseyin, Özgür. 2002. 'Türkiye'de küçük belediyelerin sorunları ve çözüm önerileri.' in *Türkiye'de Yerel Yönetimler*, Parlak, Bekir and Özgür, Hüseyin (eds.), pp. 285–330. Ankara: Alfa.
- Hütteroth, Wolf-Dieter. 1974. 'Land division and settlement in inner Anatolia.' In *Turkey Geographic and Social Perspectives*, Benedict, E.T. Peter and Mansur, Fatma (eds), pp. 19–47. Leiden: Brill.
- IDP Project. 2002. State of Emergency in South-Eastern Turkey: Severe restriction of human rights (1987–2002). At www.db.idpproject.org/Sites/IdpProjectDb/idpSurvey.nsf/wView-Countries/C83408C31E777922C1256AB20036ECAE.
- IHD. 2001. Regular Reports. Annual balance sheets of human rights violations. Insan Hakları Derneği (Human Rights Association internet website. At www.ihd.org.tr/eindex. html.
- IISS. 2005. *Military Balance, Turkey country report*, 05–04–2005 update. London: The International Institute for Strategic Studies.
- Imber, Colin. 2002. The Ottoman Empire. New York: Palgrave Macmilan.
- İdikurt, Hassan. 1995. Geçmişten Günümüze kadar Viranşehir, Viranşehir: self-published.
- İlhan, Mehdi. 1981. 'Some notes on the settlement and population of the Sancak of Amid according to the 1518 Ottoman Cadastral sruvey.' *Tarih Araştırmaları Dergisi* 14: 415–36. Ankara.
- —. 1994. 'XVI Yüzyılın ilk yarısında Diyarbakir Şehrinin nüfusu ve vakıfları: 1518 ve 1540 tarihli tapu tahrir defterlerinden notlar.' *Tarih Araştırmaları Dergisi 1992–1994* 16: 45–110. Ankara.
- Jongerden, Joost. 2006. Settlement Wars. An historical analysis of displacement and return in the Kurdistan region of Turkey at the turn of the 21st century. Ph.D. thesis. Wageningen, NL: Wageningen University.

Kahraman, Ahmet. 2003. Kürt İsyanları. İstanbul: Evrensel Yayınları.

- Kansu, Aykut. 1997. *The Revolution of 1908 in Turkey*. London, New York, Köln: Brill. Kara Amid. 1909. 'Memleketimizce çok acı bir kayıp ve büyük bir üzüntü' (modern
- Turkish translation of 'Memleketimizce Bir Diya-i Elim ve Teessüf-ü Azim'), in *Amid-i Sevde (Kara Amid) Gazetesi*, 3. sayı, Mart 1909: 39. Diyarbakır.
- Kara Amid Dergisi. 1956. *Ziya Gökalp Müzesi'ndeki Eşya ve Sergiler*. Kara Amid.1. yıl, 1. sayı. Diyarbakir.
- Karaosmanoğlu, Yakup Kadri. 2004 (1934). Yaban. İstanbul: İletişim.
- Karaömerlioğlu, M. Asim. 1998. 'The Village Institutes Experience in Turkey.' British Journal of Middle Eastern Studies. Vol. 25. Issue 1: pp. 47–73.
- —. 2002. 'The peasants in early Turkish literature.' *East European Quarterly*, Vol. 36, Issue 2.
- Karpat, Kemal H. 1985. Ottoman Populations 1830–1914, Demographic and social characteristics. Wisconsin: The University of Wisconsin Press.
- Kasaba, Reşat. 1997. 'Kemalist Certainties and Modern Ambiguities', in Rethinking

Modernity and National Identity in Turkey. Bozdoğan, Sibel and Kasaba, Reşat (eds.). Seattle and London: University of Washington Press.

- Keane, John. 1998. Civil Society, Old images, new visions. Cambridge: Polity Press.
- Kemal, Yasar. 1995. 'Campaign Of Lies.' At http://kurdistan.org/Articles/kemal1. html.
- Kevorkian, Raymond H. and Paul B. Paboudjian. 1992. Les Armeniens dans l'Empire Ottoman. Paris: ARHIS.
- Keyder, Çağlar. 1979–1980. 'Cumhuriyetin ilk yıllarında Türk tüccarinin milli'leşmesi.' ODTÜ Gelişme Dergisi: 239–255.
- KHRP. 2002. Internally Displaced Persons: The Kurds in Turkey. London: Kurdish Human Rights Project. (Ülke içinde göç ettirilen insanlar: Türkiye'deki kürtler. Bir KİHP raporu—Haziran 2002.) At www.khrp.org/documents/turkish/ulkeincinde.pdf.)
- Kiran, Eyüp. 2003. Kürt Milan Esîret Konfederasyonu, Ekolojik, toplumsal ve siyasal bir inceleme. İstanbul: Elma.
- Knudsen, Bertil Videt. 2005. The Role of the Military in Public Affairs. Copenhagen: Copenhagen University, Department of Political Science. At www.videt.dk/miliduty.pdf.
- Kocher, M. 2004. Human Ecology and Civil War. PhD thesis in political sciences. University of Chicago.
- Koçak, Cemil. 2003. Umumi Müfettişlikler (1927–1952). İstanbul: İletişim.
- 2006. Kürtlere Özerklik Verileceti. Newspaper interview, Radikal 13/11/2006. İstanbul: Doğan Medya Grubu.
- Koçtürk, Osman Nuri. 1966. Beslenme ve Yeni Sömürgecilik. İstanbul: Türkiye Milli Gençlik Teşkilatı.
- ——, 1967. Türkiye'nin Kalkınmasında Tarım ve Sanayi. Yeni bir düzen agrindus. İstanbul: Kulüb Yayınları.
- Koehl, Robert L. 1953. 'The Politics of Resettlement.' *The Western Political Quarterly* 6: 231–242.
- Koivunen, Kristiina. 2002. The Invisible War in North Kurdistan. Heslinki.
- Kolkut, Toga. 2006. 'State of Emergency' Not a Solution. Bianet, Report at Online Communication Network internet website. At www.bianet.org/2006/11/01_eng/ index_eng.htm. (OHAL Değil, Ekonomik Pozitif Ayrımcılık Gerek. At www.bianet.org/ 2006/07/18/82382.htm.)
- Koopmans, Ruud. 1978. The Limits of Modernisation, Turkey. Phd thesis. Amsterdam: Instituut voor Toegepaste Sociologie.
- Korkut, Selver. 1987. Toplulaştırılmış Köy Uygulaması (Dağınık yerleşim birimlerinin toplulaştırılması). Unpublished note. 15–01–1987. Ankara: DPT.
- Kökdemir, Naci. 1952. Eski ve Yeni Toprak, İnsan Hükümleri ve Uygulama Klavuzu. Ankara: Yeni Matbaa.
- Köymen, Nusret Kemal. 1934. 'Soy düzeni.' Ülkü. 4: 302-303.
- —. 1934. Köycülük ve Halkçilik. İstanbul. Tarik Edip ve S. Kütüphanesi.
- ——. 1935. 'Köycülük Programına Giriş.' Ülkü. Vol. 5, Issue 26 (Nisan 1935): 132–141.
- 1936. 'Sanayıleşmemiz üzerine düşünceler.' Ülku. Vol. 7, Issue 37 (Mart 1936): 17–27.
- ——. 1937. Village, the Unit of Societal Organization. Master's thesis. Wisconsin: Wisconsin University.
- —. 1940a. 'Agrindüstri.' *Ziraat Dergisi*. Vol. 1, Issue 4–5. (Nisan-Mayis 1940): 58–59.
- -----. 1940b. 'Köyde Fabrika.' İktisidadı Yürüyüş. Issue 8 (Haziran 1934): 8.
- 1940c. 'Köy Sosyolojisi. Ziraat-Sanayi-Köy-Şehiri.' Ziraat Dergist. Vol. 1, Issue 1 (Ocak 1940): 9–10.
- ——. 1939a. 'Düşünceler.' Ülkü. Vol. 13 (Mart 1939): 29.
- —. 1939b. Türk Köyünü Yükseltme Çareleri. Ankara: Çankaya Matbaası.
- 1939c. Cemiyet ve Köy Teşkilatlanmasında Köy ve Şehir Yahut Devletçiliğin Esaslari. Ankara: Yıldız.

—. 1955. Demokratik Endüstrileşme ve Teknoloji Merkezleri. Ankara: Yıldız.

- Kropotkin, Peter. 1912 Fields, Factories and Workshops: Or industry combined with agriculture and brain work with manual work. London, Edinburgh, Dublin, New York: Thomas Nelson & Sons.
- Kumar, Rangarajan Lakshmi. 2005. 'Public Spaces: The Architecture of Supervised Freedom.' Counter Currents internet website. At http://countercurrents.org/artspublicspaces.htm.
- Kurban, Dilek, Çelik, Ayşe Betül and Yükseker, Deniz. 2006. Overcoming a Legacy of Mistrust: Towards a reconciliation between the state and the displaced: Update on the recommendations made by the secretary general's representative on internally displaced persons following his visit to Turkey. Istanbul: TESEV.
- Kutschera, Chris. 1994. 'Mad Dreams of Independence: The Kurds of Turkey and the PKK.' *Middle East Report* 4: 12–15.
- —. 1999. 'Kurdistan Turkey: Adullah Öcalan's Last Interview.' The Middle East Magazine, April 1999. At www.chris-kutschera.com/A/Ocalan %20Last%20Interview. htm.
- Küçük, Yalçın. 1985. Bilim ve Edebiyat. İstanbul: Tekin.
- Laclau, Ernesto and Mouffe, Chantal. 1985. Hegemony and Socialist Strategy: Towards a radical democratic politics. London: Verso.
- Lados, Stephen P. 1932. The Exchange of Minorities: Bulgaria, Greece, and Turkey. New York: MacMillan Company.
- Lefebvre, Henry. 1991. *The Production of Space*. Malden, Oxford, Victoria: Blackwell Publishing.
- Lewis, Geoffrey. 2002. The Turkish Language Reform: A catastrophic success. The Jarring Lecture, 11th February 2002, St. Anthony's College, Oxford. At www.turkishlanguage.co.uk/jarring.htm.
- Lewy, Guenter. 2005a. The Armenian Massacres in Ottoman Turkey: A disputed genocide. Salt Lake City: University of Utah Press.
 - 2005b. Revisiting the Armenian Genocide. *The Middle East Quarterly* (Fall 2005, XII.4). Philadelphia: The Middle East Forum.
- 2006. 'Revisiting the Armenian Genocide. Guenter Lewy responds', in Correspondence, *The Middle East Quarterly* (Winter 2006, XIII.1). Philadelphia: The Middle East Forum. At www.meforum.org/article/895.
- Long, Norman. 1977. An Introduction to the Sociology of Development. London: Travistock Publications LTD.
- Mann, Michael. 2005. The Dark Side of Democracy, Explaining ethnic cleansing. Cambridge, New York, Melbourne. Cambridge University Press.
- Manuelian, Mathew der. 1986. 'Resettlement of Central Asian Refugees in the Kurdish Region of Turkey.' Kurdish Times 1.1: 19–20. New York: The Kurdish Library.
- Marcus, Aliza. 2007. Blood and Belief: The PKK, Turkey and the Kurdish war, New York: New York University Press.
- Mardin, Şerif. 1997. 'The Ottoman Empire', in After Empire, Multiethnic societies and nation-building, Barkey, Karen and Hagen, Mark von (eds.), pp. 115–141. Colorado, Oxford: Westview Press.
- Marston, Raec. 1979. 'Resettlement as a counter-revolutionary strategy.' Royal United Services Institute for Defense Studies 124: 46–49. London: RUSI.
- Maunsell, F.R. 1894. 'Kurdistan.' Geographical Journal 3 :81–92. London: The Geographical Society.
- McDowall, David. 2000. A Modern History of the Kurds. London, New York: I.B. Taurus.
- Meclis Arastirmasi Komisyonu. 1997. Doğu ve Güneydoğu Anadolu'da Boşaltılan Yerleşim Birimleri Nedeniyle Göç Eden Yurttaşlarımızın Sorunların Araştırılarak Alınması Gereken Tedbirlerin Tespit Edilmesi Amacıyla Kurulan Meclis Araştırması Komisyonu (10/25) Raporu. 1–12–1997. Ankara: Türkiye Büyük Millet Meclisi.
- Migdal, Joel S. 1997. 'Finding the meeting ground of fact and fiction, Some reflections on Turkish modernization,' in *Rethinking Modernity and National Identity in Turkey*,

Bozdoğan, Sibel and Kasaba, Reşat (eds.), pp. 252–259. Seattle, London: University of Washington Press.

- Millas, Herkül. 2001. Göç, Rumlar'in Anadolu'dan Mecburi Ayrılışı (1919–1923): İstanbul: İletişim.
- Milliyet 2003. Newspaper report, Milliyet, 19.8.2003. İstanbul: Doğan Medya.
- Ministry of Defense. 2000. Defense White Paper. Ankara: Ministry of Defense.
- Mitchell, Timothy. 2006. 'Society, economy and the state effect', in *The Anthropology* of the State, A reader, Sharma, Aradhana and Gupta, Akhil, pp. 169–186. Malden, Oxford, Victoria: Blackwell Publishing.
- Molyneux-Seel, L. 1914. 'A Journey in Dersim', *The Geographical Journal*, Vol. XLIV, July to December. London: The Geographical Society.
- Muggah, Robert. 2003a. 'A tale of two solitudes: Comparing conflict and developmentinduced internal displacement and involuntary resettlement.' *International Migration* 41: 5–31. Malden, Oxford, Victoria: Blackwell Publishing (for IOM).
- . 2003b. 'A pressing humanitarian and development issue: Reflections on internal displacement and resettlement.' *GSC Quarterly* 9. Electronic newsletter, Science Research Council, New York. At www.ssrc.org/programs/gsc/publications/quarterly9/muggahpressing.pdf.
- Mumford, Lewis. 1961. The City in History. New York: Harcourt, Brace and World.
- Nalbantoğlu, Gülsüm Baydar. 1997. 'Silent Interruptions, Urban encounters with rural Turkey', in *Rethinking Modernity and National Identity in Turkey*, Bozdoğan, Sibel and Kasaba, Reşat (eds.). Seattle, London: University of Washington Press.
- Nalçuoğu, Halil. 2002. Vatan: Toprakların altı, üstü, ve ötesi. in *Miliyetçilik. Modern Türkiyede Siyasi Düşünce*, Bora, Tanil and Gültekingil, Murat, pp. 293–308. İstanbul. İletişim.
- Nean, Kendal. 1988. 'Turkey's pivotal role in the international drug trade', in Le Monde diplomatique (July 1988). Paris. At mondediplo.com/1998/07/05turkey.
- Newsinger, John. 2002. British Counterinsurgency, from Palestine to Northern Ireland. New York: Palgrave.
- Norwegian Nobel Institute. 2006. *The Nobel Peace Prize for 2006*. Internet website. At http://nobelpeaceprize.org/eng_lau_announce2006.html.
- Office of the Prime Minister. (n.d.). Köye Dönüş ve Rehabilitasyon Projesi, Köye dönüş için acil uygulama program. Ankara.
- . (2006). T.C. Başbakanlık Basın-Yayın ve Enformasyon Genel Müdürlüğü, Baın-Yayın Bilgi Edinme Birimi, Yayınlarımız, Ayın Tarihi 1947. Internet website. At www.bycgm.gov.tr/YAYINLARIMIZ/AyinTarihi/1981/kasim1981.htm.
- Ok, Mustafa. 1962. 'Köylerin kuruluş konusu'. Newpaper article, *Cumhuriyet*. Istanbul: İlhan Selçuk.
- Olson, Robert. 1989. The Energence of Kurdish Nationalism and the Sheikh Said Rebellion, 1880–1925, Austin: University of Texas Press. Conclusion (on Sheikh Said rebellion) at www.xs4all.nl/~tank/kurdish/htdocs/his/said.html.
- Ortayli, Ilber. 2000. Tanzimat Devrinde Osmanlı Mahalli İdareleri. Ankara: Türk Tarih Kurumu.
- Oyan, Oğuz, Ersoy, Melih, Keskinok, H. Çağatay, Şengül, H. Tarık, Yalman, Galip, Sönmez, Remzi and Kurttaş, Erdal (eds.). 2001a. *Doğu ve Güneydoğu Anadolu Bölgesi Köye Dönüş ve Rehabilitasyon Projesi Alt Bölge Gelişme Planı* (12 Volumes). Ankara: GAP Bölge Kalkınma İdaresi (BKI) ve Türk Sosyal Bilimler Derneği.

—. 2001b. 'Batman ili Gerçüs ilçesi Vergili köyü ve çevresi alt bölge gelişme planı yönetici özeti' in Oyan et al. (2001a).

. 2001c. 'Bingöl ili Gençesi ilçesi Yağızça köyü ve çevresi alt bölge gelişme planı yönetici özeti' in Oyan et al. (2001a).

. 2001d. 'Bitlis ili merkez ilçesi Karınca köyü ve çevresi alt bölge gelişme planı yönetici özeti' in Oyan et al. (2001a).

—. 2001e. 'Diyarbakır ili Yeniköy merkez köyü alt bölge gelişme planı yönetici özeti' in Oyan et al. (2001a). —. 2001f. 'Elaziğ ili Palu ilçesi Arıdık köyü ve çevresi alt bölge gelişme planı yönetici özeti' in Oyan et al. (2001a).

—. 2001g. 'Hakkari ili merkez ilçesi Kaval köyü ve çevresi alt bölge gelişme planı yönetici özeti' in Oyan et al. (2001a).

—. 2001h. 'Mardin ili Ömerli ilçesi Kocasırt köyü ve çevresi alt bölge gelişme planı yönetici özeti i' in Oyan et al. (2001a).

—. 2001i. 'Muş ili merkez ilçesi Üçevler köyü ve çevresi alt bölge gelişme planı yönetici özeti' in Oyan et al. (2001a).

- —. 2001j 'Siirt ili Śağirsu merkez köyü ve çevresi alt bölge gelişme planı yönetici özeti' in Oyan et al. (2001a).
- —. 2001k. 'Şırnak ili Cizre ilçesi Sırtköy ve Çevresi alt bölge gelişme planı yönetici özeti' in Oyan et al. (2001a).
- —. 20011. 'Tunceli ili Mazgirt ilçesi Bulgurcular köyü ve çevresi alt bölge gelişme planı yönetici özeti' in Oyan et al. (2001a).
- 2001m. 'Van ili Gürpinar ilçesi Yalınca köyü ve çevresi alt bölge gelişme planı yönetici özeti' in Oyan et al. (2001a).
- Öcalan, Abdullah. 1978. Kürdistan Devrimin Yolu. Internet website. At www.pkk.org/tr/ manifesto.html.
- Öktem, Kerem. 2003. 'Creating the Turk's Homeland: Modernization, nationalism and geography in southeast Turkey in the late 19th and 20th Centuries' in *The City: Urban Culture, Architecture and Society*, Socrates Kokkalis Graduate Workshop, Harvard.
- —. 2004. Incorporating the time and space of the ethnic other: Nationalism and space in southeast Turkey in the 19th and 20th centuries, in *Nations and Nationalism*, 10.4: 559–578. Malden, Oxford, Victoria: Blackwell Publishing (for ASEN).
- —. 2005. Reconstructing Geographies of Nationalism: Nation, Space and Discourse in Twentieth Century Turkey, Ph.D. thesis, School of Geography, University of Oxford.
- Özdag, Ümit. 2003. The PKK and Low Intensity Conflict in Turkey. Ankara: Frank Cass.
- Özefe, İbrahim. 2001a. 'Köy idarelerinin sorunlari ve yeniden yapilanmasi' in Sosyal Bilimler Enstitüsü. Konya: Selçuk Üniversitesi.

— 2001b. 'Köy idarelerinin sorunları ve yeniden yapılması' in *Sosyal Milimler Enstitusu Kamu Yönetim Anabilim Dalı Yönetim Bilimleri Bilim Dalı*. Konya: Selcuk Universitesi.

Özer, Sinem. 2004. Turkey's Experience with Micro-credit. The new goernmental strategy. Master's thesis. Atatuürk Institute for Modern Turkish History. İstanbul: Bogazici University.

Özgen, Neşe. 2003. Toplumsal Hafizanın Hatırlama ve Unutma Biçimleri. İstanbul: Tüstav.

- Özok, Nilay. 2004. Social Development as a Governmental Strategy in the Southern Anatolia Project. M.Sc. thesis. Atatürk Institute for Modern Turkish History. İstanbul: Bogazici University.
- Paine, Thomas. 1791–1792. *The Rights of Man.* Groningen: University of Groningen, Department of Alfa-informatica.
- Pallis, A.A. 1925a. 'The exchange of population in the Balkan.' *The Nineteenth Century* and After: A Monthly Review 47: 376–383. London Constable.

—. 1925b. 'Racial migrations in the Balkans during the years 1912–1924.' *The Geographical Journal* XLVI: 315–331. London: The Geographical Society.

- Pamuk, Şevket. 2004. Institutional Change and the Longevity of the Ottoman Empire.' Journal of Interdisciplinary History. Vol. 35.2: 225–247. Norfolk, MA: The Mit Press. At www.econ.boun.edu.tr/seminars/spring03/pamuk.DOC.
- Pamukoğlu, Osman. 2003. Unutulanlar Dışında Yeni Bir Şey Yok, Hakkari ve Kuzey Irak Dağlarındaki Askerler. Ankara: Harmony.
- Pimlott, John. 1985a. 'The British Army: the Dhofar Campaign, 1970–1975.' In: Ian F.W. Beckett and J. Pimlott (eds.), Armed Forces and Modern Counter-Insurgency, pp. 16–45. London, Sydney: Croom Helm.
 - —. 1985b. 'The French army: From Indochina to Chad: 1946–1984.' In: Ian F.W. Beckett and J. Pimlott (eds.), *Armed Forces and Modern Counter-Insurgency*, pp. 46–76. London, Sydney: Croom Helm.

PKK. 2005. Yeniden Inşa Kongre Belgeleri. İstanbul: Çetin Yayınları.

- PSK 1960. 'The situation of the Kurdish people in the European Year against Racism', at *PSK Bulten*, Internet website. At www.kurdistan.nu/english/eng_situ_racism.htm (cited from newspaper article, Dagens Nyheter, 16.11.60. Stockholm: Bonnier AB).
- Rathbun, Carole. 1972. The Village in the Turkish Novel and Short Story, 1920 to 1955. Paris: Mouton.
- Redfield, R. 1954. 'The cultural role of cities.' *Economic Development and Cultural Change*, Vol. 2, pp. 53–73. Chicago: University of Chicago.
- Resmi Gazete. 1994. 'Köy Kanunu No. 442' in Resmi Gazete, 7-4-24. Ankara.
- Richards, Paul. 2005. 'New War: An ethnographic approach', in *No Peace No War, An anthropology of contemporary armed conflicts*, P. Richards (ed.), pp. 1–21. Oxford: James Curry and Ohio University Press.
- Roth, Jürgen and Taylan, Kamil. 1981. Die Turkei-Republik Unter Wolfen. Bornheim. Verlag Lamuv.
- Roy, Arundhati. 1999. 'The greater common good.' Newspaper feature, *The Guardian*, 6.6.99. London: The Guardian Media Group. At http://archive.8m.net/roy.htm.
- Rumsfeld, Donald. 2002. Speech given at the National Defense University, Washington, D.C., January 31, 2002. At www.oft.osd.mil/library/library_files/speech_136_rumsfeld_speech_31_jan_2002.doc. Saltık, Ahmet. 1994. Women Status in the GAP Region and their Integration to the Process of Development. Ankara: GAP.
- Schoffeleers, Matthew, and Daniel Meijers. 1978. Religion, Nationalism and Economic Action: Critical questions on Durkheim and Weber. Assen: Van Gorcum.
- Scott, Richard B. 1968. The Village-Headman in Turkey, A case study. Ankara: Institute of Public Administration for Turkey and the Middle East.
- Seel, L. Molyneux. 1914. 'A journey to Dersim.' Geographical Journal 44: 49–68. London: The Geographical Society.
- Sencer, Muzaffer. 1993. Trends of Social Change in the GAP Region. Ankara. GAP.
- Shami, Seteney. 1993. The social implication of population displacement and resettlement: an overview with a focus on the Arab Middle East, *International Migration Review*, Volume 27 Issue 1, pp. 4–33.
- Shawver, Lois. 1999. Dictionary for the Study of the Works of Michel Foucault. PMTH News Internet website. At www.california.com/~rathbone/foucau10.htm.
- Smith, Anthony D. 1986. The Ethnic Origins of Nations. Oxford: Basil Blackwell.
- Soeters, Joseph L. 2005. Ethnic Conflict and Terrorism, The origins and dynamics of civil wars. London, New York: Routledge.
- Stirling, Paul. 1951. The Social Structure of Turkish Peasant Communities. Oxford: Dissertation. At http://lucy.ukc.ac.uk/Stirling/index.html.
- ——. 1965. *Turkish Village*. New York: John Wiley & Sons. At http://lucy.ukc.ac.uk/ Stirling/index.html.
- Stola, Dariusz. 1992. 'Forced Migrations in Central European History.' International Migration Review 26: 324–341. New York: The Center for Migration Studies of New York, Inc.
- Sun Tzu. (2005). The Art of War. (Trans Lionel Giles, 1910). (The Project Gutenburg eBook Internet website. At www.gutenberg.org/files/17405/17405-h/17405-h.html.
- Sutton, Keith. 1981. 'The influence of military policy on Algerian rural development.' Geographical Review 71:379–394. New York: American Geographical Society.
- Sutton, Keith and Lawless, Richard. 1978. 'Population regrouping in Algeria: Traumatic change and the rural settlement pattern.' *Transactions of the Institute of British Geographers* 3: 331–350. Malden, Oxford, Victoria: Blackwell Publishing (for RGS).
- Sykes, Mark. 1907. 'Journeys in North Mesopotamia.' Geographical Journal 30: 384–398. London: The Geographical Society.

—. 1915. The Caliphs' Last Heritage. London: MacMillan and Co.

Şahan, Timur and Balık, Uğur. 2005. İtirafçı. Bir JİTEM'ci Anlattı. İstanbul. Aram.

346

- Taber, Robert. 1965. The War of the Flea: A study of guerilla warfare: Theory and practice. New York: Lyle Stuart.
- Tekeli, İlhan. 1990. 'Osmanlı İmparatorluğu'ndan günümüze nüfusun zorunlu yer değiştirmesi ve iskan sorunu.' *Toplum ve Bilim* 50:49–71. İstanbul: İletişim.
- Tezcan, Sabahat and Koç, İsmet. 2006. Turkey Migration and Internally Displaced Population Survey (TMIDPS). Ankara: Hacettepe University Institute of Population Studies.
- TKV. 2000. Mesudiye İlçesi Gelişme Planı ve Temel Araştırma Raporları. Ankara: Türkiye Kalkınma Vakfi.
- Tomes, Robert R. 2004. 'Relearning Counterinsurgency Warfare.' Parameters, Spring 2004, pp. 16–28. Carlsisle: US Army War College.
- Topuz, Ali. 1978. Köykent-Van-Özalp köykent demetleri düzeni. Ankara: Köyişleri ve Kooperatifler Bakanlığı.
- Toyoki, Sammy. 2004. 'Constructive spatial criticism on critical spatial construction.' Ephemera, Theory and politics in organization, 4.4: 376–384. Leicester: University of Leicester.
- Tunçdilek, Necdet. 1974. 'Types of rural settlement and their characteristics', in *Turkey. Geographic and social perspectives*, Benedict, E.T. Peter and Mansur, Fatma (eds.), pp. 48–70. Leiden: Brill.
- Tuncer, Orhan Cezmi. 2002. Diyarbakir Kiliseleri. Diyarbakir: Büyük Şehir Belediyesi.
- Turkish Ministry of Internal Affairs. 1959. Dahiliye Vekâleti, Vilâyetler Idaresi Umum Müdürlügü. Ankara: Diyarbakir Vilayeti (internal document).
- Türkeş, Alparslan. 1975. Temel Görüşler. İstanbul: Dergah Yayınevi.
- Tütengil, Cavit Orhan. 1975. Kırsal Türkiye'nin Yapısı Sorunları. Ankara: Gerçek Yayınevi.
- Tütenk, Mustafa Akif. 1956–1957–1958. 'Diyarbekir son 60 yıllık (1892–1952) Vakaları' in Kara Amid: 311–358. Diyarbakır.
- Tutkun, Muhittin. 2002. 'Köye dönüş sürecinde uygulanabilecek tarımsal üretim modelleri' in *Göç Konferansı*, Kılavuz, M. (ed.), pp. 54–65. Diyarbakir: IHD & Göç Der.
- UHCR. 2001. *Turkey/Military Service*. UHCR report. The Directorate for Movements of Persons, Migration and Consular Affairs, Asylum and Migration Division. Internet website. At www.unhcr.org/cgi-bin/texis/vtx/home/opendoc.pdf?tbl=RSDCOI&i d=3c1622484.
- UNDP. 2006. United Nations Development Program Monthly Newsletter, Issue 3, March 2006. New York.
- U.S. Committee for Refugees. 1999. 'The Wall of Denial: Internal displacement in Turkey.' Washington DC: U.S. Committee for Refugees.
- Van Varliliği. 2006. İdari Yapı. Van provincial government Internet webpage. At www. van.gov.tr/?sayfa=idariyapi&klasor=idariyapi.
- Velikonja, Joseph. 1958. 'Postwar population movements in Europe.' Annals of the Association of American Geographers 48: 458–472. Washington D.C.
- Verheij, Jelle. 1999. 'Die Armenischen Massaker von 1894–1896. Anatomie und Hintergrunde einder Krise' in *Die Armenische Frage und die Schweiz (1896–1923)*, H.-L. Kieser (ed.), pp. 96–129. Zurich: Chronos.
- Voutira, Eftihia and Barbara Harrell-Bond. 2000. "Successful" refugee settlement: Are past experiences relevant?" in *Risks and Reconstruction, Experiences of resettlers and refugees*, Cernea, M.M. and McDowell, C. (ed.) pp. 56–76. Washington DC: The World Bank.
- Wallerstein, Immanuel. 2002. 'The Construction of Peoplehood' in Etienne Balibar and Immanuel Wallerstein (eds.), *Race, Nation, Class, ambiguous identities*. 71–85. London: Verso.
- Weber, Eugen. 1976. Peasants into Frenchmen, The modernization of rural France 1970–1914. Stanford: Stanford University Press.
- WES. 2004. 2004 Activities to Develop Women Entrepreneurship (Turkey). WES 2004 Report. Internet website. At www.girisimciliknetwork.gen.tr/wes_2004-turkey.pdf.
- White Paul. 1995. 'Ethnic differentiation among the Kurds: Kurmanci, Kizilbash and

Zaza.' Journal of Arabic, Islamic & Middle Eastern Studies, 2.2: 67-90. Melbourne, Deakin University.

- White, Paul. 2000. Primitive Rebels or Revolutionary Modernizers? The Kurdish national movement in Turkey. London and New York.: ZED.
- White, Paul J. and Jongerden, Joost (eds.). 2003. Turkey's Alevi Enigma: A comprehensive overview. Leiden and London: Brill.
- Wiessner, Gunnar. 1997. Hayoths Zor-Xavasor. Wiesbaden: Ludwig Reichert Verlag.
- World Bank. 2002. Turkey Koykent Development Project, Integrated safeguard data sheet (initial). Washington: The World Bank.
- Yıldız, Ahmet. 2001. 'Recep Peker', in Kemalizm, Modern Türkiye'de Siyasi Düşünce, Insel, Ahmet (ed.), Cilt 2, pp. 58–63. İstanbul. İletişim.
- Yıldız, Kerim and Hughes, Caitlin. 2003. Internally Displaced Persons: The Kurds in Turkey. London, Istanbul, Diyarbakir: KHRP, Göc-Der, Human Rights Association Diyarbakir.
- Yılmaz, Bediz. 2006. 'Far Away, So Close: Social exclusion and spatial relegation in an inner-city slum of Istanbul, Tarlabaşı' in *Poverty and Social Exclusion in the Suburbs* of Large Cities in Turkey, Adaman, Fikret and Keyder, Çağlar. Brussels: European Commission, Employment, Social Affairs and Equal Opportunities.

—.2007 (Duc) The Dialectics of Exclusion and Integration in the Example of Kurdish Conflict-Induced Migrants in Istanbul.

- Yılmazçelik, İbrahim. 1995. XIX Yüzyılın İlk Yarısında Diyarbakir (1790–1840)—Fiziki, idari ve sosyo-ekonomik yapısı. Ankara: Türk Tarihi Kurumu.
- Yorke, Vincent W. 1896. 'A Journey in the Valley of the Upper Euphrates: Part I. The journey.' *Geographical Journal* 8:317–335. London: The Geographical Society.
- Yüce, M. Can. 1999. Doğu'da Yükselen Güneş. Ankara: Zelal.
- Zaman Gazetesi. 2004. Diyarbakır'da uyuşturucu operasyonu: 5 kişi yakaland. Nnewspaper report. Zaman. Istanbulş: Feza Gazetecilik A.Ş. At www.zaman.com.tr/sdk_hepsi. php?trh=20041003.
- Zasloff, Joseph J. 1962–1963. 'Rural Resettlement in South Viet Nam: The agroville program.' Pacific Affairs 35: 327–340. Vancouver: University of British Columbia.
- Zedong, Mao. 1961 (1937). On Guerrilla Warfare. (Trans. Samuel B. Griffith II). New York: Praeger Publishers.
- Ziya, Abdullah. 1933. 'Köy mimarısı.' Ülkü, Issue 9, pp. 37–41. Ankara.
- Zürcher, Erik Jan. 1998. A Modern History of Turkey. London and New York: I.B. Taurus.

—. 1999. 'The vocabulary of muslim nationalism', International Journal of the Sociology of Science 137: 81–92. At www.let.leidenuniv.nl/tcimo/tulp/Research/MUSNAT.htm.

— 2000. 'The core terminology of Kemalism: Mefkûre, millî, muasir, medenî', in *Les mots de politique de l'Empire Ottoman a la Turquie kemaliste*, Georgeon, François (ed.), pp. 55–64. Paris: EHESS/ESA 8032 (CNRS).

. 2001. 'Kemalist düşüncenin osmanlı daynakları.' in Modern Türkiye'de Siyasi Düşünce: Kemalizm, Cilt 2, pp. 44–55. İstanbul: Iletişim.

—. 2002a. 'Ottoman sources of Kemalist thought.' vol. 2005: in *The Turkology Update Leiden Project (TULP) Working Papers Archive*. Leiden: Leiden University's Department of Turkish Studies.

—. 2002b. 'The young Turks—Children of the borderlands?' in *The Turkology Update Leiden Project (TULP) Working Papers Archive*. Leiden: Leiden University's Department of Turkish Studies. TULP Internet website. At www.let.leidenuniv.nl/tcimo/tulp/Research/ejz16.htm.

—. n.d. 'From empire to republic—Problems of transition, continuity and change' in *The Turkology Update Leiden Project (TULP) Working Papers Archive*. Leiden: Leiden University's Department of Turkish Studies. TULP Internet website. At www.let. leidenuniv.nl/tcimo/tulp/Research/Fromtorep.htm.

GENERAL INDEX

Abrams, Philip 16 Administrative system Turkey 135 - 152Adıyaman 24, 47, 49(n), 56(n), 80, 111.138 ADYÖD 56 Ağaoğlu, Ahmet 184(n), 188, 190 Ağrı 25, 49, 53(n), 80, 104, 132, 141(n), 177Agricultural-Town 102(n), 121, 171, 284 Agrindus 11, 121, 215, 284, 295 121 Agrogods Agroville 74–75, (75n) Akçura, Yusuf 184(n), 188, 190 AKP 102, 116 Ala Rizgarî 58, 56(n) 52(n), 73, 75, 77, 288, 311 Algeria Ali, Necip 203-206 Amed 62 ANAP (Motherland Party) 30, 94, 99, 116 Anderson, Benedict 19 Antep 24, 57(n), 83, 111, 123, 141(n) Anter, Musa 58(n) Ardahan 47 Arif, Burhan 198, 199(n)ARGK 62 xxiii, 23, 29-32, 179, Armenian(s) 181, 183-185, 187, 195, 229-251, 257-259, 273, 298 Army (Turkish Armed Forces) xxv-xxvii, 31, 37-38, 43-44, 50, 63-73, 78, 82, 91, 95, 106, 119, 219, 227-228, 230, 245, 253, 260-261, 272-273, 276, 283, 285-286, 289, 303, 310 American support to 71-72, 99 As guardian of Kemalism 9(n) commando 67, 69-70 counter-insurgency xxiv, 39-40, 43-44, 57, 63, 66-73, 73(n), 75, 78-79, 82, 91, 107, 1115, 283, 285, 287-288, 310 field domination doctrine 44, 67–68, 79, 81, 95–96

Gendarme 46, 51, 56(n), 58(n),

63-66, 68-70, 145, 199, 260, 262, 264-265, 267, 270, 276 reorganization of 50, 68-71 Assimilation 2–3, 7, 14, 17(n), 23, 120, 149, 158, 174, 177, 179, 179(n), 211, 313, 316, 319, 259(n) Atatürk See Mustafa Kemal Atsız, Nihat 22–23 Balıkesir xxvii, 161, 181 Balibar, Etienne 3 Balkan xxiii, 180, 182, 189-190, 270 And (re)settlement of migrants 177. 181. 184. 190 Village-Town and City-Village 168 Barzani, Mustafa 58 24, 26, 49(n), 59, 57(n), 59, Batman 62, 80, 97, 102(n), 111, 113-114, 115(n), 138, 227-228, 299 31(n) Controversy over street names Bayar, Celal 190, 205, 135, 138 Bayburt 161 Bayık, Cemil 55(n), 57(n)Beledive 31(n), 35, 64, 103(n), 196(n), 142-143, 145, 158-159, 167, 224, 249(n), 267(n)Benjamin, Walter 281 Berman, Marshall 10 Beşikçi, İsmail 14, 175 Bihar, Bêrî xxviii Bingöl 49, 62, 80, 97, 110(n), 111, 114, 117, 138, 238, 245, 259(n), 261Bismil 24, 115(n), 176, 225, 261, 270 - 272Bitlis 49, 53(n), 80, 97, 110(n), 111, 114, 176, 189, 232 Bolu xxvii, 70, 128, 132, 165, 181 Botan 62-63, 286 Bozarslan, M. Emin 155-156 Bozdoğan, Sibel 199 Bruinessen, Martin van - 23 Bucak (settlement), definition of 143, 151 Bucak, Mehmet Celal 55, 55(n), 56 Bucak, Sedat 55, 56, 56(n)

- Bulgaria 12, 24, 64 And (re)settlement of migrants 179, 180–186, 190, 228, 270–272
- Caroll, Lewis 15
- Caucasus 67, 180, 182–183, 190
- And (re)settlement of migrants xxiii, 67, 190, 272
- Celaledin, Mustafa 191
- Center-Village 41, 95, 96, 108–118, 157–165, 284, 290–293
- Cernea, Michael 5-6, 6(n)
- Chambers, Robert 5
- CHP 96, 136, 153, 166–168, 194, 203, 204, 204(n), 205(n)
- Çankaya, Şükrü 198, 199(n)
- Çınar 24, 32, 94, 248, 270–272
- Commission on Internal Migration 93–94
- Committee of Union and Progress (CUP) 15, 31, 243–244, 248, 248(n), 249(n), 257(n)
- Comte, August 203, 203(n), 207, 208, 212
- Creative destruction 8, 8(n), 9
- Culture and Civilization 211–215
- Çavdar (Mesudiye) 100–103, 105, 108, 132, 167
- Çınar 24, 32, 94, 248, 270–272
- Çiller, Tansu 83, 93
- Crimea 180, 183
- And (re)settlement of migrants 180, 272
- Çüngüş 24, 32, 87, 114–115
- DDKD 60
- DEHAP 31(n), 106, 106(n)
- Demirel, Süleyman 45
- Dersim (see Tunceli)
- Descartes, René 10
- Dev-Genç 56, 58
- Dirik, Kasım 198–199, 199(n) Diyarbakır xxxvii, 22, 24–25, 32,
- 34, 37, 47, 53(n), 55, 58(n), 59, 62, 63(n), 80, 83, 84, 87, 89, 93, 97, 104, 110(n), 113–115, 118, 141, 176, 178(n), 190, 222–279, 285,
- 292, 299
- 1895 242–243 Composition of the population (religious and ethnic) 231–242

Conflict between elites 247 - 251247-251 Notables of Displacement xxiii, xxvi, xxvii, xxix, 5, 6, 33, 80-81, 84, 85-89, 107-109, 118, 185, 221, 221(n), 254, 267, 283, 285, 288, 290, 309 statistics 79/80, 86-89, 288 District officer, see Kaymakam Dorutay (Özalp) 100, 103–104, 106-107, 122, 134 Dönerdere 104 35(n), 36(n), 80, 96, 122-125, DPT 129, 138, 158, 167 Douglas, Mary 95 Dönmez, Şahin 55(n) DSP 99, 102, 103(n), 116, 166–167 Durmuş, Mehmet Hayri 55(n) Dündar, Fuat 15 Dürkhem, Emile 11, 95, 203, 208, 210-213, 213(n)DYP 56(n), 94, 146(n) East and Southeast Anatolia Village Return and Rehabilitation Project Sub-Region Development Plan xxvii, 96-98, 108-118, 229, 290, 311, 322-333 Pilot projects 113-114, 117-118 Ecevit, Bülent 98-100, 105, 107, 108, 116, 137, 153, 166-168, 172, 196 Edib, Halide 189–190, 200, 294 Elazığ xxvii, 47, 80, 113, 138, Emek 104 Environment deprivation 44, 78–89, 286, 307, 307(n), 320 Erdoğan, Tayyip 94(n), 105(n), 302 Ergani 24, 176, 225, 242(n), 271 ERNK 54(n) Ersoy, Melih 96-97 Erzincan 47, 49(n), 53, 64, 141, 176, 259(n) Erzurum 47, 49(n), 52(n), 123, 176, 230(n), 243 FAO 299, 301-302 Fatah (Yasir Arafat) 60 Fauks, Keith 15 Fleck, Ludwik 95 Foucault, Michel 39(n) Friedmann, John 120, 122, 125(n), 171, 215

GAP (Southeast Anatolia Project) 31(n), 37–37, 48–49, 48(n), 49, 49(n), 96–98, 108, 111–112, 117,

138, 170, 210(n), 224, 229, 263, 290, 299 - 300Garzan 62 Gellner, Ernest 2–3, 16(n), 17–19, 41, 304, 313-315 Genocide 19, 230, 230(n), 231(n), 241, 251, 259(n)20, 22, 29, 32, 85-86, 89, Geography 226, 228, 282 Giddens, Anthony 16 Governor, see Vali Göç-Der 66, 225–226 Gökalp, Ziya 22, 26, 184, 188, 190, 211, 211(n), 212–213, 248–51 Gökçe, Sabiha 306 Göksel, Ali Nüzhet 22 Göksel, İhsan 23 Greece 12, 24, 63, 180, 190 And population exchange with Turkey 2, 177, 181–187, 295 Guerilla warfare, basic principles 71 Gül, Abdullah 116 Gülalp, Haldun 316 Gürsel, Cemal 58 HADEP 31, 106(n) Hakkari 23, 49, 51, 53(n), 56(n), 62, 67-68, 80, 84, 97, 110, 113-115, 114(n), 117, 130, 132, 124, 138, 141, 286 Halk Evi 14, 205 Halperin. Haim 119-121, 170-171, 215, 293, 297 Hamidiye 244-247 Hani 24, 36, 176, 225, 232–233 Hardt, Michael 313 Haşimi, Haşim 93 Hazro 24, 87 Hikmet, Nazim 190(n), 191(n), 203 Hobsbawn, Eric 8(n), 17, 19–20 Holocaust 19 HRK 60, 62 HRW 107, 220 Humpty Dumpty 15 İğdır 47 İHD xxvi, 82, 220, 226 Il, definition of 141–143 Ilçe, definition of 141–143 Iran 24, 26, 30, 52(n), 62, 64, 103-104, 170, 176-177, 179(n), 254 Iraq xxii, 13, 24, 30, 31(n), 49, 52(n), 59, 60, 62-65, 79, 84, 176-177, 213, 262, 286, 304, 310-312

İnönü, İsmet 104, 120, 190, 204, 270 İslamköy xxiii, 32, 36–37, 87, 118, 225(n), 225-229, 237-239, 252, 257-269, 227-280, 296-297 ITEM 58(n), 70 Kadri, Yakup (Karaosmanoğlu) 173, 191, 193, 193(n), 194, 194(n), 195, 196, 200, 204, 204(n), 205, 207, 294194, 194(n), 202–208 Kadro Karasungur, Mehmet 55(n) Karayalçın, Murat 93 Karayılan, Murat 63 Karer, Baki 55(n) Karer, Haki 56(n), 57(n) Kars 47 KAWA 58, 59(n), 60 Kaymakam, definition of 33, 141–142 KDP 58.60 Kemal, Mustafa (Atatürk) 8, 9(n), 13-14, 22, 98, 138, 189-192, 194, 204-205, 305-306, 305(n) Koehl, Robert 1-2 KHGM 96, 105–106, 111–112, 300-301 KHRP 45, 80, 82, 107, 222 KİP 58 Kocaköy 24, 87, 225 Koctürk, Osman Nuri 120 - 121Kolhoz 121 Konya xxvii Korucu, see Village Guards Köy Kanunu 65, 126, 145, 152, 275 Köycülük (peasantism) 189(n), 194, 194(n), 198, 199(n), 206, 206(n), 209 Köymen, Nusret Kemal 113, 174, 195, 196-197, 198, 200-203, 206-211, 213-215, 208-211, 213-215, 279, 287, 293, 295, 297, 299-300 Kropotkin, Peter 197, 215 KUK 58, 60 Kulp 24, 32, 36–37, 87, 115, 118, 150, 225, 227, 232, 239, 257, 258(n), 260-263, 268 Kurdistan Devrimcileri 57 Kurdistan, Parliament of 63 Laclau, Ernesto 313 Laussane And the borders of Turkey 11–13, 186 Lefebvre, Henry 10, 11 Lenin and Leninism 52(n), 54, 58, 203-204, 207

Lerner, David 304, 314 Lewis, Bernard 304 Lice 24, 36-37, 55, 62, 84, 87, 93, 115, 242(n), 253 Malatya 47, 176 Malaya 72–75, 82, 288, 311 Mann, Michael 7 Mao (Zedong) 52(n), 58, 61, 71, 72, 78, 215 Mardin 24, 32, 80, 93, 97, 110(n), 111, 113, 138, 232, 245, 246 Martial Law 37, 53(n), 138, 146, 151, 303 7, 16, 30, 52(n), 54, 58 Marxist Matrani 227–229, 237–241, 243, 245, 252, 269-273, 277-280 Maunsell, Richard 226 Mauss, Marcel 201, 211, 212 Mazlum-Der 220 Menderes, Adnan 31, 58 Mesudive 100–103, 100(n), 103(n), 105 MHP 99, 171 Milan (tribal federation) 26, 27, 243, 245-246, 250, 284 Milliband, Ralph 16 Milli İbrahim Paşa 27, 243–247, 250-251 Misak-i Milli 189 MİT 46, 56(n), 99 Mithat Pasa 168 Modernity 2, 3, 7–9, 14(n), 17–19, 25, 40-42, 109(n), 175, 177, 203, 282-3, 292-293, 295, 298, 301, 301(n), 304, 312-316, 318 Modernization xxiv, 3, 7, 8-9, 9(n), 14, 22, 38-39, 104, 109(n), 118, 120, 122, 125(n), 128, 134, 156, 167(n), 168, 171-172, 174, 198, 202-203, 211-215, 217, 289, 291, 293, 295, 303-304, 314-315, 317 Molyneux-Seel, Louis 226 Mouffe, Chantal 313 Muhtar 31(n), 35, 143–144, 158, 102, 238, 264, 267, 270, 275, 292 Municipality, see Belediye Muslim 11, 174–175, 177–178, 180-195, 199, 215-216, 232-233, 245, 294 Mühacir 129–130, 134, 178(n), 179(n), 216, 292

Nahiye 128, 152, 158, 199, 293 Nansen, Fridtjof 184–185 Nation 1-3, 7, 18, 19-22, 24-25, 30, 121, 123-125, 134, 188, 193, 204-208, 250, 279, 303, 305-307, 314, 318-23 And the production of space 11, 13-14, 125, 171, 298-299 Building 14, 188, 191, 195–198, 208-217, 294, 8, 8(n), 14-18, 20-21, 31, 38, 41, 119, 171, 173-175, 179, 195-200, 209-212, 294-295, 302 Destruction 14, 175 Nationalism 1-3, 6, 10-11, 16-19, 22-23, 25, 166, 172, 178, 180, 188, 190–191, 194–195, 198, 203, 205(n), 206(n), 207, 211, 244, 249, 252, 281, 194, 198, 302–304, 306, 312–3116 National Security Council (MGK) 23, 115, 145, 146(n), 308 Nation-state 11, 13–15, 20, 30, 96, 98, 124, 156, 164, 173, 178, 188, 191, 195(n), 250, 282, 289, 291, 296, 303, 313-314, 316, 318 Nato 43, 64, 70 Nazim, Nabizade 194 Negative Villages 44, 79, 125–126, 282Negri, Antonio 313 New Life Hamlet 75, 75(n) Newton, Isaac 10 Ok, Mustafa 153, 156, 158, 171 Ordu 56(n), 100, 100(n), 132, 160, 161, 165, 165(n), 167 Ovacık xxvii, 62, 84 Oyan, Oğuz 96–97 Ottoman xxiii, 1, 11, 15, 22, 24, 39, 45, 64, 103, 127-129, 146, 147-152, 158, 168, 174, 177-182, 185-190, 194, 199, 208, 216, 230, 232-235, 240-241, 244-246, 248, 251, 270, 293-294, 306, 311, 314 Öcalan, Abdullah 25, 51, 54, 55, 55(n), 57, 59 Imprisonment 54(n)Kenya, abduction from xxi, 25, 99 Renouncing Armed Struggle xxi–xxii Syria, escape to 59 Özal, Turgut 32, 44–48, 51, 65, 258, 272Özalp 100, 103–104, 106–107, 111, 122, 134, 176

Özel (Haraket) Tim 70, 70(n)

Pallis, Alexandros 181–182, 216 Pamuk, Orhan 298, 314(n) Pamukoğlu, Osman 54(n), 64, 67, 78 Parsons, Talcott 304, 314 Peker, Recep 203-207 PFLP (George Habash) 60 PFLP-GC (Ahmet Jibril) 60 Pir, Kemal 56(n), 57(n) Pirinccizade, Arif 243-244, 247-251 Pirinccizade, Fevzi 248–249, 251 PPKK 58 PKK xxi, 25, 40, 43-91, 95, 112, 119, 178, 195, 219, 221(n), 223, 227,228, 230(n), 253, 260, 264, 272, 273. 275-277, 279, 282, 283, 285-287, 296, 303-305, 309, 310, 319 Administering small rural settlements 145, 227, 260 And central-villages 164 And democratic republic 54(n)And evacuations of villages 38(n) And KDP 60 And liberation of Kurdistan 43 And Palestinian organizations 60 And Turkish Left 60(n) And Turkish nation-building 172 And village-towns 166 Backgrounds of 51-57 Formal foundation 54–55 Guerilla-warfare 50, 51, 52(n)Insurgent strategy 57-63 Members first Central Committee 55(n)Number of guerilla-fighters 51 Political goal 54 Population Cleansing of 1, 3, 7, 29, 185, 202, 249, 259(n), 270, 295, 313, 315 Deportation of xxiii, 1, 3, 15, 27, 71, 174, 178(n), 183, 229-230, 230(n), 238, 249, 306 Exchange of Populations between Turkey and Greece 2, 28, 179, 181, 183–187, 185(n), 216, 270, 295 - 296Movements 180–187 Production of 3, 11, 195, 205–206, 208-211, 216, 291, 294-296, 300, 302, 315 PSK 52, 52(n), 58, 59, 63(n) Regions (in Turkey) 138–140, 165, 301(n) Rehabilitation doctrine 96–97

Riza, Ahmet 184(n) Rizgarî 58, 59(n) RP 93 Rural settlements xxiii, xxiv, 34-35, 55, 75, 120, 122, 125-126, 129-130, 269, 283, 291, 294-295 Definition Ciftlik 127 Definition Divan 128 Definition Hamlet 126–127 Definition Kom 127 - 128Definition Mahalle 128 Definition Mezra 127 Definition Nahiye 128 Definition Oba 127 Definition Village 125–126 Rural-urban divide 173 Rurban 11, 41 Rüştü, Tevfik 23 Saint-Simon 203, 207-208 Schumpeter, Joseph Serhat 56(n), 62 Settlement Act (İskan Kanunu) 5, 14, 105, 115, 116, 174-178, 177(n), 195, 198, 215, 301(n) Settlements (rural) Number of 35-36 Number of evacuated and burned 79-80, 82 Number of returned people and households See village return Settlements (urban) Destruction 115-116, 283, 287 Sheikh Said 25, 306, 310(n), 316(n), 318 Silvan 24, 271, 176, 242(n), 259 Siirt 47, 80, 111, 113, 138, 286 Smith, Anthony 17 Sociology (rural) xxix, 10, 27, 195-197, 200, 207, 212 Space Abstract and social space 10–15 And nationalism 11, 31–32 Modern Space 11, 120–125, 211-215, 298-304 The production of 10–11, 44, 91, 95, 98, 104, 110, 118, 173-174, 199-200, 211-2158 Special Commission for the Change of Names 31 Special Counter-Insurgency Units 46, 50, 67, 70 State, definition of the 15–17

85-89, 112, 116, 138, 141-142, 146, 146(n), 151, 289, 303, 311 Strategic hamlets (new life hamlets) 75, 75(n) Sub-region 97, 110-111, 113-114, 114(n), 158, 284, 290-292 Sykes, Mark 226, 246-247, 250 Syrian-Christian(s) 229, 234, 238(n), 240 - 241Sirnak 80, 111, 113, 141, 286 Svria 13, 24, 30, 46, 59, 51, 52(n), 59, 61, 64, 148, 170, 176-177, 238 Tarsan 121, 284 59-60 Tekosin 80, 220, 223 TESEV THKO 52(n)THKP 52(n)TIHV 220 TİKKO 100 Timar 148(n), 150–151, 248 TİP 59 Toplu Çiftlik 83 Toplu Kondu 83 Tönnies, Ferdinand 11, 213 TSBD (Turkish Social Sciences Association) 96 Tunceli xxvii, 14, 80, 84, 89, 97, 110(n), 111, 113, 138, 141, 161, 177, 259(n), 306 Türk Ocakları 205 Türkes, Alparslan 171 129, 145 Tütengil, Cavit Orhan Tütenk, Akif 235(n), 243 United Nations (UN) 80, 107-108, 185, 220, 284 Conference on human settlements (Habitat) xxxv-xxvi UNDP 80 UN Guiding Principles on Internal Displacement 7, 95, 107–108, 290 UNHCR 5, 106, 107 United Resistance Front Against Fascism 60 Urfa 10, 24, 47, 99, 111, 176, 245-247, 259(n), 299 Ülkü 196–198, 203–208 Vali, definition of 141 Van 24, 62, 80, 84, 113, 138, 286, 299 Vietnam 52(n), 67, 72–75, 288, 311 Village Act, see Köy Kanunu

Village Guards xxi, 34, 38(n), 44, 55-56, 64-66, 68, 73, 79, 87, 91, 114, 114(n), 219, 220, 220(n), 224-225,224(n), 227, 229, 243 253-258, 260-270, 276-279, 285, 290, 295-297 Village Institutes 166, 166(n), 167(n), $19\overline{4}(n)$, 196, 208(n) Village Return xxii, xxiii, xxvii, 25, 33-42, 94, 99, 100(n), 110(n), 107, 111, 114–117, 119, 224, 172, 221-224, 226-229, 231, 237, 284, 287, 290, 297, 298, 308 And case study Beruk 252-257, 277 - 280And case study İslamköv 257 - 269, 277-280 And case study Matrani 269–273, 277-280 And case study Mira 273–277, 277 - 280Prevention and obstacles xxii, 42, 46, 220 Statistics 34, 223-226, 284/285, 288Village Return Southeast Anatolia Restoration Project xxvii, 94 Village-Town 41, 95, 96, 98-108, 166-171, 284 And army 289–291, 293, 302 And Bülent Ecevit 106 And World Bank 98–103, 105, 106, 108, 166-168, 172, 289, 290, 299 In Çavdar-Mesudiye (Black Sea region) 100-103 In Dorutay-Özalp (Kurdistan region) 103-104 Viranşehir 28, 244-247, 270 Wallerstein, Immanuel - 16 Weber, Eugene 3 Weber, Max 15 Welfare Party 93 World Bank 5 Yaban 191–194 Yalova 161 Yıldız, Hüseyin 93 Yılmaz, Mesut 94, 116 Ziya, Abdullah 125–126, 198–199, 199(n), 282Zilan 26, 31(n), 225